

The Sizewell C Project

1.3(L) Navigation Document

Revision: 13

Applicable Regulation: Regulation 5(2)(q)

PINS Reference Number: EN010012

July 2021

Planning Act 2008 Infrastructure Planning (Applications: Prescribed Forms and Procedure) Regulations 2009





NOT PROTECTIVELY MARKED

CONTENTS

1	Navigation Document	1
1.1	Introduction	1
1.2	Document Categories	1
TABL	LES CONTRACTOR OF THE PROPERTY	
Table	1.1: Book 1 Application Form	2
Table	1.2: Book 2 Plans	3
Table	e 1.3: Book 3 Draft Development Consent Order	3
Table	e 1.4: Book 4 Compulsory Acquisition Information	4
Table	1.5: Book 5 Reports	4
Table	1.6: Book 6 Environmental Statement	5
Table	1.7: Book 7 Additional Information	6
Table	e 1.8: Book 8 Other Documents	6
PLAT	TES TES	
Plate	1.1: Books forming the Sizewell C Project application for development consent	2

APPENDICES

Appendix A: Master Documents List - Submissions made to the Planning Inspectorate



1 Navigation Document

1.1 Introduction

- 1.1.1 This Navigation Document summarises the structure of SZC Co.'s application for development consent for the Sizewell C Project. The application was submitted on 27 May 2020 to the Planning Inspectorate (on behalf of the Secretary of State for Business, Energy and Industrial Strategy) under the Planning Act 2008 for powers to construct, operate and maintain a nuclear power station in Suffolk, Sizewell C, and associated development in the vicinity necessary to facilitate the construction or operation of the power station or to mitigate its impacts ("the Application"). The Application was accepted for examination by the Planning Inspectorate on 24 June 2020.
- 1.1.2 Since submission, a number of the original Application documents have been proposed to be revised and new documents produced. This Navigation Document charts the submission of these documents and serves as a guide to understanding the structure of the Application and the principal contents within each 'Book' of documents.
- 1.1.3 This is a live document and will be updated throughout the examination period and submitted, when updated, for each deadline.

1.2 Document Categories

- 1.2.1 Due to the size and scale of the Application, the Application documents have been grouped to correspond with the Planning Inspectorate's suggested categories for application documents which have been grouped into Books. There are eight different books as shown in **Plate 1.1**.
- 1.2.2 Each Book has been colour-coded as shown in **Plate 1.1** and the corresponding colour is displayed in **Appendix A** to convey which Book it sits within. The content of each Book is described in **Tables 1.1** to **1.9**. The tables list out the main documents which sit in each book. They do not list out addenda or appendices. The full list of application documents including additional submission documents can be found in **Appendix A**. For ease of reference, the table headings correspond to those shown in **Plate 1.1**. **Plate 1.1** is intended to convey corresponding colours and the relative scales of documentation and is not an accurate description of the actual folder design.
- 1.2.3 The master document list can be found at **Appendix A** and provides a full list of all the documents submitted to date, indicating the latest proposed revision and when each new document was submitted.



Plate 1.1: Books forming the Sizewell C Project application for development consent



Table 1.1: Book 1 Application Form

Book 1: Application Form

This Book contains the Cover Letter (Doc Ref. 1.1), the Application Form (Doc Ref. 1.2) and this **Navigation Document** (Doc Ref. 1.3(JK)).

There are four appendices to the Cover Letter: a List of the Application Documents (Doc Ref. 1.1a), the Section 55 Application Checklist (Doc Ref. 1.1b), copies of the Section 48 Newspaper Notices (Doc Ref. 1.1c) and a Glossary (Doc Ref.1.1d(A)) which sets out the terms used in the Application.



NOT PROTECTIVELY MARKED

Table 1.2: Book 2 Plans

Book 2: Plans

This Book contains the various plans provided in support of the Application.

The Land Plans (Doc Ref. 2.1(A)), Crown Land Plans (Doc Ref. 2.2(B)), Work Plans (Doc Ref. 2.3(C) and Access/Rights of Way Plans (Doc Ref. 2.4(C)) would form part of the Development Consent Order itself. The plans identify the following:

- Land Plans: the Order Limits which define the area within which the authorised development may be constructed, operated and maintained and the individual plots SZC Co. intends to exercise its compulsory acquisition powers over.
- Crown Land Plans: the land owned by the Crown included in the Application.
- Work Plans: the location of the work for which development consent is sought as well as any limits of deviation.
- Access/Rights of Way Plans: the location of the existing public and private rights of way that would be stopped up or diverted and any new rights of way to be provided either during construction or operation.

The other plans (Doc Ref. 2.5(A) - 2.12) consist of a set of plans and drawings (including parameter plans where appropriate) for the main development site and the off-site associated development sites.

Further detail on the design of the Sizewell C Project can be found in the **Main Development Site Design and Access Statement** (Doc Ref. 8.1) and **Associated Development Design Principles** (Doc Ref. 8.3(A)) contained in **Book 8**.

Table 1.3: Book 3 Draft Development Consent Order

Book 3: Draft Development Consent Order

This Book contains the **Draft Development Consent Order** (Doc Ref. 3.1(C)), the **Explanatory Memorandum** (Doc Ref. 3.2(B)), the **DCO Validation Report** (Doc Ref. 3.3(B)), and the **Draft Development Consent Order Signposting Document** (Doc Ref 3.4(B)).

The **Draft Development Consent Order** includes the legal powers and rights being applied for in order to construct, operate and maintain the Sizewell C Project. Schedule 1 includes the individual work packages which comprise the construction of the Sizewell C Project and Schedule 2 sets out the requirements that would apply in the construction, operation and maintenance of the Sizewell C Project.

The **Explanatory Memorandum** explains the purpose and effect of each provision of the **Draft Development Consent Order**. The **DCO Validation Report** has been



NOT PROTECTIVELY MARKED

Book 3: Draft Development Consent Order

prepared and validated in the Government Statutory Instrument template. The **Draft Development Consent Order Signposting Document** provides information on the relationships between the Works listed within the Draft Development Consent Order, controls regulating parameters for these Works and where these Works are described and assessed within Book 6, Environmental Statement.

Table 1.4: Book 4 Compulsory Acquisition Information

Book 4: Compulsory Acquisition Information

This Book contains compulsory acquisition information comprising the **Statement of** Reasons (Doc Ref. 4.1), Funding Statement (Doc Ref. 4.2), Book of Reference (Doc Ref. 4.3(B)), Land Changes Plans (Doc Ref. 4.4) and Land Plans showing Proposed Land Changes (Doc Ref. 4.5). Compulsory acquisition information is required because powers of compulsory acquisition are being sought.

The **Statement of Reasons** explains why the powers of compulsory acquisition sought in the Draft Development Consent Order are necessary in order to implement the Sizewell C Project, and why there is a compelling case in the public interest to grant those powers.

The Funding Statement explains how the proposed Sizewell C Project and compulsory acquisition is planned to be funded. The Book of Reference sets out those interests over which powers of compulsory acquisition are sought.

The Schedule of Changes to the Book of Reference (Doc Ref. 4.6(A)) lists any changes to land interests or where plots have been added, removed or changed in the **Book of Reference** since submission of the Application.

Table 1.5: Book 5 Reports

Book 5: Reports

This Book contains various reports and statements that are provided in support of the Application.

The **Consultation Report** (Doc Ref. 5.1) presents the consultation activities which SZC Co. has carried out in relation to its proposals for the Sizewell C Project, the responses received to those consultation activities and how the Sizewell C Project has evolved having regard to those responses.



NOT PROTECTIVELY MARKED

Book 5: Reports

The **Flood Risk Assessments** (Doc Ref. 5.2(A) to 5.9) for the main development site and off-site associated developments assess all of the potential sources of flood risk and present associated mitigation measures for the Sizewell C Project.

The **Shadow Habitats Regulations Assessment Report** (Doc Ref. 5.10) contains the information necessary for the relevant authority to carry out the appropriate assessment required under the applicable habitats legislation.

The **Schedule of Other Consents, Licences and Agreements** (Doc Ref. 5.11) lists the other consents, licences and agreements which do not form part of the development consent application and which SZC Co. will apply for separately.

The **Statement of Statutory Nuisances** (Doc Ref. 5.12) explains whether the Sizewell C Project would cause any statutory nuisances.

The **Community Impact Report** (Doc Ref. 5.13) describes the assessed impacts on the communities surrounding the Sizewell C Project.

The **Equality Statement** (Doc Ref. 5.14) assesses the impact of the new and revised policies, practices and services against the requirements of the public sector equality duty.

Table 1.6: Book 6 Environmental Statement

Book 6: Environmental Statement

This Book contains the **Environmental Statement** which sets out the assessment of the likely significant effects of the Sizewell C Project on the environment. The **Environmental Statement** comprises:

- A Non-Technical Summary (Doc Ref. 6.1).
- Volume 1 Introduction (Doc Ref. 6.2).
- **Volume 2** contains the assessment of the main development site (Doc Ref. 6.3).
- **Volumes 3** to **9** contain the assessment of the off-site associated developments (Doc Ref. 6.4 to 6.10).
- **Volume 10** contains the assessment on project-wide, cumulative and transboundary effects (Doc Ref. 6.11).

Each volume is divided into chapters, with each covering a different topic of the assessment contained within that volume. The figures showing relevant nature



NOT PROTECTIVELY MARKED

Book 6: Environmental Statement

conservation and historic environment features, and accompanying assessments, can be found within the relevant topic chapters of the **Environmental Statement**.

Reports referenced in the **Environmental Statement** are provided at Doc Ref. 6.12. Additional ecology baseline survey reports are provided at Doc Ref. 6.13. An **Environmental Statement Addendum** is provided at Doc Ref. 6.14.

An illustrative view of the proposed change to the SSSI Crossing from a Western viewpoint is provided at Doc Ref. 6.15.

An Environmental Statement Signposting Document (Doc Ref. PDB-2(A)) explains how the Environmental Statement has been supplemented and changed since it was submitted in May 2020.

Table 1.7: Book 7 Additional Information

Book 7: Additional Information

This Book contains the Grid Connection Statement (Doc Ref. 7.1) and the Regulation 6 Additional Information (Doc Ref 7.2).

The **Grid Connection Statement** explains who would be responsible for designing and building the connection of the Sizewell C power station to the national electricity network. The **Regulation 6 Additional Information** identifies where the information specified in Regulation 6 of the Infrastructure Planning (Applications: Prescribed Forms and Procedure) Regulations 2009 relating to railway and highway development, harbour facilities and hazardous waste facilities can be found within the Application material. Even though the Regulation itself does not strictly apply, SZC Co. recognises that it may be helpful to the Planning Inspectorate to identify where this information can be found.

Table 1.8: Book 8 Other Documents

Book 8: Other Documents

This Book contains additional documents which SZC Co. is submitting in support of the Application.

The Sizewell C Project design is contained in the Main Development Site Design and Access Statement (Doc Ref. 8.1), the Outline Landscape and Ecology Management Plan (Doc Ref. 8.2(A)) and the Associated Development Design **Principles** (Doc Ref. 8.3(A)). These documents set out the design vision, principles and concepts for the Sizewell C Project as a whole and its various components.



NOT PROTECTIVELY MARKED

Book 8: Other Documents

The **Planning Statement** (Doc Ref. 8.4) explains the rationale for the Sizewell C Project and sets this in the context of the national, regional and local planning policy to enable the decision maker to form a judgement on the overall planning balance, including a consideration of the benefits of the Sizewell C Project verses its expected impacts.

The **Transport Assessment (Consolidated)** (Doc Ref. 8.5(B)) describes the process SZC Co. has followed to identify impacts on transport of the Sizewell C Project and identifies the proposed measures for managing the anticipated impacts.

The following plans provide information regarding workers and traffic:

- Traffic Incident Management Plan (Doc Ref. 8.6(A)).
- Construction Traffic Management Plan (Doc Ref. 8.7(A)).
- Construction Worker Travel Plan (Doc Ref. 8.8(A)).

The **Economic Statement** (Doc Ref. 8.9) sets out the proposed strategy for delivering the economic benefits to the local area. The appendices include the **Employment**, **Skills**, **Education and Training Strategy** (Doc Ref. 8.9A) and the **Supply Chain Engagement Strategy** (Doc Ref. 8.9B).

The **Accommodation Strategy** (Doc Ref. 8.10) sets out the proposed approach to securing accommodation in the local area for non-home-based construction workers. It sets out the demand for accommodation from non-home-based workers, the accommodation proposed as part of the associated development, the potential for worker use of existing local accommodation and measures to avoid or reduce significant effects on households and the operation of the housing markets.

The **Code of Construction Practice** (Doc Ref. 8.11(B)) details the strategies, measures and standards of work that SZC Co. and its contractors would adhere to when carrying out the construction of the Sizewell C Project. Part A relates to the whole Sizewell C Project, Part B relates to the main development site and Part C relates to the off-site associated development.

The **Mitigation Route Map** (Doc Ref. 8.12(B)) identifies the mitigation measures which are proposed and where they would be secured.

The **Sustainability Statement** (Doc Ref. 8.13) presents the overall sustainability strategy for the Sizewell C Project.



Book 8: Other Documents

The Water Framework Directive Compliance Assessment Report (Doc Ref 8.14) explains how the Sizewell C Project adheres to the European Water Framework Directive.

The Combined Heat and Power Feasibility Study (Doc Ref. 8.15) determines whether combined heat and power would be technically feasible at the main development site and/or offer economic benefit to SZC Co.

The Community Safety Management Plan (Doc Ref. 8.16) presents SZC Co.'s strategy to promote community safety and cohesion throughout the Sizewell C Project.

The **Draft Deed of Obligation** (Doc Ref. 8.17(D)) is a working draft document and sets out the draft development consent obligations. The **Draft Deed of Obligation** Explanatory Memorandum (Doc Ref. 8.20(C)) explains the purpose and legal underpinning of the provisions of the **Draft Deed of Obligation**.

The **Freight Management Strategy** (Doc Ref. 8.18) sets out SZC Co.'s strategy for the management of freight.

Part 1: Proposed Changes to the DCO Application – January 2021 (Doc Ref. 8.19) relates to the proposed changes that were accepted for examination on 21 April 2021.

Table 1.9: Examination documents

Book 9: Examination Documents

This Book contains the documents submitted by SZC Co. as part of the Examination process.



NOT PROTECTIVELY MARKED

APPENDIX A: MASTER DOCUMENTS LIST – SUBMISSIONS MADE TO THE PLANNING INSPECTORATE



		Master F	Oocument List - Submissions	Made to	the Planning In	spectorate		
Document No.	PINS Ref.	Document Title		Versio n	Status	Submission Date	Changes to Plans (where applicable)	
Book 1: Ap _l	APP-			1	Latest	27 May 2020		
1.1	001 APP-	Cover Letter		1	Latest	27 May 2020		
1.1a	002 APP-	List of Application Docume	nts	1	Latest	27 May 2020		
1.1b	003 APP-	Section 55 Application Checklist			Latest	27 May 2020		
1.1c	004 APP-	Newspaper Notices			Superseded	_		
1.1d	005	Glossary			·	27 May 2020		
1.1d(A)	<u>AS-</u> 106	Glossary			Latest	12 January 20	21	
1.2	<u>APP-</u> 006	Application Form		1	Latest	27 May 2020		
1.3	<u>APP-</u> 007	Navigation Document		1	Superseded	27 May 2020		
1.3(A)	AS- 008	Navigation Document		2	Superseded	16 November	2020	
1.3(B)	AS- 032	Navigation Document		3	Superseded	08 December		
	AS-	Navigation Document		4				
1.3(C)	054 AS-	Navigation Document		5	Superseded	8 January 202		
1.3(D)	107 AS-	Navigation Document		6	Superseded	12 January 2021		
1.3(E)	283 PDA-	Navigation Document		7	Superseded	04 February 2021		
1.3(F)	002 PDB-	Navigation Document		8	Superseded	10 March 2021		
1.3(G)	002	Navigation Document		9	Superseded	7 April 2021		
1.3(H)	1-002				Superseded	12 May 2021		
1.3(I)	<u>REP</u> 2-002	Navigation Document		10	Superseded	2 June 2021		
1.3(J)	<u>REP</u> 3-003	Navigation Document		11	Superseded	24 June 2021		
1.3(K)	<u>REP</u> 4-002	Navigation Document		12	Superseded	1 July 2021		
<mark>1.3(L)</mark> Book 2: Plar	<u>-</u>	Navigation Document		<u>132</u>	Latest	23 July 2021		
2.1 Land P								
				1	Superseded	27 May 2020		
	APP-							
2.1	008	Land Plans		1	Superseded	12 January		
					Superseded	2021		
- 444	<u>AS-</u>							
2.1(A)	<u>108</u>	Land Plans SZC/LP/KEY_PLAN_OV	Land Plans Key Plan	<u>3</u>	Latest	23 July 2021	Reflect updates to Order Limits	
		ERVIEW	Overview					
2.1(A <u>B</u>) <u>Ch</u>								
2.1(B)		SZC/LP/KEY_PLAN_1	Land Plans Key Plan 1	<u>3</u>	Latest	23 July 2021	Reflect updates to Order Limits	
<u>Ch2.1(BA)</u>								
2.1(B) Ch2.1(AB)		SZC/LP/KEY_PLAN_2	Land Plans Key Plan 2	2	Latest	12 January 2021	Reflect updates to Order Limits	
2.1(B) Ch2.1(BA)		SZC/LP/KEY_PLAN_3	Land Plans Key Plan 3	1	Latest	12 January 2021	Reflect updates to Order Limits	
2.1(B) Ch2.1(A)		SZC/LP/01	Main Development Site And Rail Land Plans Sheet 1 of 28	2	Latest	12 January 2021	Update sheet number to out of 2	

Building better energy together



NOT PROTECTIVELY MARKED

Document BING			ter Document List - Submissions				Changes to Plans (where
Document No.	PINS Ref.	Document Title		Versio n	Status	Submission Date	applicable)
2.1(B)		SZC/LP/02	Main Development Site And	2	Latest	12 January	Reduction / increase to Order
<u>Ch</u> 2.1(A)			Rail Land Plans			2021	Limits
			Sheet 2 of 28				
2.1(B) Ch2.1(A)		SZC/LP/03	Main Development Site And Rail	2	Latest	12 January 2021	Increase to Order Limits
<u>CII2. I(A)</u>			Land Plans			2021	
0.4/5)		070# 8/04	Sheet 3 of 28			40.1	
2.1(B) Ch2.1(A)		SZC/LP/04	Main Development Site And Rail	2	Latest	12 January 2021	Update sheet number to out of 2
<u></u>			Land Plans				
2.1(B)		SZC/LP/05	Sheet 4 of 28 Main Development Site And	2	Latest	12 January	Reduction to Order Limits
<u>2.1(B)</u> <u>Ch2.1(A)</u>		320/LF/03	Rail	2	Latest	2021	Reduction to Order Limits
			Land Plans				
2.1(B)		SZC/LP/06	Sheet 5 of 28 Main Development Site And	2	Latest	12 January	Update sheet number to out of 2
<u>Ch</u> 2.1(A)		020/21 /00	Rail	_	Latost	2021	opunto oricot framisor to out of 2
			Land Plans Sheet 6 of 28				
2.1(B)		SZC/LP/07	Main Development Site And	2	Latest	12 January	Update sheet number to out of 2
<u>Ch2.1(A)</u>			Rail			2021	
			Land Plans Sheet 7 of 28				
2.1(B)		SZC/LP/08	Main Development Site And	2	Latest	12 January	Update sheet number to out of 2
<u>Ch</u> 2.1(A)			Rail Land Plans			2021	
			Sheet 8 of 28				
2.1(B)		SZC/LP/09	Main Development Site And	2	Latest	12 January	Update sheet number to out of 2
<u>Ch</u> 2.1(A)			Rail Land Plans			2021	
			Sheet 9 of 28				
2.1(B) Ch2.1(A)		SZC/LP/10	Main Development Site And Rail	2	Latest	12 January 2021	Reduction to Order Limits
<u>CII</u> 2. I(A)			Land Plans			2021	
0.4(D)		070/1 0/44	Sheet 10 of 28	0	Latest	40.1	
2.1(B) Ch2.1(A)		SZC/LP/11	Sports Facilities Land Plans	2	Latest	12 January 2021	Update sheet number to out of 2
			Sheet 11 of 28				
2.1(B) Ch2.1(A)		SZC/LP/12	Fen Meadow (Halesworth) Land Plans	2	Latest	12 January 2021	Increase to Order Limits
<u>OII</u> 2. 1(71)			Sheet 12 of 28			2021	
2.1(B)		SZC/LP/13	Fen Meadow (Benhall)	2	Latest	12 January	Increase to Order Limits
<u>Ch</u> 2.1(A)			Land Plans Sheet 13 of 28			2021	
2.1(B)		SZC/LP/14	Marsh Harrier Habitat	2	Latest	12 January	Increase to Order Limits
<u>Ch</u> 2.1(A)			Land Plans Sheet 14 of 28			2021	
2.1(B)		SZC/LP/15	Northern Park and Ride	2	Latest	12 January	Reduction to Order Limits
<u>Ch</u> 2.1(A)			Land Plans			2021	
2.1(B)		SZC/LP/16	Sheet 15 of 28 Southern Park and Ride	2	Latest	12 January	Reduction to Order Limits
<u>Ch2.1(A)</u>		526,2,7,76	Land Plans	_		2021	
2.1(B)		SZC/LP/17	Sheet 16 of 28 Two Village Bypass	2	Latest	12 January	Increase to Order Limits
<u>2.1(B)</u> <u>Ch2.1(A)</u>		320/LF/17	Land Plans	2	Latest	2021	increase to Order Limits
0.4/5		070# 5/40	Sheet 17 of 28			10.1	
2.1(B) Ch2.1(A)		SZC/LP/18	Two Village Bypass Land Plans	2	Latest	12 January 2021	Increase to Order Limits
			Sheet 18 of 28				
2.1(B) Ch2.1(A)		SZC/LP/19	Sizewell Link Road Land Plans	2	Latest	12 January 2021	Increase to Order Limits
<u> </u>			Sheet 19 of 28			2021	
2.1(B)		SZC/LP/20	Sizewell Link Road	2	Latest	12 January	Increase to Order Limits
<u>Ch</u> 2.1(A)			Land Plans Sheet 20 of 28			2021	
<u>2.1(B)</u>		SZC/LP/21	Sizewell Link Road	2	Latest		Reduction / increase to Order
<u>Ch</u> 2.1(A)			Land Plans			2021	Limits
2.1(B)		SZC/LP/22	Sheet 21 of 28 Sizewell Link Road	2	Latest	12 January	Reduction / increase to Order
<u>Ch2.1(A)</u>			Land Plans			2021	Limits

Building better energy together ______edfenergy.com



NOT PROTECTIVELY MARKED

Doomood	DING			Vanal		Culturiani	Changes to Plans (where
Document No.	PINS Ref.	Document Title		Versio n	Status	Submission Date	applicable)
2.1(B) Ch2.1(A)		SZC/LP/23	Freight Management Facility Land Plans Sheet 23 of 28	2	Latest	12 January 2021	Update sheet number to out of 28
2.1(B) Ch2.1(A)		SZC/LP/24	Yoxford Roundabout Land Plans Sheet 24 of 28	2	Latest	12 January 2021	Reduction to Order Limits
2.1(B) Ch2.1(A)		SZC/LP/25	A12/B1119 Junction at Saxmundham Land Plans Sheet 25 of 28	2	Latest	12 January 2021	Reduction to Order Limits
2.1(B) Ch2.1(A)		SZC/LP/26	A1094/B1069 South of Knodishall Land Plans Sheet 26 of 28	2	Latest	12 January 2021	Reduction to Order Limits
2.1(B) Ch2.1(A)		SZC/LP/27	A12/A144 South of Bramfield Land Plans Sheet 27 of 28	2	Latest	12 January 2021	Update sheet number to out of 28
2.1(B) Ch2.1(A)		SZC/LP/28	Fen Meadow (Pakenham) Land Plans Sheet 28 of 28	1	Latest	12 January 2021	New Scheme
2.2 Crown	Land P	lans					
2.2	<u>APP-</u> 009	Crown Land Plans		1	Superseded	27 May 2020	
2.2(A)	<u>AS-</u> 109	Crown Land Plans		1	Superseded	27 May 2020	
2.2(B)	REP 2-003	SZC/CP/KEY_PLAN	Crown Land Plans – Key Plan	3	Latest	2 June 2021	Reflect updates to Order Limits
2.2(B)	<u>REP</u> 2-003	SZC/CP/01	Crown Land Plans – Sheet 1 of 5	3	Latest	2 June 2021	Sheet number amendment
2.2(B)	REP 2-003 REP	SZC/CP/02	Crown Land Plans – Sheet 2 of 5	3	Latest Latest	2 June 2021	Sheet number amendment Sheet number amendment
2.2(B)	2-003 REP	SZC/CP/03	Crown Land Plans – Sheet 3 of 5	3	Latest	2 June 2021	Sheet number amendment
2.2(B)	2-003 REP	SZC/CP/04	Crown Land Plans – Sheet 4 of 5 Crown Land Plans – Sheet	3	Latest	2 June 2021	Sheet number amendment
2.2(B)	<u>2-003</u>	SZC/CP/05	5 of 5	3		2 June 2021	
2.3 Works I		Part 1			0	07.140000	
2.3	APP- 010 AS-	Works Plans – Part 1 of 3		1	Superseded Superseded	27 May 2020 12 January	
2.3(A)	110 AS-	Works Plans – Part 1 of 3		2	Superseded	2021 4 February	
2.3(B)	284 REP	Works Plans – Part 1 of 3		3	Superseded	2021 2 June 2021	
2.3(C)	2-004	Works Plans – Part 1 of 3		<u>4</u>	1 -44	40 1	Definition datas to Onderd Society
2.3(C D) <u>Ch</u>		SZC-SZ0204-XX-000- DRW-100479	Works Plans Overview	<u>3</u>	Latest	12 January 2021	Reflect updates to Order Limits
2.3(<u>GD</u>) <u>Ch</u>		SZC-SZ0204-XX-000- DRW-100480 SZC-SZ0204-XX-000-	Works Plans Key Plan 1	<u>3</u>	Latest Latest	12 January 2021 12 January	Reflect updates to Order Limits Reflect updates to Order Limits
2.3(C <u>D</u>) <u>Ch</u>		DRW-100481	Works Plans Key Plan 2	2		2021	
2.3(<u>DC) Ch</u> 2.3 Works I	Plane P	SZC-SZ0204-XX-000- DRW-100514	Works Plans Key Plan 3	1	Latest	27 May 2020	Reflect updates to Order Limits
LIO VVOIRS I	i iaiis P	art Z		1	Superseded	27 May 2020	
2.3	<u>APP-</u> 011	Works Plans - Part 2 of 3					
2 2/4)	<u>AS-</u>	Works Diana Dark 2 - f 2		2	Superseded	12 January 2021	
2.3(A)	<u>111</u>	Works Plans - Part 2 of 3		3	Superseded	4 February 2021	

Building better energy together



NOT PROTECTIVELY MARKED

		Master D	Oocument List - Submissions	Made to	the Planning In	spectorate	
Document No.	PINS Ref.	Document Title		Versio n	Status	Submission Date	Changes to Plans (where applicable)
2.3(C)	REP 2-005	SZ/WP/01	Main Development Site & Rail Works Plans - Key Plan 3	3	Latest	2 June 2021	Updated to include corrections to Work Areas 1B and 4B so they align with design plans for approval
2.0(0)	REP 2-005	32/W1701	Main Development Site & Rail Works Plans - Key Plan	3	Latest	12 January 2021	No change
2.3(C)	REP 2-005	SZ/WP/02	Main Development Site & Rail Works Plans - Sheet 1	2	Latest		Updated to include corrections to Work Areas 1B and 4B so they align with design plans for
2.3(C)	REP 2-005	SZ/WP/03	of 28 Main Development Site & Rail Works Plans - Sheet 2	4	Latest	2 June 2021	approval Updated to include corrections to Work Areas 1B and 4B so they align with design plans for
2.3(C)	REP 2-005	SZ/WP/04	of 28 Main Development Site & Rail Works Plans - Sheet 3	4	Latest	2 June 2021 4 February 2021	approval No change
2.3(C)	REP 2-005	SZ/WP/05	of 28 Main Development Site & Rail Works Plans - Sheet 4	3	Latest	4 February 2021	No change
2.3(C)	REP 2-005	SZ/WP/06	of 28 Main Development Site & Rail Works Plans - Sheet 5	3	Latest	12 January 2021	No change
2.3(C)	REP 2-005	SZ/WP/07	of 28 Main Development Site & Rail Works Plans - Sheet 6	2	Latest	12 January 2021	No change
2.3(C)	REP 2-005	SZ/WP/08	of 28 Main Development Site & Rail Works Plans - Sheet 7	2	Latest	4 February 2021	No change
2.3(C)	REP 2-005	SZ/WP/09	of 28 Main Development Site &	3	Latest	2 June 2021	Updated to include corrections to Work Areas 1B and 4B so they
2.3(C)	REP 2-005	SZ/WP/10	Rail Works Plans - Sheet 8 of 28 Main Development Site &	4	Latest	12 January 2021	align with design plans for approval No change
2.3(C)	REP	SZ/WP/12	Rail Works Plans - Sheet 9 of 28 Main Development Site &	2	Latest	12 January	No change
2.3(C)	2-005 REP	SZ/WP/13	Rail Works Plans - Sheet 10 of 28 Sports Facilities Works	2	Latest	2021 12 January	No change
2.3(C)	2-005 REP 2-005	SZ/WP/14	Plans - Sheet 11 of 28 Fen Meadow - Halesworth Works Plans - Sheet 12 of	2	Latest	2021 12 January 2021	No change
2.3(C)	REP 2-005	SZ/WP/15	28 Fen Meadow - Benhall Works Plans - Sheet 13 of	2	Latest	12 January 2021	No change
2.3(C)	REP 2-005	SZ/WP/16	28 Marsh Harrier Habitat Works Plans - Sheet 14 of	2	Latest	12 January 2021	No change
2.3(C) 2.3 Works	Plans P	SZ/WP/17 Part 3	28	2	Superseded	27 May 2020	
2.3	<u>APP-</u> 012	Works Plans - Part 3 of 3			Superseded	·	
2.3(A)	<u>AS-</u> 112	Works Plans - Part 3 of 3		2	·	12 January 2021	
2.3(B)	<u>AS-</u> 286	Works Plans - Part 3 of 3		3	Superseded	4 February 2021	
2.3(C)	REP 2-006	Works Plans - Part 3 of 3		4	Superseded	2 June 2021	

Building better energy together





		Master F	Oocument List - Submissions	Made to	the Planning In	snectorate	
Document No.	PINS Ref.	Document Title	ocument List - Outilissions	Versio n	Status	Submission Date	Changes to Plans (where applicable)
2.3(D) Ch		SZC-SZ0204-XX-000- DRW-100250	Northern Park and Ride Works Plans - Sheet 15 of 28	3	Latest	4 February 2021	No change
2.3(D) Ch2.3(C)		SZC-SZ0204-XX-000- DRW-100251	Southern Park And Ride Works Plans - Sheet 16 of 28	3	Latest	4 February 2021	No change
2.3(D) Ch2.3(C)		SZC-SZ0204-XX-000- DRW-100252	Two Village Bypass Works Plans - Sheet 17 of 28	3	Latest	4 February 2021	No change
2.3(D) Ch2.3(C)		SZC-SZ0204-XX-000- DRW-100462	Two Village Bypass Works Plans - Sheet 18 of 28	3	Latest	4 February 2021	No change
2.3(D) Ch2.3(C)		SZC-SZ0204-XX-000- DRW-100253	Sizewell Link Road Works Plans - Sheet 19 of 28	3	Latest	4 February 2021	No change
2.3(D) Ch2.3(C)		SZC-SZ0204-XX-000- DRW-100254	Sizewell Link Road Works Plans - Sheet 20 of 28	3	Latest	4 February 2021	No change
2.3(D) Ch2.3(C)		SZC-SZ0204-XX-000- DRW-100255	Sizewell Link Road Works Plans - Sheet 21 of 28	3	Latest	4 February 2021	No change
2.3(D) Ch2.3(C)		SZC-SZ0204-XX-000- DRW-100484	Sizewell Link Road Works Plans - Sheet 22 of 28	3	Latest	4 February 2021	No change
2.3(D) Ch2.3(C)		SZC-SZ0204-XX-000- DRW-100261	Fright Management Facility Works Plan Sheet 23 of 28	3	Latest	4 February 2021	No change
2.3(D) Ch2.3(C)		SZC-SZ0204-XX-000- DRW-100256	Yoxford roundabout Works Plan- Sheet 24 of 28	3	Latest	4 February 2021	No change
2.3(D) Ch2.3(C)		SZC-SZ0204-XX-000- DRW-100260	A12 / B1119 Junction at Saxmundham Works Plans - Sheet 25 of 28	2	Latest	12 January 2021	No change
2.3(D) Ch2.3(C)		SZC-SZ0204-XX-000- DRW-100258	A1094 / B1069 Junction South Of Knodishall Works Plans - Sheet 26 of 28	2	Latest	12 January 2021	No change
2.3(D) Ch2.3(C)		SZC-SZ0204-XX-000- DRW-100259	A12 / A144 Junction South Of Bramfield Works Plans - Sheet 27 of 28	3	Latest	4 February 2021	No change
2.3(D) Ch2.3(C)		SZ/WP/18	Fen Meadow - Pakenham Works Plans - Sheet 28 of 28	3	Latest	4 February 2021	Removed new or altered points of access
2.4 Rights	of Way	and Access Plans					
2.4	<u>APP-</u> 013	Access and Rights of Way	Plans	1	Superseded	27 May 2020	
2.4(A)	AS- 013 AS-	Access and Rights of Way	Plans	2	Superseded	16 November 2020	
2.4(B)	<u>AS-</u> <u>113</u>	Access and Rights of Way	Plans	3	Superseded	12 January 2021	
2.4(C)	REP 2-007	Access and Rights of Way	Plans	3	Superseded	2 June 2021	
2.4(C)	<u>REP</u> 2-007	Access and Rights of Way	Plans	<u>4</u>	Superseded	2 June 2021	
2.4(D)		Access and Rights of Way	Plans	5	Latest	23 July 2021	
2.4(<u>DEC</u>) <u>Ch</u>		SZC-SZ0204-XX-000- DRW-100471	Rights of Way Plans Overview	2 3	Latest	23 July 2021	Reflect updates to Order Limits
2.4(E) Ch2.4(D)		SZC-SZ0204-XX-000- DRW-100485	Rights of Way Key Plan 1	2 3	Latest	23 July 2021	Reflect updates to Order Limits

Building better energy together





	D.U.		Document List - Submissions				Changes to Plans (where
Document No.	PINS Ref.	Document Title		Versio n	Status	Submission Date	applicable)
2.4(D) 2.4(C)		SZC-SZ0204-XX-000- DRW-100486	Rights of Way Key Plan 2	2	Latest	12 January 2021	Reflect updates to Order Limits
2.4(D) 2.4(C)		SZC-SZ0704-XX-000- DRW-100513	Rights of Way Key Plan 3	1	Latest	12 January 2021	New Plan
2.4(D)2.4(C)		SZC-SZ0204-XX-000-	Main Development Site and Rail Rights of Way Plans -		Latest	12 January 2021	Reflect updates to Order Limits Clarification on footpath status
2.4(D) 2.4(DRW-100342	Sheet 1 of 28	2	Latest	23 July 2021	Reflect updates to Order Limits
C)							Clarification on footpath status
		SZC-SZ0204-XX-000- DRW-100344	Main Development Site and Rail Rights of Way Plans - Sheet 2 of 28	3 4			Inclusion of new footpath link between Aldhurst Farm and Kenton Hills
2.4(D)2.4(DRW-100344	Sheet 2 of 26	34	Latest	23 July 2021	Reflect updates to Order Limits
C)		SZC-SZ0204-XX-000- DRW-100346	Main Development Site and Rail Rights of Way Plans - Sheet 3 of 28	23			Clarification on footpath status
2.4(D) 2.4(C)	REP 2-007				Latest	12 January 2021	Reflect updates to Order Limits
-,		SZC-SZ0204-XX-000- DRW-100343	Main Development Site and Rail Rights of Way Plans - Sheet 4 of 28	2			Clarification on footpath status
2.4(D) 2.4(C)	REP 2-007				Latest	23 July 2021	Reflect updates to Order Limits
		SZC-SZ0204-XX-000- DRW-100347	Main Development Site and Rail Rights of Way Plans - Sheet 5 of 28	<u>24</u>			Clarification on footpath status
2.4(D) 2.4(C)	2-007	SZC-SZ0204-XX-000- DRW-100345	Main Development Site and Rail Rights of Way Plans - Sheet 6 of 28	3	Latest	2 June 2021	Updated key
2.4(D) 2.4(C)	REP 2-007	SZC-SZ0204-XX-000-	Main Development Site and Rail Rights of Way Plans -		Latest	12 January 2021	Reflect updates to Order Limits Clarification on footpath status
2.4(D) 2.4(REP	DRW-100357	Sheet 7 of 28	2	Latest	12 January	Reflect updates to Order Limits
C)	2-007	SZC-SZ0204-XX-000- DRW-100358	Main Development Site and Rail Rights of Way Plans - Sheet 8 of 28	2		2021	Clarification on footpath status
2.4(D) 2.4(C)	<u>REP</u> 2-007	SZC-SZ0204-XX-000-	Main Development Site and Rail Rights of Way Plans -		Latest	12 January 2021	Reflect updates to Order Limits Clarification on footpath status
2.4(D) 2.4(<u>REP</u>	DRW-100359	Sheet 9 of 28	2	Latest	23 July 2021	Reflect updates to Order Limits
C)	<u>2-007</u>	SZC-SZ0204-XX-000- DRW-100360	Main Development Site and Rail Rights of Way Plans - Sheet 10 of 28	<u>23</u>			Clarification on footpath status
2.4(D)2.4(C)	<u>REP</u> 2-007	SZC-SZ0204-XX-000- DRW-100418	Sports Facilities Rights of Way Plans - Sheet 11 of 28	2	Latest	12 January 2021	Update drawing number to out 28
2.4(D)2.4 (C)	REP 2-007	SZC-SZ0204-XX-000-	Fen Meadow (Halesworth) Rights of Way Plans - Sheet		Latest	12 January 2021	Update drawing number to out
2.4(D) 2.4(REP	DRW-100483	12 of 28	2	Latest	12 January	28
C)	<u>2-007</u>	SZC-SZ0204-XX-000- DRW-100417	Fen Meadow (Benhall) Rights of Way Plans - Sheet 13 of 28	2		2021	Update drawing number to out 28
2.4(D)2.4(C)	REP 2-007	SZC-SZ0204-XX-000- DRW-100419	Marsh Harrier Habitat Rights of Way Plans - Sheet 14 of 28	2	Latest	12 January 2021	Update drawing number to out 28

Building better energy together



NOT PROTECTIVELY MARKED

		Master	Document List - Submissions	wade to	the Planning in	spectorate	Changes to Plans (where
Document No.	PINS Ref.	Document Title		Versio n	Status	Submission Date	applicable)
2.4(D)2.4(C)	REP 2-007	SZC-SZ0204-XX-000- DRW-100334	Northern Park and Ride Rights of Way Plans - Sheet 15 of 28	2	Latest	12 January 2021	 Minor reduction to the Order Limits due to a mapping/boundary discrepancy and design refinement. Update drawing number to out of 28 Clarification on footpath status
2.4(D) 2.4(C)	REP 2-007	SZC-SZ0204-XX-000-	Southern Park and Ride Rights of Way Plans - Sheet 16 of 28		Latest	12 January 2021	 Reduction due to review of landowership boundaries and design development. Update drawing numbe to out of 28 Clarification on footpath
2.4(D) 2.4(REP 2-007	DRW-100335 SZC-SZ0204-XX-000-	Two Village Bypass Rights of Way Plans - Sheet 17 of	2	Latest	2 June 2021	status
2.4(D) 2.4(C)	REP 2-007	DRW-100336 SZC-SZ0204-XX-000-	Two Village Bypass Rights of Way Plans - Sheet 18 of	3	Latest	12 January 2021	Change in Order Limits reflect latest design Clarification on footpath status Update drawing number to out of 28 Inclusion of footpath diversion around Walk
2.4(D)2.4(C)	REP 2-007	SZC-SZ0204-XX-000- DRW-100338	Sizewell Link Road Rights of Way Plans - Sheet 19 of 28	2	Latest	12 January 2021	Barn Farm Change in Order Limits reflect latest design Clarification on private means of access Clarification on footpath status Update drawing numbe to out of 28 Change to permanent footpath diversions to reflect latest design
2.4(D) 2.4(G)	REP 2-007	SZC-SZ0204-XX-000- DRW-100339	Sizewell Link Road Rights of Way Plans - Sheet 20 of 28	3	Latest	12 January 2021	 Change in Order Limits reflect latest design Clarification on footpath status Update drawing number to out of 28 Change to permanent footpath diversions to reflect latest design
2.4(D) 2.4(G)	REP 2-007	SZC-SZ0204-XX-000- DRW-100340	Sizewell Link Road Rights of Way Plans - Sheet 21 of 28	3	Latest	12 January 2021	Change in Order Limits reflect latest design Clarification on private means of access Clarification on footpath status Update drawing number to out of 28 Change to permanent footpath diversions to reflect latest design
2.4(D) 2.4(C)	REP 2-007	SZC-SZ0204-XX-000- DRW-100341	Sizewell Link Road Rights of Way Plans - Sheet 22 of 28	3	Latest	12 January 2021	Change in Order Limits reflect latest design Inclusion of permanent footpath diversion on northern side of Sizewe Link Road east of Moat Road Clarification on footpath status Update drawing number to out of 28

Building better energy together



		Mastor F	Oocument List - Submissions	Made to	the Planning In	snectorate	
Document No.	PINS Ref.	Document Title	ocument List - Subillissions	Versio n	Status	Submission Date	Changes to Plans (where applicable)
							Change to permanent footpath diversions to reflect latest design
2.4(D)2.4(C)	REP 2-007	SZC-SZ0204-XX-000- DRW-100354	Freight Management Facility Rights of Way Plans - Sheet 23 of 28	2	Latest	12 January 2021	 No change to Order Limits. Update drawing number to out of 28
2.4(D)2.4(C)	REP 2-007	SZC-SZ0204-XX-000- DRW-100348	Yoxford Roundabout Rights of Way Plans - Sheet 24 of 28	2	Latest	12 January 2021	Reduction due to landownership boundaries. Update drawing number to out of 28 Clarification on footpath status
2.4(D)2.4(C)	REP 2-007	SZC-SZ0204-XX-000- DRW-100353	A12/B1119 Junction at Saxmundham Rights of Way Plans - Sheet 25 of 28	2	Latest	12 January 2021	 Minor reduction to the Order Limits due to a mapping/ boundary discrepancy. Update drawing number to out of 28
2.4(D)2.4(C)	<u>REP</u> 2-007	SZC-SZ0204-XX-000- DRW-100350	A1094/B1069 Junction South of Knodishall Rights of Way Plans - Sheet 26 of 28	2	Latest	12 January 2021	 Minor reduction to the Order Limits due to a mapping/boundary discrepancy. Update drawing number to out of 28
2.4(D) 2.4(C)	REP 2-007	SZC-SZ0204-XX-000- DRW-100352	A12 / A144 Junction South of Bramfield Rights of Way Plans - Sheet 27 of 28	2	Latest	12 January 2021	 No change to Order Limits. Update drawing number to out of 28
2.4(D)2.4(C)	<u>REP</u> 2-007	SZC-SZ0704-XX-000- DRW-100355	Pakenham Fen Meadow Rights of Way Plans - Sheet 28 of 28	1	Latest	12 January 2021	New Scheme
2.5 Main D	evelopr	nent Site Rail Plans – Pl		-			
2.5	<u>APP-</u> 016	Main Development Site Ra	il Plans For Approval	1	Superseded	27 May 2020	
2.5(A)	<u>AS-</u> 121	Main Development Site Ra	il Plans For Approval	2	Superseded	12 January 2021	
2.5(B)	<u>REP</u> 2-010	SZC-SZ0100-XX-000- DRW-100102	Main Development Site Temporary Construction Area Key Plan	3	Latest	2 June 2021	Corrected the titles of the drawing to provide clarity.
2.5(B)	<u>REP</u> 2-010	SZC-EW0103-XX-000- DRW-100017	Main Development Site Temporary Construction Area Proposed General Arrangement Sheet 1 of 4	3	Latest	2 June 2021	Corrected the titles of the drawing to provide clarity.
2.5(B)	REP 2-010	SZC-EW0103-XX-000- DRW-100018	Main Development Site Temporary Construction Area Proposed General Arrangement Sheet 2 of 4	3	Latest	2 June 2021	Corrected the titles of the drawing to provide clarity.
2.5(B)	REP 2-010	SZC-EW0103-XX-000- DRW-100019	Main Development Site Temporary Construction Area Proposed General Arrangement Sheet 3 of 4	3	Latest	2 June 2021	Corrected the titles of the drawing to provide clarity.
2.5(B)	<u>REP</u> 2-010	SZC-EW0103-XX-000- DRW-100020	Main Development Site Temporary Construction Area Proposed General Arrangement Sheet 4 of 4	3	Latest	2 June 2021	Corrected the titles of the drawing to provide clarity.
2.5(B)	<u>REP</u> 2-010	SZC-EW0103-XX-000- DRW-100021	Land East of Eastlands Industrial Estate - Proposed General Arrangement	3	Latest	2 June 2021	Corrected the titles of the drawing to provide clarity.
2.5 Main De	evelopr APP-	nent Site Highway Plans Main Development Site High		1	Superseded	27 May 2020	
2.5	<u>014</u>	Approval	griway i iaiis - i iaiis i Ui		Guperseued	27 Way 2020	edfeneray.com

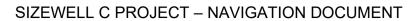
Building better energy together



NOT PROTECTIVELY MARKED

		Master	Document List - Submissions	Made to	the Planning In	spectorate	Changes to Plans (where
Document	PINS	Decument Title		Versio	Status	Submission	applicable)
No.	Ref.	Document Title Main Development Site Hi	ghway Plans - Plans For	n	Superseded	Date 12 January	
2.5(A)	119	Approval	griway Flatis - Flatis I Oi	2	Superseded	2021	
2.0(/1)	110	Main Development Site Hi	ghway Plans - Plans For	_	Latest	23 July 2021	
2.5(B)		Approval		<u>3</u>			
2.5(<u>CB</u> A)		SZC-SZ0204-XX-000-	Main Development Site		Latest	23 July 2021	
<u>Ch</u>		DRW-100504	Highway Works - Key Plan	<u>4</u> 2			Reflect updates to Order Limits
2.5(C)			Main Development Site		Latest	12 January	
<u>Ch</u> 2.5(AB)		SZC-SZ0204-XX-000-	Highway Works Proposed General Arrangement -			2021	Adjustment to highway/
		DRW-100000	Sheet 1 of 9	2			visibility splays
2.5(C)		DIW 100000	Main Development Site		Latest	23 July 2021	Vicionity opicys
Ch 2.5(AB)			Highway Works Proposed				
		SZC-SZ0204-XX-000-	General Arrangement -				Adjustment to highway/
		DRW-100104	Sheet 2 of 9	2 3			visibility splays
2.5(C)			Main Development Site		Latest	23 July 2021	
<u>Ch2.5(AB)</u>		070 070004 VV 000	Highway Works Proposed				Reflect updates to Order Limits
		SZC-SZ0204-XX-000- DRW-100105	General Arrangement - Sheet 3 of 9	2 4			adjustments to recycle centre access
2.5(C)		DKVV-100103	Main Development Site	<u> </u>	Latest	23 July 2021	access
2.5(0) Ch2.5(AB)			Highway Works Proposed		Latest	20 duly 2021	
<u>51.</u> 2.0(/ <u>12</u> /		SZC-SZ0204-XX-000-	General Arrangement -				
		DRW-100106	Sheet 4 of 9	4 <u>2</u>			No change
2.5(C)			Main Development Site		Latest	23 July 2021	
<u>Ch2.5(AB)</u>			Highway Works Proposed				
		SZC-SZ0204-XX-000-	General Arrangement -	40			No de se se
2.5(C)		DRW-100110	Sheet 5 of 9 Main Development Site	4 <u>2</u>	Latest	23 July 2021	No change
<u>2.5(C)</u> <u>Ch2.5(AB)</u>			Highway Works Proposed		Latest	<u>23 July 202 I</u>	Reflect updates to Order Limits
<u> </u>		SZC-SZ0204-XX-000-	General Arrangement -				adjustments to bridleway
		DRW-100111	Sheet 6 of 9	2 3			crossings
2.5(C)			Main Development Site		Latest	23 July 2021	
<u>Ch2.5(AB)</u>			Highway Works Proposed				
		SZC-SZ0204-XX-000-	General Arrangement -				
0.5(0)		DRW-100114	Sheet 7 of 9	4 <u>2</u>			No change
2.5(C)			Main Development Site Highway Works Proposed		Latest		
<u>Ch2.5(AB)</u>		SZC-SZ0204-XX-000-	General Arrangement -			12 January	Reflect updates to Order Limits
		DRW-100160	Sheet 8 of 9	2		2021	footpath widening
2.5(C)			Main Development Site		Latest		, and the same of
<u>Ch2.5(AB)</u>			Highway Works Proposed				
		SZC-SZ0204-XX-000-	General Arrangement -				
		DRW-100158	Sheet 9 of 9	1		27 May 2020	No change
.5 Main D	evelopi	ment Site Highway Plan	s not for approval				
				1	Superseded	27 May 2020	
2.5	APP-	•	ghway Plans — Plans Not For	'	Caporodada	27 May 2020	
2.5	015 AS-	Approval		2	Superseded	12 January	
(A)	116	•	ghway Plans - Plans Not For	2	Superseded	12 January 2021	
2.5(A)	110	Approval			Latast	2021	
			ghway Plans - Plans Not For		Latest		
2.5(B)		<u>Approval</u>		3	1 -44	23 July 2021	Defined and the Action is a site
		SZC-SZ0204-XX-000-	Main Development Site -		Latest		Reflect updates to Order Limits adjustments to recycle centre
		DRW-100497	Key Plan	2 3		23 July 2021	access
2.5(C)Ch					1 -44		
2.5(<u>C</u>) <u>Ch</u> 2.5(<u>C</u>)Ch 2.			Main Development Site		Latest		
			Main Development Site Main Site Access		Latest		
2.5(C)Ch2.		SZC-SZ0204-XX-000-	Main Development Site Main Site Access Roundabout Existing Site		Latest		
2.5(C)Ch2. 5(A <u>B</u>)		SZC-SZ0204-XX-000- DRW-100487	Main Development Site Main Site Access Roundabout Existing Site Plan - Sheet 1 of 22	1		27 May 2020	No change
2.5(C)Ch2. 5(AB) 2.5(C)Ch2.			Main Development Site Main Site Access Roundabout Existing Site Plan - Sheet 1 of 22 Main Development Site	1	Latest	12 January	
2.5(C)Ch2. 5(A <u>B</u>)		DRW-100487	Main Development Site Main Site Access Roundabout Existing Site Plan - Sheet 1 of 22 Main Development Site Main Site Access	1		•	Reflect updates to Order Limits
2.5(C)Ch2. 5(AB) 2.5(C)Ch2.		DRW-100487 SZC-SZ0204-XX-000-	Main Development Site Main Site Access Roundabout Existing Site Plan - Sheet 1 of 22 Main Development Site Main Site Access Roundabout Drainage Plan	1		12 January	Reflect updates to Order Limits Adjustment to highway/
2.5(C)Ch2- 5(AB) 2.5(C)Ch2- 5(AB)		DRW-100487	Main Development Site Main Site Access Roundabout Existing Site Plan - Sheet 1 of 22 Main Development Site Main Site Access Roundabout Drainage Plan - Sheet 2 of 22	1 2	Latest	12 January 2021	Reflect updates to Order Limits
2.5(C)Ch2. 5(AB) 2.5(C)Ch2.		DRW-100487 SZC-SZ0204-XX-000-	Main Development Site Main Site Access Roundabout Existing Site Plan - Sheet 1 of 22 Main Development Site Main Site Access Roundabout Drainage Plan	2		12 January	Reflect updates to Order Limits Adjustment to highway/
2.5(C)Ch2- 5(AB) 2.5(C)Ch2- 5(AB) 2.5(C)Ch2-		DRW-100487 SZC-SZ0204-XX-000-	Main Development Site Main Site Access Roundabout Existing Site Plan - Sheet 1 of 22 Main Development Site Main Site Access Roundabout Drainage Plan - Sheet 2 of 22 Main Development Site Main Site Access Roundabout Proposed	2	Latest	12 January 2021 12 January	Reflect updates to Order Limits Adjustment to highway/ visibility splays
2.5(C)Ch2- 5(AB) 2.5(C)Ch2- 5(AB) 2.5(C)Ch2-		SZC-SZ0204-XX-000- DRW-100488	Main Development Site Main Site Access Roundabout Existing Site Plan - Sheet 1 of 22 Main Development Site Main Site Access Roundabout Drainage Plan - Sheet 2 of 22 Main Development Site Main Site Access Roundabout Proposed Lighting Plan - Sheet 3 of		Latest	12 January 2021 12 January	Reflect updates to Order Limits Adjustment to highway/ visibility splays Reflect updates to Order Limits Adjustment to highway/
2.5(C)Ch2- 5(AB) 2.5(C)Ch2- 5(AB) 2.5(C)Ch2- 5(AB)		DRW-100487 SZC-SZ0204-XX-000- DRW-100488	Main Development Site Main Site Access Roundabout Existing Site Plan - Sheet 1 of 22 Main Development Site Main Site Access Roundabout Drainage Plan - Sheet 2 of 22 Main Development Site Main Site Access Roundabout Proposed Lighting Plan - Sheet 3 of 22	2	Latest	12 January 2021 12 January 2021	Reflect updates to Order Limits Adjustment to highway/ visibility splays Reflect updates to Order Limits
2.5(C)Ch2- 5(AB) 2.5(C)Ch2- 5(AB) 2.5(C)Ch2- 5(AB)		SZC-SZ0204-XX-000- DRW-100488	Main Development Site Main Site Access Roundabout Existing Site Plan - Sheet 1 of 22 Main Development Site Main Site Access Roundabout Drainage Plan - Sheet 2 of 22 Main Development Site Main Site Access Roundabout Proposed Lighting Plan - Sheet 3 of 22 Main Development Site		Latest	12 January 2021 12 January	Reflect updates to Order Limits Adjustment to highway/ visibility splays Reflect updates to Order Limits Adjustment to highway/
2.5(C)Ch2- 5(AB) 2.5(C)Ch2- 5(AB) 2.5(C)Ch2-		SZC-SZ0204-XX-000- DRW-100488	Main Development Site Main Site Access Roundabout Existing Site Plan - Sheet 1 of 22 Main Development Site Main Site Access Roundabout Drainage Plan - Sheet 2 of 22 Main Development Site Main Site Access Roundabout Proposed Lighting Plan - Sheet 3 of 22 Main Development Site Main Site Access		Latest	12 January 2021 12 January 2021	Reflect updates to Order Limits Adjustment to highway/ visibility splays Reflect updates to Order Limits Adjustment to highway/
2.5(C)Ch2- 5(AB) 2.5(C)Ch2- 5(AB) 2.5(C)Ch2- 5(AB)		SZC-SZ0204-XX-000- DRW-100488	Main Development Site Main Site Access Roundabout Existing Site Plan - Sheet 1 of 22 Main Development Site Main Site Access Roundabout Drainage Plan - Sheet 2 of 22 Main Development Site Main Site Access Roundabout Proposed Lighting Plan - Sheet 3 of 22 Main Development Site		Latest	12 January 2021 12 January 2021	Reflect updates to Order Limits Adjustment to highway/ visibility splays Reflect updates to Order Limits Adjustment to highway/

Building better energy together





		Master	Document List - Submissions	Made to	the Planning In	spectorate	
Document No.	PINS Ref.	Document Title		Versio n	Status	Submission Date	Changes to Plans (where applicable)
2.5(C)Ch2- 5(AB)		SZC-SZ0204-XX-000- DRW-100001	Main Development Site Main Site Access Roundabout Proposed Vertical Profiles - Sheet 5 of 22	1	Latest	27 May 2020	No change
2.5(C)Ch2. 5(AB)		SZC-SZ0204-XX-000- DRW-100495	Main Development Site Lover's Lane Existing Site Plan - Sheet 6 of 22	4 <u>2</u>	Latest	23 July 2021	No change
2.5(C)Ch2. 5(AB)		SZC-SZ0204-XX-000- DRW-100498	Main Development Site Lover's Lane Proposed Drainage Plan - Sheet 7 of 22	<u>23</u>	Latest	23 July 2021	Reflect updates to Order Limits / adjustment to recycle centre access
2.5(C)Ch2. 5(AB)		SZC-SZ0204-XX-000- DRW-100501	Main Development Site Lover's Lane Proposed Lighting Plan - Sheet 8 of 22	23	Latest	23 July 2021	Reflect updates to Order Limits / adjustment to recycle centre access
2.5(C)Ch2- 5(AB)		SZC-SZ0204-XX-000- DRW-100107	Main Development Site Lover's Lane Existing Utilities Layout and Diversions - Sheet 9 of 22	2	Latest	12 January 2021	Reflect updates to Order Limits / adjustment to recycle centre access
2.5(C)Ch2- 5(AB)		SZC-SZ0204-XX-000- DRW-100112	Main Development Site Lover's Lane Recycle Centre Left Turn Lane and Pegasus Crossing - Sheet 10 of 22	2 3	Latest	23 July 2021	Reflect updates to Order Limits / adjustment to recycle centre access
2.5(C)Ch2. 5(AB)		SZC-SZ0204-XX-000- DRW-100472	Main Development Site Sandy Lane Temporary Road Proposed General Arrangement - Sheet 11 of 22	1	Latest		No change
2.5(C)Ch2. 5(AB)		SZC-SZ0204-XX-000- DRW-100496	Main Development Site Lover's Lane Highway Works Cross Sections, Key Plan - Sheet 12 of 22	2	Latest	27 May 2020 12 January 2021	Reflect updates to Order Limits
2.5(C)Ch2. 5(AB)		SZC-SZ0204-XX-000- DRW-100171	Main Development Site Lover's Lane Highway Works Cross Sections - Sheet 13 of 22	4 <u>2</u>	Latest	23 July 2021	No change
2.5(C)Ch2. 5(AB)		SZC-SZ0204-XX-000- DRW-100172	Main Development Site Lover's Lane Highway Works Cross Sections - Sheet 14 of 22	1	Latest	27 May 2020	No change
2.5(C)Ch2. 5(AB)		SZC-SZ0204-XX-000- DRW-100173	Main Development Site Lover's Lane Highway Works Cross Sections - Sheet 15 of 22	1	Latest	27 May 2020	No change
2.5(C)Ch2. 5(AB)		SZC-SZ0204-XX-000- DRW-100508	Main Development Site Valley Road Proposed Access Existing Site Plan - Sheet 16 of 22	4 <u>2</u>	Latest	23 July 2021	No change
2.5(C)Ch2. 5(AB)		SZC-SZ0204-XX-000- DRW-100509	Main Development Site Valley Road Proposed Access Drainage Plan - Sheet 17 of 22	4 <u>2</u>	Latest	23 July 2021	No change
2.5(C)Ch2. 5(AB)		SZC-SZ0204-XX-000- DRW-100163	Main Development Site Valley Road Proposed Access Existing Utilities Layout and Diversions - Sheet 18 of 22	2	Latest	12 January 2021	Reflect updates to Order Limits / footpath widening
2.5(C)Ch2. 5(AB)		SZC-SZ0204-XX-000- DRW-100505	Main Development Site King George's Avenue Proposed Site Access Existing Site Plan- Sheet 19 of 22	1	Latest	27 May 2020	No change
2.5(C)Ch2- 5(AB)		SZC-SZ0204-XX-000- DRW-100506	Main Development Site King George's Avenue Proposed Site Access Propsoed Drainage Plan - Sheet 20 of 22	1	Latest	27 May 2020	No change
2.5(C)Ch2. 5(AB)		SZC-SZ0204-XX-000- DRW-100507	Main Development Site King George's Avenue Proposed Site Access	1	Latest	27 May 2020	No change

edfenergy.com

Building better energy together



NOT PROTECTIVELY MARKED

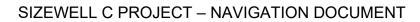
		Master F	Oocument List - Submissions	Made to	the Planning In	snectorate	
Document No.	PINS Ref.	Document Title	occument List - Submissions	Versio n	Status	Submission Date	Changes to Plans (where applicable)
			Proposed Lighting Plan - Sheet 21 of 22				
2.5(C)Ch2. 5(AB)		SZC-SZ0204-XX-000-	Main Development Site King George's Avenue Proposed Site access Existing Utilities and		Latest	27 May 2020	
		DRW-100159	Diversions - Sheet 22 of 22	1			No change
2.5 Main De	evelopr	ment Site Main Platform	Proposed General Arrange	ment (O	-	ans for appro	val
	APP-	SZC-SZ0100-XX-100-	Main Development Site Main Platform Proposed General Arrangement		Latest		
2.5	017	DRW-100089	(Operational)	1		27 May 2020	No change
2.5 Main De		-	rameter Plans for approva	1			
2.5	<u>APP-</u> 018 <u>AS-</u>	Plans For Approval	perational Parameter Plans – perational Parameter Plans –	2	Superseded Superseded	27 May 2020 12 January	
2.5(A)	118	Plans For Approval		2	ouperseded	2021	
2.5(B)	<u>REP</u> 2-009	SZC-SZ0100-XX-100- DRW-100050	Main Development Site Operational Parameter Plan - Key Plan	3	Latest	2 June 2021	Delete Zone 1M, which is no longer required as part of the proposals.
2.5(B)	REP 2-009	SZC-SZ0100-XX-100- DRW-100043	Main Development Site Operational Parameter Plan - Operational Platform - Sheet 1 of 4	3	Latest	2 June 2021	Delete Zone 1M, which is no longer required as part of the proposals.
(_)	REP 2-009				Latest	2 June 2021	Delete Zone 1M, which is no longer required as part of the
2.5(B)		SZC-SZ0100-XX-100- DRW-100047	Main Development Site Operational Parameter Plan - Upper Abbey Farm and surrounding area - Sheet 2 of 4	3			proposals.
2.3(В)	REP 2-009	DKW-100047	Main Development Site Operational Parameter Plan	3	Latest	12 January 2021	Reflect updates to Order Limits / change to operation parameter
2.5(B)		SZC-SZ0100-XX-100- DRW-100048	- SZB Relocated Facilties & National Grid Land - Sheet 3 of 4	2			zones
2.5(B)	<u>REP</u> 2-009	SZC-SZ0100-XX-100- DRW-100127	Main Development Site Operational Parameter Plan - Bat Barn - Sheet 4 of 4	1	Latest	12 January 2021	New parameter for Bat Barn, New Plan
	evelopr	ment Site Pylons Plans f					
2.5	<u>APP-</u> 019	SZC-SZ0701-XX-000- DRW-100128	Pylon Arrangement - Plan & Elevations	1	Latest	27 May 2020	
2.5 Main De		nent Site Landscape Pla					
2.5	APP- 020 AS-	Main Development Site La For Approval Main Development Site La	· ·	1	Superseded Superseded	27 May 2020 12 January	
<u>2.5(A)</u>	120	Approval Main Development Site La		<u>2</u>	Latest	2021 23 July 2021	
2.5(B)		Approval		<u>3</u>			
2.5(<u>C</u> A) <u>Ch</u>		SZC-SZ0701-XX-000- DRW-100133	Main Development Site Landscape Retention Plan - Key Plan	2 3	Latest	23 July 2021	Reflect updates to Order Limits
2.5(C) Ch2.5(A)		SZC-SZ0701-XX-000- DRW-100148	Main Development Site Landscape Retention Plan – Sheet 1 of 4	2	Latest	12 January 2021	Change in location of retention / clearance of landscaping
2.5(C) Ch2.5(A)		SZC-SZ0701-XX-000- DRW-100149	Main Development Site Landscape Retention Plan – Sheet 2 of 4	2	Latest	12 January 2021	Change in location of retention / clearance of landscaping
2.5(C) Ch2.5(A)		SZC-SZ0701-XX-000- DRW-100150	Main Development Site Landscape Retention Plan – Sheet 3 of 4	2 3	Latest	23 July 2021	Reflect updates to Order Limits
2.5(C) Ch2.5(A)		SZC-SZ0701-XX-000- DRW-100151	Main Development Site Landscape Retention Plan – Sheet 4 of 4	2 3	Latest	23 July 2021	Reflect updates to Order Limits
2.5(C) Ch2.5(A)		SZC-SZ0701-XX-000- DRW-100134	Main Development Site Clearance Plan - Key Plan	<u>23</u>	Latest Latest	23 July 2021 12 January	Reflect updates to Order Limits
2.5(C) Ch2.5(A)		SZC-SZ0701-XX-000- DRW-100152	Main Development Site Clearance Plan - Sheet 1 of 4	2	Latest	12 January 2021	Change in location of retention / clearance of landscaping



NOT PROTECTIVELY MARKED

		Master	Document List - Submissions	Made to 1	the Planning In	spectorate	
Document	PINS			Versio		Submission	Changes to Plans (where applicable)
No.	Ref.	Document Title	100	n	Status	Date	
2.5(C) Ch2.5(A)		SZC-SZ0701-XX-000- DRW-100153	Main Development Site Clearance Plan - Sheet 2 of 4	2	Latest	12 January 2021	Change in location of retention / clearance of landscaping
<u>2.5(C)</u>			Main Development Site		Latest	23 July 2021	Reflect updates to Order Limits
<u>Ch</u> 2.5(A)		SZC-SZ0701-XX-000- DRW-100154	Clearance Plan - Sheet 3 of 4	<u>23</u>			
2.5(C)			Main Development Site		Latest	12 January	Reflect updates to Order Limits
<u>Ch</u> 2.5(A)		SZC-SZ0701-XX-000- DRW-100155	Clearance Plan - Sheet 4 of 4	2		2021	
2.5(C)					Latest	12 January	Reflect updates to Order Limits
<u>Ch</u> 2.5(A)		SZC-SZ0701-XX-000- DRW-100145	Main Development Site Important Hedgerow Removal - Key Plan	2		2021	
2.5(C)					Latest	12 January	
<u>Ch</u> 2.5(A)		SZC-SZ0701-XX-000- DRW-100156	Main Development SiteImportant Hedgerow Removal - Sheet 1 of 4	2		2021	Change in location of retention / clearance of landscaping
2.5(C)		21111 100100	1,10,110,101,101,101,101		Latest	12 January	
<u>Ch2.5(A)</u>		SZC-SZ0701-XX-000- DRW-100157	Main Development Site Important Hedgerow Removal - Sheet 2 of 4	2		2021	Change in location of retention / clearance of landscaping
2.5(C)		BIW 100107	Tremeval Check 2 ch		Latest	12 January	Reflect updates to Order Limits
<u>Ch</u> 2.5(A)		SZC-SZ0701-XX-000- DRW-100158	Main Development Site Important Hedgerow Removal - Sheet 3 of 4	2		2021	
2.5(C)					Latest	12 January	Reflect updates to Order Limits
<u>Ch</u> 2.5(A)		SZC-SZ0701-XX-000-	Main Development Site Important Hedgerow			2021	
2 5 Main D	ovolopr	DRW-100159	Removal - Sheet 4 of 4 Plans not for approval	2			
2.5 Mail De	APP-	Main Development Site Fo		1	Latest	27 May 2020	
2.5	021	Not For Approval	ence Details Flans			,	
2.5 Main Do	evelopr	ment Site Construction	Parameter Plans for approv	<i>r</i> al			
2.5	APP- 022	Plans For Approval	onstruction Parameter Plans -	1	Superseded	27 May 2020	
2.5(A)	<u>AS-</u> 122	Main Development Site C Plans For Approval	onstruction Parameter Plans -	2	Superseded	12 January 2021	
2.5(B)	AS- 287	··	onstruction Parameter Plans -	3	Superseded	04 February 2021	
2.5(C)	PDA- 003	Main Development Site C Plans For Approval	onstruction Parameter Plans -	4	Superseded	10 March 2021	
2.0(0)	REP		Main Development Site		Latest		
0.5(D)	<u>2-008</u>	SZC-SZ0100-XX-100-	Construction Parameter			0.1	Included the approximate location of the CHP plant.
2.5(D)		DRW-100046	Plan - Key Plan	5		2 June 2021	
2.5(D) 2.5(D)	REP 2-008	SZC-SZ0100-XX-100- DRW-100092	Main Development Site Construction Parameter Plan – Sheet 1 of 4	5	Latest	2 June 2021 2 June 2021	Included the approximate location of the CHP plant.
2.5(D)		SZC-SZ0100-XX-100- DRW-100092 SZC-SZ0100-XX-100-	Main Development Site Construction Parameter Plan – Sheet 1 of 4 Main Development Site Construction Parameter		Latest		Included the approximate location of the CHP plant.
	2-008 REP	SZC-SZ0100-XX-100- DRW-100092	Main Development Site Construction Parameter Plan – Sheet 1 of 4 Main Development Site Construction Parameter Plan – Sheet 2 of 4	4		2 June 2021 10 March	Included the approximate location
2.5(D)	2-008 REP 2-008 REP 2-008	SZC-SZ0100-XX-100- DRW-100092 SZC-SZ0100-XX-100-	Main Development Site Construction Parameter Plan – Sheet 1 of 4 Main Development Site Construction Parameter Plan – Sheet 2 of 4 Main Development Site Construction Parameter Plan – Sheet 3 of 4	4	Latest	2 June 2021 10 March 2021 04 February 2021	Included the approximate location of the CHP plant.
2.5(D) 2.5(D) 2.5(D) 2.5(D)	2-008 REP 2-008 REP 2-008 REP 2-008	SZC-SZ0100-XX-100- DRW-100092 SZC-SZ0100-XX-100- DRW-100093 SZC-SZ0100-XX-100- DRW-100094 SZC-SZ0100-XX-100- DRW-100095	Main Development Site Construction Parameter Plan – Sheet 1 of 4 Main Development Site Construction Parameter Plan – Sheet 2 of 4 Main Development Site Construction Parameter Plan – Sheet 3 of 4 Main Development Site Construction Parameter Plan – Sheet 4 of 4	4	Latest	2 June 2021 10 March 2021 04 February	Included the approximate location of the CHP plant. Correction of minor error Minor drafting amendments to the
2.5(D) 2.5(D) 2.5(D) 2.5(D)	2-008 REP 2-008 REP 2-008 REP 2-008 REP 2-008	SZC-SZ0100-XX-100- DRW-100092 SZC-SZ0100-XX-100- DRW-100093 SZC-SZ0100-XX-100- DRW-100094 SZC-SZ0100-XX-100-	Main Development Site Construction Parameter Plan – Sheet 1 of 4 Main Development Site Construction Parameter Plan – Sheet 2 of 4 Main Development Site Construction Parameter Plan – Sheet 3 of 4 Main Development Site Construction Parameter Plan – Sheet 3 of 4 Main Development Site Construction Parameter Plan – Sheet 4 of 4 Is not for approval	4 4 3	Latest Latest Latest	2 June 2021 10 March 2021 04 February 2021 10 March 2021	Included the approximate location of the CHP plant. Correction of minor error Minor drafting amendments to the key
2.5(D) 2.5(D) 2.5(D) 2.5(D)	2-008 REP 2-008 REP 2-008 REP 2-008 REP 2-008	SZC-SZ0100-XX-100- DRW-100092 SZC-SZ0100-XX-100- DRW-100093 SZC-SZ0100-XX-100- DRW-100094 SZC-SZ0100-XX-100- DRW-100095 ment Site Sections Plan	Main Development Site Construction Parameter Plan – Sheet 1 of 4 Main Development Site Construction Parameter Plan – Sheet 2 of 4 Main Development Site Construction Parameter Plan – Sheet 3 of 4 Main Development Site Construction Parameter Plan – Sheet 4 of 4 Is not for approval Permanent Development	4 4 3	Latest	2 June 2021 10 March 2021 04 February 2021 10 March	Included the approximate location of the CHP plant. Correction of minor error Minor drafting amendments to the key
2.5(D) 2.5(D) 2.5(D) 2.5(D)	2-008 REP 2-008 REP 2-008 REP 2-008 REP 2-008	SZC-SZ0100-XX-100- DRW-100092 SZC-SZ0100-XX-100- DRW-100093 SZC-SZ0100-XX-100- DRW-100094 SZC-SZ0100-XX-100- DRW-100095	Main Development Site Construction Parameter Plan – Sheet 1 of 4 Main Development Site Construction Parameter Plan – Sheet 2 of 4 Main Development Site Construction Parameter Plan – Sheet 3 of 4 Main Development Site Construction Parameter Plan – Sheet 3 of 4 Main Development Site Construction Parameter Plan – Sheet 4 of 4 Is not for approval	4 4 3	Latest Latest Latest	2 June 2021 10 March 2021 04 February 2021 10 March 2021	Included the approximate location of the CHP plant. Correction of minor error Minor drafting amendments to the key
2.5(D) 2.5(D) 2.5(D) 2.5(D) 2.5(D)	2-008 REP 2-008 REP 2-008 REP 2-008 REP 2-008 APP- 023 APP-	SZC-SZ0100-XX-100- DRW-100092 SZC-SZ0100-XX-100- DRW-100093 SZC-SZ0100-XX-100- DRW-100094 SZC-SZ0100-XX-100- DRW-100095 ment Site Sections Plan SZC-SZ0701-XX-000- DRW-100129	Main Development Site Construction Parameter Plan – Sheet 1 of 4 Main Development Site Construction Parameter Plan – Sheet 2 of 4 Main Development Site Construction Parameter Plan – Sheet 3 of 4 Main Development Site Construction Parameter Plan – Sheet 4 of 4 Is not for approval Permanent Development Site - Sections A-A B-B C-C D-D Permanent Development	4 3 3	Latest Latest Latest	2 June 2021 10 March 2021 04 February 2021 10 March 2021	Included the approximate location of the CHP plant. Correction of minor error Minor drafting amendments to the key Correction of minor error
2.5(D) 2.5(D) 2.5(D) 2.5(D) 2.5(D)	2-008 REP 2-008 REP 2-008 REP 2-008 PEP 2-008 REP 2-008	SZC-SZ0100-XX-100- DRW-100092 SZC-SZ0100-XX-100- DRW-100093 SZC-SZ0100-XX-100- DRW-100094 SZC-SZ0100-XX-100- DRW-100095 ment Site Sections Plan SZC-SZ0701-XX-000-	Main Development Site Construction Parameter Plan – Sheet 1 of 4 Main Development Site Construction Parameter Plan – Sheet 2 of 4 Main Development Site Construction Parameter Plan – Sheet 3 of 4 Main Development Site Construction Parameter Plan – Sheet 4 of 4 Is not for approval Permanent Development Site - Sections A-A B-B C-C D-D	4 3 3	Latest Latest Latest Latest	2 June 2021 10 March 2021 04 February 2021 10 March 2021 27 May 2020	Included the approximate location of the CHP plant. Correction of minor error Minor drafting amendments to the key Correction of minor error

Building better energy together





		Master	Document List - Submissions	Made to	the Planning In	spectorate	
Document No.	PINS Ref.	Document Title		Versio	Status	Submission Date	Changes to Plans (where applicable)
	APP-	SZC-RF0000-XX-000-			Latest	27 May 2020	
2.5	<u>024</u>	DRW-100002	Proposed Site Layout Plan	1			No change
2.5	<u>APP-</u> 024	SZC-RF0000-XX-000- DRW-100005	Proposed Outage Store Block Plan	1	Latest	27 May 2020	No change
2.5	<u>APP-</u> 024	SZC-RF0000-XX-000- DRW-100011	Proposed Outage Store Roof Plan	1	Latest	27 May 2020	No change
2.5	<u>APP-</u> 024	SZC-RF0000-XX-000- DRW-100014	Proposed Outage Store North Elevation	1	Latest	27 May 2020	No change
2.5	<u>APP-</u> 024	SZC-RF0000-XX-000- DRW-100015	Proposed Outage Store South Elevation	1	Latest	27 May 2020	No change
2.5	<u>APP-</u> 024	SZC-RF0000-XX-000- DRW-100016	Proposed Outage Store East Elevation	1	Latest	27 May 2020	No change
2.5	<u>APP-</u> <u>024</u>	SZC-RF0000-XX-000- DRW-100017	Proposed Outage Store West Elevation	1	Latest	27 May 2020	No change
2.5	<u>APP-</u> 024	SZC-RF0000-XX-000- DRW-100018	Proposed Training Centre Block Plan	1	Latest	27 May 2020	No change
2.5	<u>APP-</u> 024	SZC-RF0000-XX-000- DRW-100022	Proposed Training Centre Roof Plan	1	Latest	27 May 2020	No change
2.5	<u>APP-</u> 024	SZC-RF0000-XX-000- DRW-100024	Proposed Training Centre North & South Elevations	1	Latest	27 May 2020	No change
2.5	<u>APP-</u> 024	SZC-RF0000-XX-000- DRW-100025	Proposed Training Centre East & West Elevations	1	Latest	27 May 2020	No change
2.5	<u>APP-</u> 024	SZC-RF0000-XX-000- DRW-100026	Coronation Wood Development Area Existing Site Plan	1	Latest	27 May 2020	No change
	APP-		Coronation Wood	<u>'</u>	Latest	27 May 2020	Shango
2.5	024	SZC-RF0000-XX-000- DRW-100027	Development Area Proposed Site Plan	1	_	•	No change
2.5	<u>APP-</u> 024	SZC-RF0000-XX-000- DRW-100028	Coronation Wood Development Area Yardman's Office	1	Latest	27 May 2020	No change
2.5	<u>APP-</u> 024	SZC-RF0000-XX-000- DRW-100029	Proposed Outage Car Park Existing Site Plan	1	Latest	27 May 2020	No change
2.5	<u>APP-</u> 024	SZC-RF0000-XX-000- DRW-100030	Proposed Outage Car Park Proposed Site Plan	1	Latest	27 May 2020	No change
2.5	<u>APP-</u> 024	SZC-RF0000-XX-000- DRW-100040	Pillbox Field Proposed Outage Car Park Landscape Plan	4	Latest	27 May 2020	
	evelopr		located Facilities Plans not	for appr	oval		No change
J. J. J. J. J.	APP-	SZC-RF0000-XX-000-	Proposed Outage Store		Latest	27 May 2020	
2.5	025	DRW-100006	Basement Plan	1		<u> </u>	No change
2.5	<u>APP-</u> 025	SZC-RF0000-XX-000- DRW-100007	Proposed Outage Store Ground Floor Plan	1	Latest	27 May 2020	No change
2.5	<u>APP-</u> 025	SZC-RF0000-XX-000- DRW-100008	Proposed Outage Store First Floor Plan	1	Latest	27 May 2020	No change
2.5	<u>APP-</u> 025	SZC-RF0000-XX-000- DRW-100009	Proposed Outage Store Second Floor Plan	1	Latest	27 May 2020	No change
2.5	<u>APP-</u> 025	SZC-RF0000-XX-000- DRW-100010	Proposed Outage Store Third Floor Plan	1	Latest	27 May 2020	No change
2.5	<u>APP-</u> 025	SZC-RF0000-XX-000- DRW-100012	Proposed Outage Store Section 1	1	Latest	27 May 2020	No change
2.5	<u>APP-</u> 025	SZC-RF0000-XX-000- DRW-100013	Proposed Outage Store Section 2	1	Latest	27 May 2020	No change
0.5	<u>APP-</u> 025	SZC-RF0000-XX-000-	Proposed Training Centre		Latest	27 May 2020	No charge
2.5	APP-	DRW-100019	Ground Floor Plan	1	Latest	27 May 2020	No change
2.5	025 APP-	SZC-RF0000-XX-000- DRW-100020	Proposed Training Centre First Floor Plan	1	Latest	27 May 2020	No change
2.5	025	SZC-RF0000-XX-000- DRW-100021	Proposed Training Centre Second Floor Plan	1	Latest	2. May 2020	No change

Building better energy together ______edfenergy.com



NOT PROTECTIVELY MARKED

		Master	Document List - Submissions	Made to	the Planning In	snectorate	
Decomont	DINIC	master	Bocument List - Oubinissions				Changes to Plans (where
Document No.	PINS Ref.	Document Title		Versio n	Status	Submission Date	applicable)
	APP-	SZC-RF0000-XX-000-	Proposed Training Centre		Latest	27 May 2020	
2.5	<u>025</u>	DRW-100023	Section 1 & 2	1			No change
	<u>APP-</u> 025				Latest	27 May 2020	
0.5	020	SZC-RF0000-XX-000-	Proposed Coronation Wood	_			No obone
2.5 2.5 Main D	eveloni	DRW-100036	Development Area Sections ervice Centre Plans for app	roval			No change
2.5 Wall D	APP-	SZC-SZ0701-XX-000-	ervice centre rians for app	Jovan	Latest	27 May 2020	
2.5	<u>026</u>	DRW-100118	Roof Plan	1			No change
2.5	<u>APP-</u> 026	SZC-SZ0701-XX-000- DRW-100119	North & South Elevations	1	Latest	27 May 2020	No change
0.5	APP-	SZC-SZ0701-XX-000-	E (0)M (E) ()		Latest	27 May 2020	
2.5	026	DRW-100120	East & West Elevations velopment Site Proposed I	1 Landscar	no Mastorplan	Plans not for	No change
2.5 Walli D	evelopi			Lanusca _l	Superseded	27 May 2020	арргочаг
2.5	<u>APP-</u> 027	Main Development Site Pe Proposed Landscape Mas Not For Approval	ermanent Development Site terplan Plans		·	,	
2.5(A)	<u>AS-</u> 117	Main Development Site Per Proposed Landscape Mas Not For Approval	ermanent Development Site terplan Plans	<u>2</u>	Superseded	<u>12 January</u> <u>2021</u>	
			ermanent Development Site		Latest	23 July 2021	
		Proposed Landscape Mas					
2.5(B)		Not For Approval		3	Latest	12 January	
		070 070704 VV 000	M : D I I O'I		Latest	2021	
2.5(<u>C</u> A) <u>Ch</u>		SZC-SZ0701-XX-000- DRW-100135	Main Development Site – Existing Landscape	2			Reflect updates to Order Limits
2.0(<u>0</u> / t) <u>011</u>		DIW 100100	Existing Euroscape		Latest	23 July 2021	Tremest apactes to Gradi Emilio
2.5(<u>C</u> A) <u>Ch</u>		SZC-SZ0701-XX-000- DRW-100141	Main Development Site – Landscape Masterplan (Operational)	24			Reflect updates to Order Limits (plus Water Resource Storage Area / Flood Mitigation Area
2.0(<u>0</u> , 1) <u>011</u>		2.00	(Operational)		Latest	27 May 2020	, and the second
2.5(<u>CA</u>) <u>Ch</u>		SZC-SZ0701-XX-000- DRW-100142	Main Development Site – Landscape Masterplan (Operational) Indicative Sections A-A B-B	1			No change
2.5(<u>C</u> A) <u>C</u> h	velopme	SZC-SZ0701-XX-000- DRW-100143 nt Site Nuclear Island (Unit	Main Development Site – Landscape Masterplan (Operational) Indicative Sections C-C D-D	1	Latest	27 May 2020	No change
		,	Boron Storage / Safeguard Blo	lgs / Nucle	ear Auxiliary Bldg	g / Access Towe	r
	APP-	SZC-SZ0701-XX-000-			Latest	27 May 2020	
2.5	028 APP-	DRW-100078	Roof Plan	1	Latest	27 May 2020	No change
2.5	<u>028</u>	SZC-SZ0701-XX-000- DRW-100079	West & North Elevations	1	Latest	27 May 2020	No change
	APP-	SZC-SZ0701-XX-000-			Latest	27 May 2020	
2.5	028	DRW-100080	East & South Elevations	1			No change
Unit 1: Radio	APP-	Vaste Storage / Radioactive	Waste Process Building		Latest	27 May 2020	
2.5	028	SZC-SZ0701-XX-000- DRW-100081	Roof Plan	1		•	No change
2.5	<u>APP-</u> 028	SZC-SZ0701-XX-000- DRW-100082	Elevations	4	Latest	27 May 2020	No change
			Elevations t warehouse / Facilities for Dec	ntaminati	on / Effluent Tan	ks/ Refuelling W	No change Vater Storage Tank
-OHIL 1. HOLL	APP-	SZC-SZ0701-XX-000-	- Marchodoc / Facilities for Deci		Latest	27 May 2020	rator otorago rank
2.5	028	DRW-100083	Roof Plan	1			No change
	APP-	SZC-SZ0701-XX-000-			Latest	27 May 2020	
2.5	<u>028</u>	DRW-100084	Elevations	1			No change
Unit 1: Emer			8/ Cooling Water Discharge Wei	r Building	<u>, , , , , , , , , , , , , , , , , , , </u>	07.140000	
0.5	<u>APP-</u> 028	SZC-SZ0701-XX-000-	Roof Diam	_	Latest	27 May 2020	No shange
2.5		DRW-100087	Roof Plan	1			No change

Building better energy together



NOT PROTECTIVELY MARKED

	DING			V		Culturalism	Changes to Plans (where
ocument o.	PINS Ref.	Document Title		Versio n	Status	Submission Date	applicable)
	APP-	SZC-SZ0701-XX-000-			Latest	27 May 2020	
2.5	<u>028</u>	DRW-100088	Elevations	1			No change
it 1: Emer			W Cooling Water Discharge We	eir Building	(Type 2) Latest	27 May 2020	T
0.5	<u>APP-</u> 028	SZC-SZ0701-XX-000- DRW-100085	Doof Dlan	1	Latest	27 Way 2020	No shanna
2.5	APP-		Roof Plan	1	Latest	27 May 2020	No change
2.5	028	SZC-SZ0701-XX-000- DRW-100086	Elevations	1	Latoot	27 Way 2020	No change
	velonme	nt Site Nuclear Island (Unit		1			i vo change
		,	/ Boron Storage / Safeguard Bl	das / Nucle	ear Auxiliary Bldo	ı / Access Towe	r
m. 2. 1 (343	APP-	SZC-SZ0701-XX-000-	, Bereit eterage , Bareguara Br	ago / I taolo	Latest	27 May 2020	
2.5	029	DRW-100089	Roof Plan	1		-	No change
	<u>APP-</u> 029	SZC-SZ0701-XX-000-			Latest	27 May 2020	
2.5		DRW-100090	West & North Elevations	1	1.4.4	07.140000	No change
	<u>APP-</u> 029	SZC-SZ0701-XX-000-			Latest	27 May 2020	
2.5		DRW-100091	East & South Elevations	1			No change
ııt 2: Radio	APP-	/aste Treatment Building SZC-SZ0701-XX-000-				27 May 2020	
2.5	029	DRW-100092	Roof Plan	1		Zi iviay ZUZU	No change
-	APP-	SZC-SZ0701-XX-000-				27 May 2020	
2.5	<u>029</u>	DRW-100093	Elevations	1			No change
nit 2: Emer			C/ Cooling Water Discharge We	eir Building	(Type 2)	07.14 0000	
2.5	<u>APP-</u> 029	SZC-SZ0701-XX-000- DRW-100096	Roof Plan	1		27 May 2020	No change
2.0	APP-	SZC-SZ0701-XX-000-	TOOT Flair	'		27 May 2020	110 Onlango
2.5	029	DRW-100097	Elevations	1			No change
nit 2: Emer	<u> </u>		D/ Cooling Water Discharge We	eir Building	(Type 1)		
2.5	<u>APP-</u> 029	SZC-SZ0701-XX-000-	Doof Dlan	1		27 May 2020	No shange
2.5	APP-	DRW-100098 SZC-SZ0701-XX-000-	Roof Plan	ı		27 May 2020	No change
2.5	029	DRW-100099	Elevations	1		a,	No change
.5 Main De	velopme	ent Site Conventional Island	(Unit 1) Plans for approval				
nit 1: Turbi			_		_		
2.5	<u>APP-</u> 030	SZC-SZ0701-XX-000- DRW-100100	Roof Plan, East & West Elevations	1		27 May 2020	No shange
2.5	APP-	SZC-SZ0701-XX-000-	Elevations	1		27 May 2020	No change
2.5	030	DRW-100101	North & South Elevations	1		27 May 2020	No change
nit 1: Conv	entional	Island Electrical Building					
0.5	APP-	SZC-SZ0701-XX-000-	D (D)			27 May 2020	
2.5	030 APP-	DRW-100104 SZC-SZ0701-XX-000-	Roof Plan	1		27 May 2020	No change
2.5	030	DRW-100105	West Elevations	1		21 May 2020	No change
	APP-	SZC-SZ0701-XX-000-				27 May 2020	Ŭ
2.5	030	DRW-100106	South & East Elevations	1			No change
nit 1: Gas l			ormer / Unit Transformer / Auxi	liary Transf	ormer	07 May 2000	
2.5	<u>APP-</u> 030	SZC-SZ0701-XX-000- DRW-100107	Roof Plan	1		27 May 2020	No change
	APP-	SZC-SZ0701-XX-000-		1		27 May 2020	
2.5	<u>030</u>	DRW-100108	Elevations	1			No change
		nt Site Conventional Island	(Unit 2) Plans for approval				
nit 2: Turbi						27 May 2020	
0.5	<u>APP-</u> 031	SZC-SZ0701-XX-000-	Roof Plan, East & West			27 May 2020	No about
2.5	APP-	DRW-100109	Elevations	1		27 May 2020	No change
2.5	031	SZC-SZ0701-XX-000- DRW-100110	North & South Elevations	1		21 Way 2020	No change
		Island Electrical Building	North & Could Elevations	1			140 Grange
 	APP-	SZC-SZ0701-XX-000-				27 May 2020	
2.5	031	DRW-100113	Roof Plan	1		, == 3	No change
	APP-	SZC-SZ0701-XX-000-		<u> </u>		27 May 2020	-g-
2.5	031	DRW-100114	West Elevations	1		-	No change
	APP-	SZC-SZ0701-XX-000-				27 May 2020	-
2.5	<u>031</u>	DRW-100115	North & East Elevations	1			No change
nit 2: Gas I	nsulated	Switch Gear / Main Transf	ormer / Unit Transformer / Auxi	liary Transf	ormer		
5 Main De		nt Site Cooling Water Pump	house & Associated Buildings	(Unit 1) Pla	ns for approval		
	<u>APP-</u>	SZC-SZ0701-XX-000-				27 May 2020	
2.5	031	DRW-100116	Roof Plan	1			No change

Building better energy together



NOT PROTECTIVELY MARKED

		Master	Document List - Submissions	Made to	the Planning Inspectorate	
Document No.	PINS Ref.	Document Title		Versio n	Submission Status Date	Changes to Plans (where applicable)
	APP-	SZC-SZ0701-XX-000-			27 May 2020	
2.5	031	DRW-100117	Elevations	1		No change
ain Develo			se & Associated Buildings (Unit	1) Plans f		
2.5	<u>APP-</u> 033	SZC-SZ0701-XX-000- DRW-100124	Roof Plan	1	27 May 2020	No change
2.5	<u>APP-</u> 033	SZC-SZ0701-XX-000- DRW-100125	Elevations	1	27 May 2020	No change
	Fiahtina \	Water Distribution Building	Lievations	,		140 change
	APP-	SZC-SZ0701-XX-000-				
2.5	033	DRW-100127	Roof Plan & Elevations	1	27 May 2020	No change
.5 Main De			ocated Facilities Option 1 -	- Plans F		I
2.5	<u>AS-</u> 115	SZC-RF0000-XX-000- DRW-100046	Proposed Site Layout Plan	1	12 January 2021	New scheme
2.5	<u>AS-</u> 115	SZC-RF0000-XX-000- DRW-100048	Proposed Outage Store Block Plan	1	12 January 2021	New scheme
	<u>AS-</u> 115	SZC-RF0000-XX-000-	Proposed Outage Store		12 January 2021	
2.5	AS-	DRW-100054	Roof Plan	1	12 January 2021	New scheme
2.5	<u>115</u>	SZC-RF0000-XX-000- DRW-100057	Proposed Outage Store North Elevation	1	,	New scheme
2.5	<u>AS-</u> 115	SZC-RF0000-XX-000- DRW-100058	Proposed Outage Store South Elevation	1	12 January 2021	New scheme
	<u>AS-</u> 115	SZC-RF0000-XX-000-	Proposed Outage Store		12 January 2021	
2.5	AS-	DRW-100059 SZC-RF0000-XX-000-	East Elevation Proposed Outage Store	1	12 January 2021	New scheme
2.5	<u>115</u>	DRW-100060	West Elevation	1	40 1 2021	New scheme
2.5	<u>AS-</u> 115	SZC-RF0000-XX-000- DRW-100061	Proposed Training Centre Block Plan	1	12 January 2021	New scheme
2.5	<u>AS-</u> 115	SZC-RF0000-XX-000- DRW-100065	Proposed Training Centre Roof Plan	1	12 January 2021	New scheme
2.0	AS-	D1(VV-100000	TOOT TAIT	'	12 January 2021	140W SOHOHIC
2.5	<u>115</u>	SZC-RF0000-XX-000- DRW-100067	Proposed Training Centre North & South Elevations	1		Nowachama
2.5	AS-	DRW-100067	North & South Elevations	ı	12 January 2021	New scheme
2.5	115	SZC-RF0000-XX-000- DRW-100068	Proposed Training Centre East & West Elevations	1	·	New scheme
	AS-			'	12 January 2021	, , , , , , , , , , , , , , , , , , ,
2.5	115	SZC-RF0000-XX-000- DRW-100070	Coronation Wood Development Area	4	,	New scheme
2.3	AS-		Proposed Site Plan	1	12 January 2021	IAEM 20161116
2.5	115	SZC-RF0000-XX-000- DRW-100073	Proposed Car Park Plan	1	January 2021	New scheme
2.0	AS-	SZC-RF0000-XX-000-	. Topocoa our Funt full		12 January 2021	
2.5	<u>115</u>	DRW-100078	Outage Laydown Area Plan	1		New scheme
	<u>AS-</u> 115	670 DE0000 VV 000	Proposed Coronation Wood		12 January 2021	
2.5		SZC-RF0000-XX-000- DRW-100083	Development Area Landscape Plan	1		New scheme
2.5	<u>AS-</u> 115	SZC-RF0000-XX-000- DRW-100088	Pillbox Field Proposed Landscape Plan	1	12 January 2021	New scheme
	evelopr		ocated Facilities Option 2 -	- Plans F	or Approval	
2.5	REP 1-003	SZC-SZ0100-XX-000- DRW-100243	Proposed Outage Store Block Plan	1	12 May 2021	New scheme
2.5	REP 1-003	SZC-SZ0100-XX-000- DRW-100244	Proposed Outage Store Roof Plan	1	12 May 2021	New scheme
2.5	REP 1-003	SZC-SZ0100-XX-000- DRW-100245	Proposed Outage Store North Elevation	1	12 May 2021	New scheme
2.5	REP 1-003	SZC-SZ0100-XX-000- DRW-100246	Proposed Outage Store South Elevation	1	12 May 2021	New scheme
2.5	REP	SZC-SZ0100-XX-000-	Proposed Outage Store	1	12 May 2021	New scheme
2.5	1-003 REP	DRW-100247 SZC-SZ0100-XX-000-	East Elevation Proposed Outage Store	1	12 May 2021	New scheme
	1-003	DRW-100248	West Elevation		,	



NOT PROTECTIVELY MARKED

		Master	Document List - Submissions	Made to	the Planning Ins	spectorate	
Document	PINS			Versio		Submission	Changes to Plans (where applicable)
No. 2.5	Ref.	Document Title SZC-SZ0100-XX-000-	Branged Training Centre	n 1	Status	Date	New scheme
	<u>REP</u> 1-003	DRW-100249	Proposed Training Centre Block Plan	1		12 May 2021	
2.5	<u>REP</u> 1-003	SZC-SZ0100-XX-000- DRW-100250	Proposed Training Centre Roof Plan	1		12 May 2021	New scheme
2.5	REP 1-003	SZC-SZ0100-XX-000- DRW-100251	Proposed Training Centre North & South Elevations	1		12 May 2021	New scheme
2.5	<u>REP</u> 1-003	SZC-SZ0100-XX-000- DRW-100252	Proposed Training Centre East & West Elevations	1		12 May 2021	New scheme
2.5	REP 1-003	SZC-SZ0100-XX-000- DRW-100253	Coronation Wood Development Area Proposed Site Plan	1		12 May 2021	New scheme
2.5	REP 1-003	SZC-SZ0100-XX-000- DRW-100254	Proposed Coronation Wood Development Area Landscape Plan	1		12 May 2021	New scheme
2.5	REP 1-003	SZC-SZ0100-XX-000- DRW-100255	Pillbox Field Proposed Landscape Plan	1		12 May 2021	New scheme
2.5 Main D	evelopr	nent Site Permanent an	d Temporary Beach Landin	g Facilit			
	PDA-	Main Development Site Pe		1	Superseded	10 March 2021	
2.5	<u>004</u>	Beach Landing Facility and					
2.5(A)	<u>PDA-</u> 004	SZC-SZ0100-XX-000- DRW-100200	Key Plan Rule 17 Request for Further Information	1		10 March 2021	No change
2.3 <u>(A)</u>	PDA-	DKVV-100200	Permanent BLF	1	,	10 March 2021	INO Change
	004	070 070400 VV 000	Typical Plans and Sections				
2.5 <u>(A)</u>		SZC-SZ0100-XX-000- DRW-100201	(May 2020)Rule 17 Request for Further Information				No change
	PDA-		Permanent BLF	1	,	10 March 2021	
	004	670 670400 VV 000	Typical Plans and Sections				
2.5(A)		SZC-SZ0100-XX-000- DRW-100202	(Jan 2021)Rule 17 Request for Further Information				No change
	PDA-		Temporary BLF	1	,	10 March 2021	
	004		Typical Plans and Sections				
		SZC-SZ0100-XX-000-	(Jan 2021) Rule 17 Request for Further				
2.5 <u>(A)</u>		DRW-100203	Information				No change
	PDA-		Operational SSSI Crossing	1	,	10 March 2021	
	<u>004</u>		Typical Plans and Sections (May 2020)				
		SZC-SZ0100-XX-000-	Rule 17 Request for Further				
2.5 <u>(A)</u>	DD 4	DRW-100204	Information			10.14	No change
	PDA- 005		Operational SSSI Crossing Typical Plans and Sections	1	ĺ	10 March 2021	
	000		(Jan 2021)				
0.5(4)		SZC-SZ0100-XX-000-	Rule 17 Request for Further				No. 1 and a
2.5 <u>(A)</u>	PDA-	DRW-100205	Information Construction SSSI Crossing	1	,	10 March 2021	No change
	005		Typical Plans and Sections				
		SZC-SZ0100-XX-000-	(May 2020) Rule 17 Request for Further				
2.5(A)		DRW-100206	Information				No change
	PDA-		Construction SSSI Crossing	1	,	10 March 2021	
	<u>005</u>		Typical Plans and Sections (Jan 2021)				
		SZC-SZ0100-XX-000-	Rule 17 Request for Further				
2.5 <u>(A)</u>		DRW-100207	Information				No change
	PDA- 005		Bailey Bridge Stage SSSI Crossing	1		10 March 2021	
	000		Typical Plans and Sections				
		070 070400 104	(May 2020)				
2.5 <u>(A)</u>		SZC-SZ0100-XX-000- DRW-100208	Rule 17 Request for Further Information				No change
<u>// //</u>	PDA-		Bailey Bridge Stage SSSI	1	,	10 March 2021	
	005		Crossing				
			Typical Plans and Sections (Jan 2021)				
		SZC-SZ0100-XX-000-	Rule 17 Request for Further				
2.5 <u>(A)</u>		DRW-100209	Information Main Davidanment Site			10 M 0001	No change
0.5	PDA- 005	SZC-SZ0100-XX-000-	Main Development Site General Arrangement	1	<u> </u>	10 March 2021	Negleone
2.5	500	DRW-100210	Jones and Transgomonic				No change

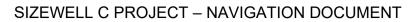
Building better energy together



NOT PROTECTIVELY MARKED

		Master_	Document List - Submissions	Made to	the Planning In	spectorate	
Document No.	PINS Ref.	Document Title	Sodinon Lio. Guannociono	Versio	Status	Submission Date	Changes to Plans (where applicable)
No.	IXCI.	Document Title	Extract Rule 17 Request for Further Information		Status	Date	
2.5 Propos	ed Site	Plan Leiston Leisure C	entre Phase				
2.5(B)	<u>REP</u> 2-011	PDB17-033-06-02-P1	Proposed Site Plan Leiston Leisure Centre Phase	1		2 June 2021	Includes the approximate location of flood lighting.
2 F Tomporo	m, and l	Bormanant Casatal Dafan	oo Eooturo Blono - Not for An	nroval			
2.5 Tempora	REP		ce Feature Plans – Not for Appent Coastal Defence Feature	1 1		24 June 2021	
<u>2.5</u>	<u>3-004</u>	Plans – Not for Approval					
2.5 <u>(A)</u>		SZC-SZ0100-XX-000- DRW-100260	Temporary Coastal Defence Feature General Arrangement	4 <u>2</u>		2 <u>3</u> Ju <u>ly</u> 2021	
2.5(A)		SZC-SZ0100-XX-000- DRW-100261	Permanent Coastal Defence Feature General Arrangement	4 <u>2</u>		23 July 2021	
2.5(A)		SZC-SZ0100-XX-000- DRW-100262	Temporary Coastal Defence Feature Typical Section	4 <u>2</u>		23 July 2021	
2.5(A)		SZC-SZ0100-XX-000- DRW-100263	Permanent Coastal Defence Feature Typical Sections	4 <u>2</u>		23 July 2021	
		SZC-SZ0100-XX-000-	Permanent Coastal Defence Feature Adaptive	4 <u>2</u>		23 July 2021	
2.5(A) 2.6 Norther	n Park	DRW-100264 and Ride Plans for app	Design Typical Section				
2.5 11010101	urk	and that I falls for app	. J. W.	1	Superseded	27 May 2020	
2.6	<u>APP-</u> 034	Northern Park and Ride P For Approval	ans				
2.6(A)	AS- 124	SZC-SZ0204-FP-000- DRW-100047	Northern Park And Ride Proposed Parameter Plan	2	1:	2 January 2021	Minor reduction to the Order Limits due to a mapping/ boundary discrepancy and design refinement
2.6(A)	<u>AS-</u> <u>124</u>	SZC-SZ0204-FP-000- DRW-100001	Northern Park And Ride Proposed General Arrangement	2	1:	2 January 2021	Minor reduction to the Order Limits due to a mapping/ boundary discrepancy and design refinement
2.0(1)	<u>AS-</u> 124	DIW 100001	Arrangement		1:	2 January 2021	Minor reduction to the Order Limits due to a mapping/ boundary discrepancy and design
2.6(A)	A C	SZC-SZ0701-XX-000- DRW-100160	Northern Park And Ride Site Clearance Plan	2	41	0. 1 2004	refinement
2.6(A)	<u>AS-</u> 124	SZC-SZ0701-XX-000- DRW-100161	Northern Park And Ride Proposed Landscape Masterplan And Finished Levels	2	1.	2 January 2021	Minor reduction to the Order Limits due to a mapping/ boundary discrepancy and design refinement
2.6(A)	<u>AS-</u> 124	SZC-SZ0701-XX-000- DRW-100162	Northern Park And Ride Removal And Reinstatement Plan	2	1:	2 January 2021	Minor reduction to the Order Limits due to a mapping/ boundary discrepancy and design refinement
	n Park	and Ride Plans not for					
				1	Superseded	27 May 2020	
2.6	<u>APP-</u> 035	Northern Park and Ride P Not for Approval	ans				
	<u>AS-</u> <u>123</u>				1:	2 January 2021	Minor reduction to the Order Limits due to a mapping/ boundary discrepancy and design
2.6(A)	AS-	SZC-SZ0100-XX-000- DRW-100066	Northern Park and Ride Existing Site Plan	2	11	2 January 2021	refinement Minor reduction to the Order
	123	SZC-SZ0204-FP-000-	Northern Park and Ride		,	_ January 2021	Limits due to a mapping/ boundary discrepancy and design
2.6(A)		DRW-100045	Proposed Drainage Plan	2			refinement
2.6(A)	<u>AS-</u> <u>123</u>	SZC-SZ0204-FP-000- DRW-100105	Northern Park and Ride Proposed Lighting and CCTV Plan Key Plan	2	1:	2 January 2021	Minor reduction to the Order Limits due to a mapping/ boundary discrepancy and design refinement

Building better energy together





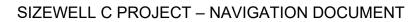
		Master	Document List - Submissions	Made to	the Planning Inspectorate	
Document	PINS			Versio	Submission	Changes to Plans (where applicable)
No.	Ref. AS- 123	SZC-SZ0204-FP-000-	Northern Park and Ride Proposed Lighting and CCTV Plan - Sheet 1 of 4	n	Status Date 12 January 2021	Minor reduction to the Order Limits due to a mapping/ boundary discrepancy and design refinement
2.6(A) 2.6(A)	AS- 123	DRW-100003 SZC-SZ0204-FP-000- DRW-100004	Northern Park and Ride Proposed Lighting and CCTV Plan - Sheet 2 of 4	2	12 January 2021	Minor reduction to the Order Limits due to a mapping/ boundary discrepancy and design refinement
2.6(A)	AS- 123	SZC-SZ0204-FP-000- DRW-100005	Northern Park and Ride Proposed Lighting and CCTV Plan - Sheet 3 of 4	2	12 January 2021	Minor reduction to the Order Limits due to a mapping/ boundary discrepancy and design refinement
2.6(A)	<u>AS-</u> <u>123</u>	SZC-SZ0204-FP-000- DRW-100098	Northern Park and Ride Proposed Lighting and CCTV Plan - Sheet 4 of 4	2	12 January 2021	Minor reduction to the Order Limits due to a mapping/ boundary discrepancy and design refinement
2.6(A)	<u>AS-</u> <u>123</u>	SZC-SZ0204-FP-000- DRW-100106	Northern Park and Ride Proposed Signage Plan Key Plan	2	12 January 2021	Minor reduction to the Order Limits due to a mapping/ boundary discrepancy and design refinement
2.6(A)	APP- 035	SZC-SZ0204-FP-000- DRW-100066	Northern Park and Ride Proposed Signage Plan - Sheet 1 of 4		27 May 2020 27 May 2020	-
2.6(A)	035 APP-	SZC-SZ0204-FP-000- DRW-100067	Northern Park and Ride Proposed Signage Plan - Sheet 2 of 4	1	27 May 2020	No change
2.6(A)	035	SZC-SZ0204-FP-000- DRW-100068	Northern Park and Ride Proposed Signage Plan - Sheet 3 of 4	1		No change
2.6(A)	<u>AS-</u> <u>123</u>	SZC-SZ0204-FP-000- DRW-100101	Northern Park and Ride Proposed Signage Plan - Sheet 4 of 4	2	12 January 2021	Minor reduction to the Order Limits due to a mapping/ boundary discrepancy and design refinement
2.6(A)	<u>AS-</u> 123	SZC-SZ0204-FP-000- DRW-100069	Northern Park and Ride Existing and Proposed Cross Sections - Sheet 1 of 3	2	12 January 2021	Minor reduction to the Order Limits due to a mapping/ boundary discrepancy and design refinement
2.6(A)	<u>AS-</u> 123	SZC-SZ0204-FP-000- DRW-100070	Northern Park and Ride Existing and Proposed Cross Sections - Sheet 2 of 3	2	12 January 2021	Minor reduction to the Order Limits due to a mapping/ boundary discrepancy and design refinement
2.6(A)	<u>AS-</u> <u>123</u>	SZC-SZ0204-FP-000- DRW-100100	Northern Park and Ride Existing and Proposed Cross Sections - Sheet 3 of 3	2	12 January 2021	Minor reduction to the Order Limits due to a mapping/ boundary discrepancy and design refinement
2.6(A)	<u>AS-</u> <u>123</u>	SZC-SZ0204-FP-000- DRW-100043	Northern Park and Ride Proposed Site Points of Connection	2	12 January 2021	Minor reduction to the Order Limits due to a mapping/ boundary discrepancy and design refinement
2.6(A)	AS- 123	SZC-SZ0204-XX-000- DRW-100023	Northern Park And Ride Existing Utilities Layout And Diversions	2	12 January 2021	Minor reduction to the Order Limits due to a mapping/ boundary discrepancy and design refinement
2.6(A)	<u>APP-</u> 035	SZC-SZ0204-FP-000- DRW-100007	Northern Park and Ride Proposed Amenity / Welfare Building	1	27 May 2020	No change
2.6(A)	<u>APP-</u> 035	SZC-SZ0204-FP-000- DRW-100006	Northern Park and Ride Proposed Security Building	1	27 May 2020	No change



NOT PROTECTIVELY MARKED

		Master	Document List - Submissions	Made to	the Planning In	spectorate	
Document No.	PINS Ref.	Document Title		Versio	Status	Submission Date	Changes to Plans (where applicable)
NO.	APP-	Document Title		n	Status	27 May 2020	
	035	SZC-SZ0204-FP-000-	Northern Park and Ride			·	
2.6(A)		DRW-100060	Proposed Security Booth	1			No change
	APP-					27 May 2020	
	<u>035</u>	SZC-SZ0204-FP-000-	Northern Park and Ride				
2.6(A)	ADD	DRW-100063	Proposed Smoking Shelter	1		27 May 2020	No change
	<u>APP-</u> 035					27 May 2020	
2.6(A)		SZC-SZ0204-FP-000- DRW-100061	Northern Park and Ride Proposed Cycle Shelter	1			No change
2.0(A)	APP-	DIXW-100001	1 Toposed Gyole Official	'		27 May 2020	140 change
	035	SZC-SZ0204-FP-000-	Northern Park and Ride			•	
2.6(A)		DRW-100062	Proposed Bus Shelter	1			No change
2.7 Southe	rn Park	and Ride for approval					
				1	Superseded	27 May 2020	
2.7	<u>APP-</u> 036	Southern Park and Ride F For Approval	Plans				
	<u>AS-</u> 125				12	2 January 2021	Reduction due to review of land
	125	SZC-SZ0204-FP-000-	Southern Park And Ride				ownership boundaries and desig development
2.7(A)	AS-	DRW-100056	Proposed Parameter Plan	2	10	2 January 2021	Reduction due to review of land
	125	070 07000	Southern Park And Ride		12	January 2021	ownership boundaries and desig
2.7(A)		SZC-SZ0204-FP-000- DRW-100009	Proposed General Arrangement	2			development
2.7 (7 1)	AS-	BIW 100000	7 trangement		12	2 January 2021	Reduction due to review of land
	<u>125</u>	SZC-SZ0701-XX-000-	Southern Park And Ride				ownership boundaries and desig
2.7(A)		DRW-100163	Site Clearance Plan	2			development
	<u>AS-</u>		Southern Park And Ride		12	2 January 2021	Reduction due to review of land
	<u>125</u>		Proposed Landscape				ownership boundaries and desig development
0.7(4)		SZC-SZ0701-XX-000-	Masterplan And Finished				a o roispinioni
2.7(A)	AS-	DRW-100164	Levels	2	12	2 January 2021	Reduction due to review of land
	125	C7C C7C704 VV 000	Southern Park And Ride Removal And		12	dandary 2021	ownership boundaries and desig
2.7(A)		SZC-SZ0701-XX-000- DRW-100165	Reinstatement Plan	2			development
()	AS-				12	2 January 2021	Reduction due to review of land
	<u>125</u>		Southern Park And Ride				ownership boundaries and desig development
		SZC-SZ0204-XX-000-	Highway Proposed General				development
2.7(A)	A C	DRW-100525	Arrangement Key Plan	2	4.0		Deduction due to reciprosition of land
	<u>AS-</u> 125				12	2 January 2021	Reduction due to review of land ownership boundaries and desig
	120						development
		SZC-SZ0204-XX-000-	Southern Park And Ride Highway Proposed General				
2.7(A)		DRW-100526	Arrangement - Sheet 1 of 3	2			
, ,	AS-				12	2 January 2021	Reduction due to review of land
	<u>125</u>						ownership boundaries and desig development
			Southern Park And Ride				dovelopment
2.7(4)		SZC-SZ0204-XX-000-	Highway Proposed General				
2.7(A)	AS-	DRW-100527	Arrangement - Sheet 2 of 3	2	12	2 January 2021	Reduction due to review of land
	125					,	ownership boundaries and desig
			Southern Park And Ride				development
		SZC-SZ0204-XX-000-	Highway Proposed General				
2.7(A)		DRW-100528	Arrangement - Sheet 3 of 3	2			
2.7 Southe	rn Park	and Ride not for appro	oval		Cum arra a la d	27 May 2000	
	APP-	Southern Park and Ride F	Plans	1	Superseded	27 May 2020	
2.7	037 AS-	Not For Approval			10	2 January 2021	Reduction due to review of land
	<u>126</u>	070 070400 000	Courth and Double of Divi		12	. January 2021	ownership boundaries and desig
2.7(A)		SZC-SZ0100-XX-000- DRW-100065	Southern Park and Ride Existing Site Plan	2			development
- (F3)	AS-	51111 100000	Zaloung one i lan		12	2 January 2021	Reduction due to review of land
	126	SZC-SZ0204-FP-000-	Southern Park and Ride			•	ownership boundaries and desig
2.7(A)		DRW-100053	Proposed Drainage Plan	2			development

Building better energy together





		Master	Document List - Submissions	Made to	the Planning	Inspectorate	
Document No.	PINS Ref.	Document Title		Versio n	Status	Submission Date	Changes to Plans (where applicable)
2.7(A)	<u>AS-</u> 126	SZC-SZ0204-FP-000- DRW-100107	Southern Park and Ride Proposed Lighting and CCTV Plan Key Plan	2	Otatao	12 January 2021	Reduction due to review of land ownership boundaries and design development
2.7(A)	<u>AS-</u> 126	SZC-SZ0204-FP-000- DRW-100011	Southern Park and Ride Proposed Lighting and CCTV Plan - Sheet 1 of 5	2		12 January 2021	Reduction due to review of land ownership boundaries and design development
2.7(A)	<u>AS-</u> 126	SZC-SZ0204-FP-000- DRW-100012	Southern Park and Ride Proposed Lighting and CCTV Plan - Sheet 2 of 5	2		12 January 2021	Reduction due to review of land ownership boundaries and design development
2.7(A)	<u>AS-</u> <u>126</u>	SZC-SZ0204-FP-000- DRW-100013	Southern Park and Ride Proposed Lighting and CCTV Plan - Sheet 3 of 5	2		12 January 2021	Reduction due to review of land ownership boundaries and design development
2.7(A)	<u>AS-</u> 126	SZC-SZ0204-FP-000- DRW-100054	Southern Park and Ride Proposed Lighting and CCTV Plan - Sheet 4 of 5	2		12 January 2021	Reduction due to review of land ownership boundaries and design development
2.7(A)	<u>AS-</u> 126	SZC-SZ0204-FP-000- DRW-100099	Southern Park and Ride Proposed Lighting and CCTV Plan - Sheet 5 of 5	2		12 January 2021	Reduction due to review of land ownership boundaries and design development
2.7(A)	<u>AS-</u> 126	SZC-SZ0204-FP-000- DRW-100108	Southern Park and Ride Proposed Signage Plan Key Plan	2		12 January 2021	Reduction due to review of land ownership boundaries and design development
2.7(A)	<u>AS-</u> <u>126</u>	SZC-SZ0204-FP-000- DRW-100078	Southern Park and Ride Proposed Signage Plan - Sheet 1 of 4	2		12 January 2021	Reduction due to review of land ownership boundaries and design development
2.7(A)	<u>AS-</u> <u>126</u>	SZC-SZ0204-FP-000- DRW-100079	Southern Park and Ride Proposed Signage Plan - Sheet 2 of 4	2		12 January 2021	Reduction due to review of land ownership boundaries and design development
2.7(A)	<u>AS-</u> 126	SZC-SZ0204-FP-000- DRW-100080	Southern Park and Ride Proposed Signage Plan - Sheet 3 of 4	2		12 January 2021	Reduction due to review of land ownership boundaries and design development
2.7(A)	<u>AS-</u> <u>126</u>	SZC-SZ0204-FP-000- DRW-100081	Southern Park and Ride Proposed Signage Plan - Sheet 4 of 4	2		12 January 2021	Reduction due to review of land ownership boundaries and design development
2.7(A)	<u>AS-</u> <u>126</u>	SZC-SZ0204-FP-000- DRW-100082	Southern Park and Ride Existing and Proposed Cross Sections - Sheet 1 of 4	2		12 January 2021	Reduction due to review of land ownership boundaries and design development
2.7(A)	<u>AS-</u> 126	SZC-SZ0204-FP-000- DRW-100083	Southern Park and Ride Existing and Proposed Cross Sections - Sheet 2 of 4	2		12 January 2021	Reduction due to review of land ownership boundaries and design development
2.7(A)	<u>AS-</u> <u>126</u>	SZC-SZ0204-FP-000- DRW-100084	Southern Park and Ride Existing and Proposed Cross Sections - Sheet 3 of	2		12 January 2021	Reduction due to review of land ownership boundaries and design development
2.7(A)	<u>AS-</u> 126	SZC-SZ0204-FP-000- DRW-100085	Southern Park and Ride Existing and Proposed Cross Sections - Sheet 4 of	2		12 January 2021	Reduction due to review of land ownership boundaries and design development
2.7(A)	<u>AS-</u> 126	SZC-SZ0204-FP-000- DRW-100051	Southern Park and Ride Proposed Site Points of Connection	2		12 January 2021	Reduction due to review of land ownership boundaries and designed development
2.7(A)	<u>AS-</u> 126	SZC-SZ0204-XX-000- DRW-100449	Southern Park And Ride Existing Utilities Layout	2		12 January 2021	Reduction due to review of land ownership boundaries and design development

Building better energy together



NOT PROTECTIVELY MARKED

		Master I	Document List - Submissions	Made to	the Planning In	spectorate	
Document No.	PINS Ref.	Document Title		Versio n	Status	Submission Date	Changes to Plans (where applicable)
Nor	APP-	Document Hile			Otatus	27 May 2020	
2.7(A)	037	SZC-SZ0204-FP-000- DRW-100015	Southern Park and Ride Proposed Amenity / Welfare Building	1			No change
	<u>APP-</u> 037	SZC-SZ0204-FP-000-	Southern Park and Ride			27 May 2020	
2.7(A)	4.00	DRW-100014	Proposed Security Building	1		07.14	No change
2.7(A)	<u>APP-</u> <u>037</u>	SZC-SZ0204-FP-000- DRW-100071	Southern Park and Ride Proposed Security Booth	1		27 May 2020	No change
	<u>APP-</u> 037	SZC-SZ0204-FP-000-	Southern Park and Ride Proposed Postal			27 May 2020	
2.7(A)	APP-	DRW-100075	Consolidation Building	1		27 May 2020	No change
2.7(A)	037	SZC-SZ0204-FP-000- DRW-100074	Southern Park and Ride Proposed Smoking Shelter	1		27 May 2020	No change
	<u>APP-</u> 037	SZC-SZ0204-FP-000-	Southern Park and Ride			27 May 2020	
2.7(A)	APP-	DRW-100072 SZC-SZ0204-FP-000-	Proposed Cycle Shelter Southern Park and Ride	1		27 May 2020	No change
2.7(A)	037	DRW-100073	Proposed Bus Shelter	1	4,		No change Reduction due to review of land
2.7(A)	<u>AS-</u> <u>126</u>	SZC-SZ0204-XX-000- DRW-100028	Southern Park And Ride Proposed Road Signage Plan - Key Plan	2	12	2 January 2021	ownership boundaries and desidevelopment
2.7(A)	<u>AS-</u> 126	SZC-SZ0204-XX-000- DRW-100029	Southern Park And Ride Proposed Road Signage Plan - Sheet 1 of 2	2	12	2 January 2021	Reduction due to review of land ownership boundaries and des development
2.7(A)	<u>AS-</u> <u>126</u>	SZC-SZ0204-XX-000- DRW-100030	Southern Park And Ride Proposed Road Signage Plan - Sheet 2 of 2	2	12	2 January 2021	Reduction due to review of land ownership boundaries and des development
2.8 Two Vi	llage By	ypass Plans for approva	ĺ				
2.8	<u>APP-</u> 038	Two Village Bypass Plans For Approval		1	Superseded	27 May 2020	
2.8(A)	<u>AS-</u> 128	Two Village Bypass Plans For Approval		2	Superseded	12 January 2021	
2.8(B)	<u>REP</u> 4-003	SZC-SZ0204-XX-000- DRW-100038	Two Village Bypass Proposed General Arrangement And Profiles - Sheet 1 of 2	2	12	2 January 2021	Increased Order Limits due to design changes, additional indicative western construction compound and changes to key.
2.8(B)	REP 4-003	SZC-SZ0204-XX-000- DRW-100522	Two Village Bypass Proposed General Arrangement And Profiles - Sheet 2 of 2	2	12	2 January 2021	Increased Order Limits due to design changes, additional indicative western construction compound and changes to key
	REP 4-003	SZC-SZ0204-XX-000-	Two Village Bypass A12/A1094 Eastern Roundabout Proposed		12	2 January 2021	Change to key ('Indicative
2.8(B)	REP 4-003	DRW-100039 SZC-SZ0204-XX-000-	General Arrangement Two Village Bypass A12 Western Roundabout Proposed General	2	12 January 2021		Construction Compound Areas
2.8(B)	REP 4-003	DRW-100040	Arrangement Two Village Bypass A12/A1094 Eastern	2	27 May 2020		Changes to key
2.8(B)	REP	SZC-SZ0204-XX-000- DRW-100450	Roundabout Proposed Profiles Two Village Bypass A12	1		27 May 2020	No change
2.8(B)	4-003	SZC-SZ0204-XX-000- DRW-100451	Western Roundabout Proposed Profiles	1		27 IVIAY 2020	No change
2.8(B)	<u>REP</u> <u>4-003</u>	SZC-SZ0204-XX-000- DRW-100452	Two Village Bypass Proposed Staggered Junction Plan And Profiles	2	12	2 January 2021	Increased order limits due to design changes and changes t key.
2.8(B)	<u>REP</u> <u>4-003</u>	SZC-SZ0204-XX-000- DRW-100293	River Alde Overbridge Proposed General Arrangement And Elevation	1		27 May 2020	No change



NOT PROTECTIVELY MARKED

		Master E	Document List - Submissions	Made to	the Planning In	spectorate	
Document No.	PINS Ref.	Document Title		Versio n	Status	Submission Date	Changes to Plans (where applicable)
110.	REP	Document Title	Foxburrow Wood		Otatus	27 May 2020	
	4-003	070 070004 107 000	Footbridge Proposed				
2.8(B)		SZC-SZ0204-XX-000- DRW-100290	General Arrangement And Elevation	1			No change
2.0(D)	REP	D1(VV-100230	Licvation				Increased order limits due to
	4-003		Two Village Bypass				design changes, addition of
		670 670704 VV 000	Proposed Landscape				indicative floodplain grassland
2.8(B)		SZC-SZ0701-XX-000- DRW-100166	Masterplan And Finished Levels - Sheet 1 of 2	2	13	2 January 2021	mitigation area and changes to key.
2.0(B)	REP	BIW 100100	Two Village Bypass		12 January 2021		y -
	<u>4-003</u>	C7C C70704 VV 000	Proposed Landscape				Increased order limits due to
2.8(B)		SZC-SZ0701-XX-000- DRW-100167	Masterplan And Finished Levels - Sheet 2 of 2	2			design changes and changes to key.
2.0(D)	REP	BIW 100107	Two Village Bypass Site		12	2 January 2021	Increased order limits due to
	<u>4-003</u>	SZC-SZ0701-XX-000-	Clearance Plan - Sheet 1 of				design changes and changes to
2.8(B)		DRW-100168	2	2			key.
	REP 4-003	SZC-SZ0701-XX-000-	Two Village Bypass Site Clearance Plan - Sheet 2 of			1 July 2021	Retention of 8m hedgerow to the
0.0(D)	4-003						south of the existing path at
2.8(B)	llago Pr	DRW-100169	2	3			Farnham Hall
2.0 IWO VII		ypass plans not for appr	Ovai	1	Superseded	27 May 2020	
2.8	<u>APP-</u> 039	Two Village Bypass Plans Not For Approval		·	0.00000		
	AS-	Two Village Bypass Plans		<u>2</u>	Superseded	12 January	
2.8(A)	<u>129</u>	Not For Approval				2021	
		Two Village Bypass Plans				23 July 2021	
2.8(B)		Not For Approval		<u>3</u>			
2.8(ABC)		SZC-SZ0100-XX-DRW-	Existing Site Plan - Sheet 1			23 July 2021	Increased order limits due to
<u>Ch</u>		100092	of 2	<u>23</u>		02 July 2024	design changes
2.8(C Ch2.8(BA)		SZC-SZ0100-XX-DRW-	Existing Site Plan - Sheet 2	22		23 July 2021	Increased order limits due to
2.8(C		100093	of 2	2 3		23 July 2021	design changes
<u>Ch2.8(AB)</u>		SZC-SZ0204-XX-000- DRW-100443	Two Village Bypass Cross Sections	2 3		<u> </u>	Increased order limits due to design changes
2.8(C			Foxburrow Wood	_		27 May 2020	
<u>Ch2.8(AB)</u>		SZC-SZ0204-XX-000-	Footbridge Key Plan For				
		DRW-100291	Cross Sections	1			No Change
2.8(C			Foxburrow Wood			27 May 2020	
<u>Ch2.8(AB)</u>		SZC-SZ0204-XX-000-	Footbridge Proposed Cross				
2.8(C		DRW-100292	Sections	1		27 May 2020	No Change
<u>2.8(AB)</u>		070 070004 104 000				27 Way 2020	
		SZC-SZ0204-XX-000- DRW-100294	River Alde Overbridge Key Plan For Cross Sections	1			No Change
2.8(C		D1(1/ 100201	T MITT OF OTOGO COSMOTIO			27 May 2020	The Shange
<u>Ch2.8(AB)</u>		SZC-SZ0204-XX-000-	River Alde Overbridge				
		DRW-100295	Proposed Cross Sections	1			No Change
2.8(C						27 May 2020	
<u>Ch2.8(AB)</u>		SZC-SZ0204-XX-000-	Two Village Bypass Existing				Increased order limits due to
2.9/0		DRW-100453	Utilities Plan Key Plan	2		27 May 2000	design changes
2.8(C Ch2.8(AB)						27 May 2020	
		SZC-SZ0204-XX-000- DRW-100454	Two Village Bypass Existing Utilities Plan Sheet 1 of 4	2			Increased order limits due to design changes
2.8(C		DI (17-100404	Junited Flatt Offeet 1 014			27 May 2020	dosign changes
<u>Ch2.8(AB)</u>		SZC-SZ0204-XX-000-	Two Village Bypass Existing			·	Increased order limits due to
		DRW-100455	Utilities Plan Sheet 2 of 4	2			design changes
2.8(C						27 May 2020	
<u>Ch2.8(AB)</u>		SZC-SZ0204-XX-000-	Two Village Bypass Existing				Increased order limits due to
0.0/0		DRW-100456	Utilities Plan Sheet 3 of 4	2) January 0004	design changes
2.8(C Ch2.8(AB)					12	2 January 2021	
		SZC-SZ0204-XX-000-	Two Village Bypass Existing Utilities Plan Sheet 4 of 4	2			Increased order limits due to
2.8(C		DRW-100523		2	12	2 January 2021	design changes
<u>Ch2.8(AB)</u>		SZC-SZ0204-XX-000-	Two Village Bypass Proposed Drainage Plan			, === .	Increased order limits due to
		DRW-100444	Sheet 1 of 2	2			design changes
		1 7 7 1 1 1		_			J


edfenergy.com

Building better energy together



NOT PROTECTIVELY MARKED

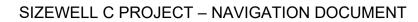
		Master	Document List - Submissions	Made to	the Planning In	snectorate	
Document No.	PINS Ref.	Document Title	Doddinent List - Gubinissions	Versio n	Status	Submission Date	Changes to Plans (where applicable)
2.8(C Ch2.8(AB)		SZC-SZ0204-XX-000- DRW-100445	Two Village Bypass Proposed Drainage Plan Sheet 2 of 2	2		2 January 2021	Increased order limits due to design changes
2.8(C Ch2.8(AB)		SZC-SZ0204-XX-000- DRW-100447	Two Village Bypass A12/A1094 Western Roundabout Proposed Street Lighting Plan	2	12 January 2021		Addition of indicative western construction compound and changes to key.
2.8(C Ch2.8(AB)		SZC-SZ0204-XX-000- DRW-100446	Two Village Bypass A12/A1094 Eastern Roundabout Proposed Street Lighting Plan	2	12 January 2021		Changes to key
2 0 Vavrtana	d Davis				avedebavi Di		,
2.9 Yoxford	Round	dabout and Other Highy	vay Improvement Plans - Yo	oxfora R 1	Superseded	ans for approverse 27 May 2020	vai
2.9	<u>APP-</u> 040	Yoxford Roundabout and (Plans - Yoxford Roundabo	Other Highway Improvement out Plans For Approval			,	
				2	Superseded		
2.9(A)	<u>AS-</u> 132	Yoxford Roundabout and Plans - Yoxford Roundabo	Other Highway Improvement out Plans For Approval			12 January 2021	Mi a la fina da ila Colla
2.9(B)	REP 2-012	SZC-SZ0204-XX-000- DRW-100019	Yoxford Roundabout Proposed General Arrangement	2	15	2 January 2021	Minor reduction to the Order Limits due to a mapping/boundary discrepancy
2.5(D)	REP	SZC-SZ0204-XX-000-	Yoxford Roundabout		12	L daridary 2021	
2.9(B)	2-012 REP	DRW-100020	Proposed Longsections	1		27 May 2020 2 June 2021	n/a Updated to correct an error. It
2.9(B)	2-012	SZC-SZ0701-XX-000- DRW-100179	Yoxford Roundabout Proposed Landscape Masterplan And Finished Levels	3		2004	was previously incorrectly not showing the existing highway to the south of the new roundabout (the hatched area just north of the protected flora) as being converted to use by nonmotorised users.
2.9(B)	<u>REP</u> 2-012	SZC-SZ0701-XX-000- DRW-100178	Yoxford Roundabout Site Clearance Plan	2	12	2 January 2021	Minor reduction to the Order Limits due to a mapping/boundary discrepancy
	Roun		vay Improvement Plans - Yo		oundabout Pla	ans not for ap	proval
2.9(A)	AS- 134	SZC-SZ0100-XX-000- DRW-100067	Existing Site Plan	2	12	2 January 2021	Minor reduction to the Order Limits due to a mapping/boundary discrepancy
2.9(A)	<u>APP-</u> 041	SZC-SZ0204-XX-000- DRW-100021	Yoxford Roundabout Proposed Cross Sections	1		27 May 2020	n/a
2.9(A)	AS- 134	SZC-SZ0204-XX-000- DRW-100280	Yoxford Roundabout Proposed Drainage Plan	2	12	27 May 2020 2 January 2021	Minor reduction to the Order Limits due to a mapping/boundary discrepancy
2.9(A)	<u>AS-</u> 134	SZC-SZ0204-XX-000- DRW-100470	Yoxford Roundabout Proposed Street Lighting Plan	2	12 January 2021		Minor reduction to the Order Limits due to a mapping/boundary discrepancy
2.9(A)	<u>AS-</u> <u>134</u>	SZC-SZ0204-XX-000- DRW-100283	Yoxford Roundabout Existing Utilities Layout And Diversions	2	12	2 January 2021	Minor reduction to the Order Limits due to a mapping/boundary discrepancy
2.9 Yoxford	Round	dabout and Other Highv	vay Improvements Plans - A	A12/A144	Junction Sou	uth of Bramfie	eld Plan for approval
2.9	<u>APP-</u> 042	SZC-SZ0204-XX-000- DRW-100052	A12 / A144 Junction South of Bramfield Proposed General Arrangement	1		27 May 2020	
2.9 Yoxford		dabout and Other Highv	vay Improvements Plans - A	A12/A144	Junction Sou		eld Plans not for approval
2.9	<u>APP-</u> 043	SZC-SZ0100-XX-000- DRW-100071	A12 / A144 Junction South of Bramfield Existing Site Plan	1		27 May 2020	No change





		Master I	Document List - Submissions	Made to	the Planning In	spectorate	
Document No.	PINS Ref.	Document Title		Versio n	Status	Submission Date	Changes to Plans (where applicable)
	APP-					27 May 2020	
2.9	043	SZC-SZ0204-XX-000- DRW-100460	A12 / A144junction South of Bramfield Proposed Drainage Plan	1			No change
2.9	<u>APP-</u> 043	SZC-SZ0204-XX-000- DRW-100420	A12 / A144 Junction South of Bramfield Existing Utilities Plan	1		27 May 2020	No change
	d Roun		ay Improvement Plans - A	1094/B10	69 Junction S	South of Knod	
2.9	<u>APP-</u> 044		Other Highway Improvement	1	Superseded	27 May 2020	
2.0	AS-	Traile Fer Apprevar			12	2 January 2021	
2.9(A)	133	SZC-SZ0204-XX-000- DRW-100115	A1094 / B1069 Junction South of Knodishall Proposed General Arrangement - Sheet 1 of 2	2			Minor reduction to the Order Limits due to a mapping/bounda discrepancy
	<u>AS-</u> 133				12	2 January 2021	
2.9(A)	133	SZC-SZ0204-XX-000- DRW-100049	A1094 / B1069 Junction South of Knodishall Proposed General Arrangement - Sheet 2 of 2	2			Minor reduction to the Order Limits due to a mapping/bounda discrepancy
2.9 Yoxford	d Roun						dishall Plan not for approval
2.9	<u>APP-</u> 045	Plans	Other Highway Improvements Outh of Knodishall Plan Not	1	Superseded	27 May 2020	
2.9(A)	<u>AS-</u> 131	SZC-SZ0100-XX-000- DRW-100069	A1094/B1069 Junction South of Knodishall Existing Site Plan	2	12	2 January 2021	Minor reduction to the Order Limits due to a mapping/bounda discrepancy
	d Roun	dabout and Other Highw	ay Improvement Plans -A1				
2.9	<u>APP-</u> 046	Yoxford Roundabout and C Plans - A12/B1119 Junctio For Approval	Other Highway Improvement n at Saxmundham Plans	1	Superseded	27 May 2020	
2.9(A)	<u>AS-</u> 135	SZC-SZ0204-XX-000- DRW-100054	A12 / B1119 Junction at Saxmundham Proposed General Arrangement	2	12	2 January 2021	Minor reduction to the Order Limits due to a mapping/bounda discrepancy
2.9 Yoxford	d Roun		ay Improvement Plans - A	12/B1119			Plans not for approval
2.9	<u>APP-</u> 047	Yoxford Roundabout and C Plans - A12/B1119 Junction at Sax Not For Approval	Other Highway Improvement	1	Superseded	27 May 2020	
2.9(A)	<u>AS-</u> <u>130</u>	SZC-SZ0100-XX-000- DRW-100072	A12 / B1119 Junction at Saxmundham Existing Site Plan	2	12	2 January 2021	Minor reduction to the Order Limits due to a mapping/bounda discrepancy
2.9(A)	<u>AS-</u> <u>130</u>	SZC-SZ0204-XX-000- DRW-100459	A12 / B1119 Junction at Saxmundham Proposed Drainage Plan	2	12	2 January 2021	Minor reduction to the Order Limits due to a mapping/bounda discrepancy
2.9(A)	<u>AS-</u> 130	SZC-SZ0204-XX-000- DRW-100421	A12 / B1119 Junction at Saxmundham Existing Utilities Plan	2	1:	2 January 2021	Minor reduction to the Order Limits due to a mapping/bounda discrepancy
2.10 Sizew	ell Link	Road Plans - Part 1 of 3	Plans for approval				
				1	Superseded	27 May 2020	
2.10	<u>APP-</u> 048	Sizewell Link Road Plans - For Approval	Part 1 of 3 Plans				
2.10	AS- 136				12 January 202	21	Changes to the Order Limits to accommodate updates to drainage design assumptions, highway design development ar
		SZC-SZ0204-XX-000- DRW-100055	Sizewell Link Road - Key Plan	2			in response to topographic surv information.

Building better energy together





		Master	Document List - Submissions	Mado to	the Planning Inspectorate	
Document No.	PINS Ref.	Document Title	Document List - Submissions	Versio	Submission Status Date	Changes to Plans (where applicable)
	AS- 136	SZC-SZ0204-XX-000-	Sizewell Link Road Proposed General Arrangement And Profiles - Sheet 1 of 5		12 January 2021	Changes to the Order Limits to accommodate updates to drainage design assumptions, highway design development and in response to topographic survey information.
2.10(A)	<u>AS-</u> 136	DRW-100056	Sneet 1 of 5	2	12 January 2021	Changes to the Order Limits to accommodate updates to
2.10(A)		SZC-SZ0204-XX-000- DRW-100057	Sizewell Link Road Proposed General Arrangement And Profiles - Sheet 2 of 5	2		drainage design assumptions, highway design development and in response to topographic survey information.
2.10(A)	<u>AS-</u> 136	SZC-SZ0204-XX-000- DRW-100058	Sizewell Link Road Proposed General Arrangement And Profiles - Sheet 3 of 5	2	12 January 2021	Changes to the Order Limits to accommodate updates to drainage design assumptions, highway design development and in response to topographic survey information.
2.10(A)	AS- 136	SZC-SZ0204-XX-000- DRW-100059	Sizewell Link Road Proposed General Arrangement And Profiles - Sheet 4 of 5	2	12 January 2021	Changes to the Order Limits to accommodate updates to drainage design assumptions, highway design development and in response to topographic survey information.
2.10(A)	<u>AS-</u> <u>136</u>	SZ0204-XX-000-DRW- 100060	Sizewell Link Road Proposed General Arrangement And Profiles - Sheet 5 of 5	2	12 January 2021	Changes to the Order Limits to accommodate updates to drainage design assumptions, highway design development and in response to topographic survey information.
	ell Link	Road Plans - Part 2 of 3				Information.
2.10	<u>APP-</u> 049	Sizewell Link Road Plans	- Part 2 of 3 Plans	1	Superseded 27 May 2020	
2.10(A)	AS- 137	SZC-SZ0204-XX-000- DRW-100064	Sizewell Link Road A12 Junction Proposed General Arrangement	2	12 January 2021	Changes to the Order Limits to accommodate updates to drainage design assumptions, highway design development and in response to topographic survey information.
2.10(A)	<u>AS-</u> <u>137</u>	SZC-SZ0204-XX-000- DRW-100066	Sizewell Link Road B1122 / B1125 Junction Proposed General Arrangement	2	12 January 2021	Changes to the Order Limits to accommodate updates to drainage design assumptions, highway design development and in response to topographic survey information.
2.10(A)	<u>AS-</u> <u>137</u>	SZC-SZ0204-XX-000- DRW-100067	Sizewell Link Road B1122 / Theberton Junction Proposed General Arrangement	2	12 January 2021	Changes to the Order Limits to accommodate updates to drainage design assumptions, highway design development and in response to topographic survey information.
2.10(A)	AS- 137	SZC-SZ0204-XX-000- DRW-100141	Sizewell Link Road Moat Road Junction Proposed General Arrangement	2	12 January 2021	Changes to the Order Limits to accommodate updates to drainage design assumptions, highway design development and in response to topographic survey information.
2.10(A)	<u>AS-</u> 137	SZC-SZ0204-XX-000- DRW-100140	Sizewell Link Road Hawthorn Road Junction Proposed General Arrangement	2	12 January 2021	Changes to the Order Limits to accommodate updates to drainage design assumptions, highway design development and in response to topographic survey information.
	<u>AS-</u> <u>137</u>	SZC-SZ0204-XX-000-	Sizewell Link Road Fordley Road Junction Proposed		12 January 2021	Changes to the Order Limits to accommodate updates to drainage design assumptions, highway design development and in response to topographic survey
2.10(A)		DRW-100137	General Arrangement	2		information.

Building better energy together



NOT PROTECTIVELY MARKED

		Master	Document List - Submissions	Made to	the Planning Ir	spectorate	
Document No.	PINS Ref.	Document Title		Versio	Status	Submission Date	Changes to Plans (where applicable)
2.10(A)	AS- 137	SZC-SZ0204-XX-000- DRW-100138	Sizewell Link Road Trust Farm Staggered Junction Proposed General Arrangement	n 2	12 January 20		Changes to the Order Limits to accommodate updates to drainage design assumptions, highway design development and in response to topographic survey information.
2.10(A)	AS- 137	SZC-SZ0204-XX-000- DRW-100065	Sizewell Link Road Middleton Moor Junction Proposed General Arrangement	2	12 January 20	21	Changes to the Order Limits to accommodate updates to drainage design assumptions, highway design development and in response to topographic surve information.
2.10(A)	<u>AS-</u> <u>137</u>	SZC-SZ0204-XX-000- DRW-100139	Sizewell Link Road Pretty Road Junction Proposed General Arrangement	3	12 January 20	21	Changes to the Order Limits to accommodate updates to drainage design assumptions, highway design development and in response to topographic surve information.
2.10(A)	<u>AS-</u> 137	SZC-SZ0204-XX-000- DRW-100296	East Suffolk Line Bridge Proposed General Arrangement And Elevation	2	12 January 20	21	
2.10(A)	APP- 049	SZC-SZ0204-XX-000- DRW-100299	Pretty Road Footbridge Proposed General Arrangement And Elevation	1	27 May 2020		No change
2.10 Sizew	ell Link	Road Plans - Part 3 of	3 Plans for approval	1	Superseded	27 May 2020	
	APP-	Sizewell Link Road Plans	- Part 3 of 3 Plans		Cuperscucu	21 May 2020	
2.10	050 AS-	For Approval			12 January 20	<u> </u> 21	Changes to the Order Limits to
2.10(A)	138	SZC-SZ0701-XX-000- DRW-100147	Sizewell Link Road Proposed Landscape Masterplan And Finished Levels - Key Plan	2			accommodate updates to drainage design assumptions, highway design development and in response to topographic surveinformation.
2.10(A)	<u>AS-</u> 138	SZC-SZ0701-XX-000- DRW-100170	Sizewell Link Road Proposed Landscape Masterplan And Finished Levels - Sheet 1 of 4	2	12 January 20	21	Changes to the Order Limits to accommodate updates to drainage design assumptions, highway design development and in response to topographic surveinformation.
	<u>AS-</u> 138	SZC-SZ0701-XX-000- DRW-100171	Sizewell Link Road Proposed Landscape Masterplan And Finished Levels - Sheet 2 of 4	2	12 January 20	21	Changes to the Order Limits to accommodate updates to drainage design assumptions, highway design development an in response to topographic surve
2.10(A)	AS- 138	SZC-SZ0701-XX-000-	Sizewell Link Road Proposed Landscape Masterplan And Finished	2	12 January 20	21	information. Changes to the Order Limits to accommodate updates to drainage design assumptions, highway design development and in response to topographic survei
2.10(A)	<u>AS-</u> 138	DRW-100172	Levels - Sheet 3 of 4 Sizewell Link Road	2	12 January 20	21	information. Changes to the Order Limits to accommodate updates to drainage design assumptions,
2.10(A)	AS-	SZC-SZ0701-XX-000- DRW-100173	Proposed Landscape Masterplan And Finished Levels - Sheet 4 of 4	2	12 January 20	21	highway design development an in response to topographic surve information. Changes to the Order Limits to
	<u>138</u>	SZC-SZ0701-XX-000-	Sizewell Link Road Site		12 January 20	<u>~ 1</u>	accommodate updates to drainage design assumptions, highway design development an in response to topographic surve
2.10(A)		DRW-100146	Clearance Plan - Key Plan	2			information.

Building better energy together



NOT PROTECTIVELY MARKED

		Master	Document List - Submissions	Made to	the Planning Inspectorate	
Document	PINS	Master	Dodning Elst Gubillissions	Versio	Submission	Changes to Plans (where applicable)
No.	Ref.	Document Title		n	Status Date	applicable)
2.10(A)	<u>AS-</u> <u>138</u>	SZC-SZ0701-XX-000- DRW-100174	Sizewell Link Road Site Clearance Plan Sheet 1 of 4	2	12 January 2021	Changes to the Order Limits to accommodate updates to drainage design assumptions, highway design development and in response to topographic survey information.
2.10(A)	AS-	DIXW-100174	Olcarance Fian Once: 1 of 4		12 January 2021	Changes to the Order Limits to
2.10(A)	138	SZC-SZ0701-XX-000- DRW-100175	Sizewell Link Road Site Clearance Plan Sheet 2 of 4	2		accommodate updates to drainage design assumptions, highway design development and in response to topographic survey information.
2.10(A)	<u>AS-</u> <u>138</u>	SZC-SZ0701-XX-000- DRW-100176	Sizewell Link Road Site Clearance Plan Sheet 3 of 4	2	12 January 2021	Changes to the Order Limits to accommodate updates to drainage design assumptions, highway design development and in response to topographic survey information.
2(//		2		_	12 January 2021	Changes to the Order Limits to
2.10(A)	AS- 138	SZC-SZ0701-XX-000- DRW-100177	Sizewell Link Road Site Clearance Plan Sheet 4 of 4	2	,	accommodate updates to drainage design assumptions, highway design development and in response to topographic survey information.
2.10 Sizew	en Link	Road - Part 1 of 2 Plan	S not for approval	1	Superseded 27 May 2020	
2.10	<u>APP-</u> 051	Sizewell Link Road - Part Not For Approval	1 of 2 Plans	,		
	AS-				12 January 2021	Changes to the Order Limits to
2.10(A)	139 AS- 139	SZC-SZ0100-XX-000- DRW-100103	Sizewell Link Road Existing Site Plan - Key Plan Sizewell Link Road Existing	2	12 January 2021	accommodate updates to drainage design assumptions, highway design development and in response to topographic survey information. Changes to the Order Limits to accommodate updates to drainage design assumptions, highway design development and in response to topographic survey
2.10(A)		DRW-100074	Site Plan - Sheet 1 of 3	2		information.
2.10(A)	<u>AS-</u> 139	SZC-SZ0100-XX-000- DRW-100075	Sizewell Link Road Existing Site Plan - Sheet 2 of 3	2	12 January 2021	Changes to the Order Limits to accommodate updates to drainage design assumptions, highway design development and in response to topographic survey information.
2.10(A)	AS- 139	SZC-SZ0100-XX-000- DRW-100076	Sizewell Link Road Existing Site Plan - Sheet 3 of 3	2	12 January 2021	Changes to the Order Limits to accommodate updates to drainage design assumptions, highway design development and in response to topographic survey information.
2.10(A)	<u>AS-</u> 139	SZC-SZ0204-XX-000- DRW-100285	Sizewell Link Road Cross Sections	2	12 January 2021	Changes to the Order Limits to accommodate updates to drainage design assumptions, highway design development and in response to topographic survey information.
	APP-				27 May 2020	
2.10(A)	<u>051</u>	SZC-SZ0204-XX-000- DRW-100439	Pretty Road Footbridge Key Plan For Cross Sections	1		No change
2.10(A)	<u>APP-</u> 051	SZC-SZ0204-XX-000- DRW-100442	Pretty Road Footbridge Proposed Cross Sections	1	27 May 2020	No change
2.10(A)	<u>APP-</u> <u>051</u>	SZC-SZ0204-XX-000- DRW-100297	East Suffolk Line Bridge Key Plan For Cross Sections	1	27 May 2020	No change

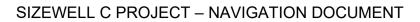
Building better energy together





		Master	Document List - Submissions	Made to	the Planning In	spectorate	
Decument	DINIC	Master	Document List - Gabinissions				Changes to Plans (where
Document No.	PINS Ref.	Document Title		Versio n	Status	Submission Date	applicable)
	APP-				27 May 2020		
	<u>051</u>	SZC-SZ0204-XX-000-	East Suffolk Line Bridge				
2.10(A)	AS-	DRW-100298	Proposed Cross Sections	1	12 January 202	24	No change Changes to the Order Limits to
	139				12 January 202	21	accommodate updates to
							drainage design assumptions,
		SZC-SZ0204-XX-000-	Sizewell Link Road Existing				highway design development and in response to topographic survey
2.10(A)		DRW-100425	Utilities Plan - Key Plan	2			information.
	<u>AS-</u> 139				12 January 202	21	Changes to the Order Limits to
	139						accommodate updates to drainage design assumptions,
							highway design development and
2.10(A)		SZC-SZ0204-XX-000- DRW-100426	Sizewell Link Road Existing Utilities Plan - Sheet 1 of 6	2			in response to topographic survey information.
2.10(A)	AS-	D1(VV-100420	Offices Figure - Offices Figure		12 January 202	21	Changes to the Order Limits to
	<u>139</u>						accommodate updates to
							drainage design assumptions, highway design development and
		SZC-SZ0204-XX-000-	Sizewell Link Road Existing				in response to topographic survey
2.10(A)	AS-	DRW-100427	Utilities Plan - Sheet 2 of 6	2	12 January 202	24	information. Changes to the Order Limits to
	139				12 January 202	21	accommodate updates to
							drainage design assumptions,
		SZC-SZ0204-XX-000-	Sizewell Link Road Existing				highway design development and in response to topographic survey
2.10(A)		DRW-100428	Utilities Plan - Sheet 3 of 6	2			information.
	<u>AS-</u>				12 January 202	21	Changes to the Order Limits to
	<u>139</u>						accommodate updates to drainage design assumptions,
							highway design development and
2.10(A)		SZC-SZ0204-XX-000- DRW-100429	Sizewell Link Road Existing Utilities Plan - Sheet 4 of 6	2			in response to topographic survey information.
2.10(A)	AS-	DRVV-100429	Othlities Platt - Stieet 4 of 6		12 January 202	21	Changes to the Order Limits to
	<u>139</u>						accommodate updates to
							drainage design assumptions, highway design development and
		SZC-SZ0204-XX-000-	Sizewell Link Road Existing				in response to topographic survey
2.10(A)	AS-	DRW-100430	Utilities Plan - Sheet 5 of 6	2	12 January 202	21	information. Changes to the Order Limits to
	139				12 January 202	21	accommodate updates to
							drainage design assumptions,
		SZC-SZ0204-XX-000-	Sizewell Link Road Existing				highway design development and in response to topographic survey
2.10(A)		DRW-100431	Utilities Plan - Sheet 6 of 6	2			information.
2.10 Sizew	ell Link	Road Not For Approva	al – Part 2				
				1	Superseded	27 May 2020	
	APP-	 Sizewell Link Road - Part	2 of 2 Plans				
2.10	052	Not For Approval	2012114113				
	AS-				12 January 202	21	Changes to the Order Limits to
	<u>140</u>						accommodate updates to drainage design assumptions,
			Sizewell Link Road				highway design development and
2.10(A)		SZC-SZ0204-XX-000- DRW-100440	Proposed Drainage Plan - Key Plan	2			in response to topographic survey information.
2.10(M)	AS-	DIXVV-100440	1.Gy Fian		12 January 202	21	Changes to the Order Limits to
	<u>140</u>						accommodate updates to
			Sizewell Link Road				drainage design assumptions, highway design development and
		SZC-SZ0204-XX-000-	Proposed Drainage Plan -				in response to topographic survey
2.10(A)	۸۵	DRW-100432	Sheet 1 of 5	2	12 January 202	21	information. Changes to the Order Limits to
	<u>AS-</u> 140				12 January 202	۷ ۱	accommodate updates to
							drainage design assumptions,
		SZC-SZ0204-XX-000-	Sizewell Link Road Proposed Drainage Plan -				highway design development and in response to topographic survey


Building better energy together





		Mastor C	Oocument List - Submissions	Made to	the Planning In	spoctorato	
	DUV	Waster L	ocument List - Submissions		the Planning in		Changes to Plans (where
Document No.	PINS Ref.	Document Title		Versio n	Status	Submission Date	applicable)
2.10(A)	<u>AS-</u> 140	SZC-SZ0204-XX-000- DRW-100434	Sizewell Link Road Proposed Drainage Plan - Sheet 3 of 5	2	12 January 20		Changes to the Order Limits to accommodate updates to drainage design assumptions, highway design development and in response to topographic survey information.
. ,	<u>AS-</u> 140	SZC-SZ0204-XX-000-	Sizewell Link Road Proposed Drainage Plan -		12 January 20:	21	Changes to the Order Limits to accommodate updates to drainage design assumptions, highway design development and in response to topographic survey information.
2.10(A)	<u>AS-</u> 140	DRW-100435 SZC-SZ0204-XX-000-	Sheet 4 of 5 Sizewell Link Road Proposed Drainage Plan -	2	12 January 20	21	Changes to the Order Limits to accommodate updates to drainage design assumptions, highway design development and in response to topographic survey
2.10(A)		DRW-100436	Sheet 5 of 5	2			information.
2.10(A)	<u>AS-</u> 140	SZC-SZ0204-XX-000- DRW-100437	Sizewell Link Road Middleton Moor Roundabout Proposed Street Lighting Plan	2	12 January 20		Changes to the Order Limits to accommodate updates to drainage design assumptions, highway design development and in response to topographic survey information.
2.10(A)	<u>AS-</u> 140	SZC-SZ0204-XX-000- DRW-100438	Sizewell Link Road Western Roundabout Proposed Street Lighting Plan	2	12 January 20	21	Changes to the Order Limits to accommodate updates to drainage design assumptions, highway design development and in response to topographic survey information.
2.11 Freigh	nt Mana	gement Facility Plans fo	r approval				
	APP-		Freight Management			27 May 2020	
2.11	053	SZC-SZ0204-FP-000- DRW-100034	Facility Proposed Parameter Plan	1			No change
2.11	<u>APP-</u> 053	SZC-SZ0204-FP-000- DRW-100026	Freight Management Facility Proposed General Arrangement	1		27 May 2020	No change
2.11	<u>APP-</u> <u>053</u>	SZC-SZ0701-XX-000- DRW-100180	Freight Management Facility Site Clearance Plan	1		27 May 2020	No change
	<u>APP-</u> 053	SZC-SZ0701-XX-000-	Freight Management Facility Proposed Landscape Masterplan And			27 May 2020	
2.11	٨٥٥	DRW-100181	Finished Levels	1		27 May 2020	No change
2.11	<u>APP-</u> <u>053</u>	SZC-SZ0701-XX-000- DRW-100182	Freight Management Facility Removal And Reinstatement Plan	1		21 Iviay 2020	No change
	nt Mana	gement Facility Plans No					
2.11	<u>APP-</u> 054	SZC-SZ0100-XX-000- DRW-100064	Freight Management Facility Existing Site Plan	1		27 May 2020	No change
2.11	<u>APP-</u> 054	SZC-SZ0100-XX-000- DRW-100030	Freight Management Facility Proposed Drainage Plan	1		27 May 2020	No change
	<u>APP-</u> 054	SZC-SZ0204-FP-000-	Freight Management Facility Proposed Lighting			27 May 2020	
2.11	A 5.5	DRW-100109	and CCTV Plan Key Plan	1		07.14	No change
2.11	<u>APP-</u> 054	SZC-SZ0204-FP-000- DRW-100031	Freight Management Facility Proposed Lighting and CCTV Plan - Sheet 1 of 2	1		27 May 2020	No change
2.11	<u>APP-</u> <u>054</u>	SZC-SZ0204-FP-000- DRW-100032	Freight Management Facility Proposed Lighting and CCTV Plan - Sheet 2 of 2	1		27 May 2020	No change
	İ		_ =	<u>'</u>	<u> </u>		1

Building better energy together





		Master P	ocument List - Submissions	Made to	the Planning In	snectorate -	
Document	PINS		ocument List - Submissions	Versio		Submission	Changes to Plans (where applicable)
No.	Ref. APP-	Document Title		n	Status	27 May 2020	
2.11	054	SZC-SZ0204-FP-000- DRW-100110	Freight Management Facility Proposed Signage Plan Key Plan	1		·	No change
2.11	<u>APP-</u> <u>054</u>	SZC-SZ0204-FP-000- DRW-100094	Freight Management Facility Proposed Signage Plan - Sheet 1 of 2	1		27 May 2020	No change
2.11	APP-	B1(VV 10000 4	Tian Shoot 1 of 2	•		27 May 2020	The change
2.11	054	SZC-SZ0204-FP-000- DRW-100095	Freight Management Facility Proposed Signage Plan - Sheet 2 of 2	1		·	No change
2.11	<u>APP-</u> 054	SZC-SZ0204-XX-000- DRW-100524	Freight Management Facility Proposed Road Signs And Markings	1		27 May 2020	No change
2.11	<u>APP-</u> 054	SZC-SZ0204-FP-000- DRW-100096	Freight Management Facility Existing and Proposed Cross Sections - Sheet 1 of 2	1		27 May 2020	No change
2.11	<u>APP-</u> 054	SZC-SZ0204-FP-000-	Freight Management Facility Existing and Proposed Cross Sections -	1		27 May 2020	TWO Gridinge
2.11		DRW-100097	Sheet 2 of 2	1			No change
2.11	<u>APP-</u> 054	SZC-SZ0204-FP-000- DRW-100028	Freight Management Facility Points of Connection	1		27 May 2020	No change
2.11	APP-	D1(VV-100020		•		27 May 2020	140 change
2.11	054	SZC-SZ0204-XX-000- DRW-100422	Freight Management Facility Existing Utilities Plan	1		·	No change
2.11	<u>APP-</u> 054	SZC-SZ0204-FP-000- DRW-100087	Freight Management Facility Proposed Amenity / Welfare Building	1		27 May 2020	No change
2.11	<u>APP-</u> 054	SZC-SZ0204-FP-000- DRW-100086	Freight Management Facility Proposed Security Building	1		27 May 2020	No change
2.11	<u>APP-</u> <u>054</u>	SZC-SZ0204-FP-000- DRW-100088	Freight Management Facility Proposed Security Booth	1		27 May 2020	No change
2.11	<u>APP-</u> <u>054</u>	SZC-SZ0204-FP-000- DRW-100091	Freight Management Facility Proposed Smoking Shelter	1		27 May 2020	No change
2.11	<u>APP-</u> 054	SZC-SZ0204-FP-000- DRW-100089	Freight Management Facility Proposed Cycle Shelter	1		27 May 2020	No change
2.11	<u>APP-</u> 054	SZC-SZ0204-FP-000- DRW-100104	Freight Management Facility Proposed Covered Screen and Search Area	1		27 May 2020	No change
	Saxmu		n Line Upgrades Proposed	d Plans -	not for appro	oval	
2.12	<u>APP-</u> 055	SZC-SZ0204-XX-000- DRW-100324	Bratts Black House Level Crossing Proposed General Arrangement	1		27 May 2020	No change
2.12	<u>APP-</u> 055	SZC-SZ0204-XX-000- DRW-100325	Knodishall Level Crossing Proposed General Arrangement	1		27 May 2020 27 May 2020	No change
2.12	<u>APP-</u> <u>055</u>	SZC-SZ0204-XX-000- DRW-100326	West House Level Crossing Proposed General Arrangement	1		27 May 2020	No change
2.12	<u>APP-</u> 055	SZC-SZ0204-XX-000- DRW-100327	Snowdens Level Crossing Proposed General Arrangement	1		27 May 2020	No change


Building better energy together



NOT PROTECTIVELY MARKED

		Master I	Document List - Submissions	Made to	the Planning In	spectorate	
Document	PINS			Versio		Submission	Changes to Plans (where applicable)
No.	Ref.	Document Title		n	Status	Date 27 May 2020	
2.12	055	SZC-SZ0204-XX-000- DRW-100328	Saxmundham Road Level Crossing Proposed General Arrangement	1		27 May 2020	No change
2.12	<u>APP-</u> 055	SZC-SZ0204-XX-000- DRW-100329	Buckles Wood Level Crossing Proposed General			27 May 2020	
2.12	<u>APP-</u> 055	SZC-SZ0204-XX-000- DRW-100330	Arrangement Summerhill Level Crossing Proposed General Arrangement	1		27 May 2020	No change No change
2.12	<u>APP-</u> 055	SZC-SZ0204-XX-000- DRW-100331	Leiston Level Crossing Proposed General Arrangement	1		27 May 2020	No change
2.12	<u>APP-</u> 055	SZC-SZ0204-XX-000- DRW-100333	Saxmundham Junction Proposed General Arrangement	1		27 May 2020	No change
	Green		de Of The Main Developme	nt Site B	Soundary) for a	approval	
2.12	<u>APP-</u> 056	Rail - Green Rail Route Pl Development Site Bounda For Approval	ans (Outside Of The Main	1	Superseded	27 May 2020	
2.12	<u>AS-</u> 141	SZC-SZ0204-XX-000- DRW-100473 Rev 01	Green Rail Route Proposed General Arrangement Plan - Key Plan	2	12	2 January 2021	Due to reduced Order Limits west of B1122 – Land parcel MDS/10/09 (Inset A) on attached plan.
2.12	<u>APP-</u> 056	SZC-SZ0204-XX-000- DRW-100133	Green Rail Route Proposed General Arrangement Plan Sheet 1 of 2	1		27 May 2020	no change
2.12	<u>AS-</u> <u>141</u>	SZC-SZ0204-XX-000- DRW-100134 Rev 01	Green Rail Route Proposed General Arrangement Plan Sheet 2 of 2	2	12	2 January 2021	Due to reduced Order Limits west of B1122 – Land parcel MDS/10/09 (Inset A) on attached
2.12	<u>AS-</u> 141	SZC-SZ0701-XX-000- DRW-100184	Green Rail Route Site Clearance Plan	2	12	2 January 2021	plan. Due to reduced Order Limits west of B1122 – Land parcel MDS/10/09 (Inset A) on attached plan.
2.12	<u>AS-</u> 141	SZC-SZ0701-XX-000- DRW-100183	Green Rail Route Proposed Landscape Masterplan And Finished Levels	2	12	2 January 2021	Due to reduced Order Limits west of B1122 – Land parcel MDS/10/09 (Inset A) on attached plan.
2.12	<u>AS-</u> <u>141</u>	SZC-SZ0701-XX-000- DRW-100185	Green Rail Route Removal And Reinstatement Plan	2	12	2 January 2021	Green Rail Route Removal And Reinstatement Plan
2.12 Rail -	Green I	Rail Route Plans (Outsic	le Of The Main Developme	nt Site Be			
2.12	<u>APP-</u> 057	Rail - Green Rail Route Pl Development Site Bounda	ans (Outside Of The Main ry) Plans Not For Approval	1	Superseded	27 May 2020	
2.12	<u>AS-</u> <u>142</u>	SZC-SZC0100-XX-000- DRW-100094	Green Rail Route Existing Site Plan	2	12	2 January 2021	Due to reduced Order Limits west of B1122 – Land parcel MDS/10/09 (Inset A) on attached plan.
	<u>AS-</u> 142	SZC-SZ0204-XX-000-	Green Rail Route Proposed		12	2 January 2021	Due to reduced Order Limits west of B1122 – Land parcel MDS/10/09 (Inset A) on attached
2.12	APP-	DRW-100474 Rev 01 SZC-SZ0204-XX-000-	Drainage Plan Buckleswood Road Level	2			plan.
2.12	<u>057</u>	DRW-100517	Crossing Signage Plan	1		27 May 2020	No change Due to reduced Order Limits west of B1122 – Land parcel
2.12	<u>AS-</u> 142	SZC-SZ0204-XX-000- DRW-100518 Rev 01	B1122 Abbey Road Level Crossing Signage Plan Buckleswood Road Level	2	12	2 January 2021	MDS/10/09 (Inset A) on attached plan.
2.12	<u>APP-</u> 057	SZC-SZ0204-XX-000- DRW-100478	Crossing Proposed Lighting And CCTV Plan	1		27 May 2020	No change

Building better energy together





		Mastor	Document List - Submissions	Made to	the Planning In	enectorate	
		Widster	Document List - Submissions		the Flaming in		Changes to Plans (where
Document No.	PINS Ref.	Document Title		Versio n	Status	Submission Date	applicable)
						2 January 2021	Due to reduced Order Limits west
	4.0	070 070004 VV 000	B1122 Abbey Road Level				of B1122 – Land parcel
2.12	<u>AS-</u> 142	SZC-SZ0204-XX-000- DRW-100477 Rev 01	Crossing Proposed Lighting And CCTV Pla	2			MDS/10/09 (Inset A) on attached plan.
2.12	AS-	DICEPTO TITLE OF	And OOT VITIA		1:	2 January 2021	Due to reduced Order Limits west
	142					,	of B1122 – Land parcel
0.40		SZC-SZ0204-XX-000-	Green Rail Route Existing				MDS/10/09 (Inset A) on attached
2.12	AS-	DRW-100519 Rev 01	Utilities Plan Green Rail Route B1122	2	1	2 January 2021	plan. Due to reduced Order Limits west
	142		(Abbey Road) Level		'	2 dandary 2021	of B1122 – Land parcel
		SZC-SZ0204-XX-000-	Crossing Proposed Points				MDS/10/09 (Inset A) on attached
2.12	4.0	DRW-100520 Rev 01	Of Connection	2	4	0.10004	plan. Due to reduced Order Limits west
	AS- 142		Green Rail Route		1	2 January 2021	of B1122 – Land parcel
	-12		Buckleswood Road Level				MDS/10/09 (Inset A) on attached
		SZC-SZ0204-XX-000-	Crossing Proposed Points	_			plan. Key Plan will need
2.12		DRW-100521 Rev 01	Of Connection Plan	2		•	amending.
2.12 Rail - 3	APP-	ndnam to Leiston Brand	h Line Upgrades Existing I Saxmundham to Leiston	Plans - n	ot for approva	27 May 2020	
	058	SZC-SZC0100-XX-000-	Branch Line Existing Site			27 Way 2020	
2.12		DRW-100077	Plan - Sheet 1 of 2	1			No change
	APP-		Saxmundham to Leiston			27 May 2020	
0.40	<u>058</u>	SZC-SZC0100-XX-000-	Branch Line Existing Site	_			No shange
2.12	APP-	DRW-100078	Plan - Sheet 1 of 2 Saxmundham To Leiston	1		27 May 2020	No change
	058		Branch Line Existing And			27 Way 2020	
		SZC-SZ0204-XX-000-	Proposed General				
2.12	4.00	DRW-100323	Arrangement Key Plan	1		07.14 0000	No change
	<u>APP-</u> 058	670 670004 VV 000	Bratts Black House Level			27 May 2020	
2.12	000	SZC-SZ0204-XX-000- DRW-100313	Crossing Existing General Arrangement	1			No change
2.12	APP-	D1444 100010	Knodishall Level Crossing			27 May 2020	The sharinge
	058	SZC-SZC0204-XX-000-	Existing General			•	
2.12	ADD	DRW-100314	Arrangement	1		27 May 2000	No change
	<u>APP-</u> 058		West House Level Crossing			27 May 2020	
2.42	333	SZC-SZC0204-XX-000- DRW-100315	Existing General	1			No shange
2.12	APP-	DRW-100315	Arrangement	1		27 May 2020	No change
	058	SZC-SZC0204-XX-000-	Snowdens Level Crossing			27	
2.12		DRW-100316	Existing General Arrangement	1			No change
	APP-		Saxmundham Road Level			27 May 2020	
	<u>058</u>	SZC-SZC0204-XX-000-	Crossing Existing General				
2.12	APP-	DRW-100317	Arrangement Buckles Wood Level	1		27 May 2020	No change
	058	SZC-SZC0204-XX-000-	Crossing Existing General			27 Way 2020	
2.12		DRW-100318	Arrangement	1			No change
	APP-	070 0700000000	Summerhill Level Crossing			27 May 2020	
2.12	<u>058</u>	SZC-SZC0204-XX-000- DRW-100319	Existing General Arrangement	1			No change
۷.۱۷	APP-	DIXVV-100018	Leiston Level Crossing	<u>'</u>		27 May 2020	140 change
	058	SZC-SZC0204-XX-000-	Existing General			.,	
2.12	ADD	DRW-100320	Arrangement	1		07.140000	No change
	<u>APP-</u> 058	SZC-SZ0204-XX-000-	Saxmundham Junction Existing General			27 May 2020	
2.12	300	DRW-100322	Arrangement	1			No change
Book 3: Draf	t Develo	pment Consent Order					
2.4	APP-	Droft Davidson 1 C	at Ordan	1	Superseded	27 May 2020	
3.1	059 AS-	Draft Development Conse	nt Order nt Order (Draft DCO) Clean	2	Superseded	8 January 202	1
3.1(A)	055	Version			- Superiodada	J January 202	
	<u>AS-</u>	Droft Davidson 1 C	at Ordan	3	Superseded	12 January 202	21
3.1(B)	143 REP	Draft Development Conse	nt Order	4	<u>Superseded</u> L	2 June 2021	
3.1(C)	<u>2-015</u>	Draft Development Conse	nt Order	•	atest	2 04110 2021	
3.1(D)		Draft Development Cons	ent Order	<u>5</u>	Latest	23 July 2021	
3.1(ED) Ch		Draft Development Cons		<u>6</u>	Latest	23 July 2021	
	4.0	Draft Development Conse		1	Latest	16 November 2	2020
3.1Ad	AS- 014	Proposed Changes to the Order Schedules	Draft Development Consent				
	AS-	Second Draft Developmen	t Consent Order Addendum:	1	Latest	08 January 202	21
3.1Ad 2	057	Proposed Work No.s Char	nges				

Building better energy together



NOT PROTECTIVELY MARKED

		Master Document List - Submissions	Made to	the Planning In	spectorate	
Document No.	PINS Ref.	Document Title	Versio	Status	Submission Date	Changes to Plans (where applicable)
3.1Ad 3	AS- 145	Third Draft Development Consent Order Addendum: Proposed Changes to Draft Development Consent Order (DCO)	1 1	Latest	12 January 20	21
3.1Ad4	<u>REP</u> 2-014	Fourth Draft Development Consent Order Addendum: Proposed Changes to the Draft Development Consent Order	1	Latest	2 June 2021	
3.1Ad <u>5</u>		Fifth Draft Development Consent Order Addendum: Proposed Changes to the Draft Development Consent Order	1	Latest	23 July 2021	
3.2	<u>APP-</u> 060	Explanatory Memorandum	1	Superseded	27 May 2020	
3.2(A)	<u>AS-</u> 146	Explanatory Memorandum	2	Superseded	12 January 20	21
3.2(B)	<u>REP</u> 2-016	Explanatory Memorandum	3	Latest	2 June 2021	
3.2(C)		Explanatory Memorandum	4	Latest	23 July 2021	
3.2(DC) Ch		Explanatory Memorandum	<u>5</u>	<u>Latest</u>	23 July 2021	
3.3	<u>APP-</u> 061	Draft Development Consent Order SI Template Validation Report (related to version 1 of draft DCO)	1	Superseded	27 May 2020	
3.3(A)	<u>AS-</u> 288	Draft Development Consent Order SI Template Validation Report (related to version 2 of draft DCO)	2	Superseded	04 February 20	021
3.3(B)	<u>AS-</u> 289	Draft Development Consent Order SI Template Validation Report (related to version 3 of draft DCO)	3	Latest	04 February 20	021
3.3(2)	AS-	Draft Development Consent Order Signposting Document	1	24.001	0 1 1 021 001 7 2	-
3.4	007	Draft Development Consent Order Signposting	2	Superseded	16 November 2	2020
3.4(A)	<u>AS-</u> 148	Document Consent Order Signs acting		Superseded	12 January 20	21
3.4(B)	REP 2-018	Draft Development Consent Order Signposting Document	3	Latest	2 June 2021	
Book 4: Con	npulsory	Acquisition Information				
4.1	<u>APP-</u> 062	Statement of Reasons	1	Latest	27 May 2020	
4.1 A - B	<u>APP-</u> 063	Statement of Reasons Appendices A-B	1	Superseded	27 May 2020	
4.1 A (A)	REP 2-020	Statement of Reasons Appendix A 'Justification Tables'	2	Latest	2 June 2021	
1.1 B	<u>APP-</u> 064	Statement of Reasons Appendix B Status of Negotiations with Owners of the Order Land CONFIDENTIAL	1	Superseded	27 May 2020	
4.1 B (A)	AS- 009	Statement of Reasons Appendix B Status of Negotiations with Owners of the Order Land	2	Superseded	16 November 2	2020
4.4.D.(D)	<u>REP</u> 2-021	Statement of Reasons Appendix B 'Status of Negotiations with Owners of the Order Land'	3	Company and a d	0 km = 2004	
4.1 B (B) 4.1 B (C)	REP 3-005	Statement of Reasons Appendix B 'Status of Negotiations with Owners of the Order Land'	4	Superseded Superseded	2 June 2021 24 June 2021	
4.1 B (D)	_	Statement of Reasons Appendix B 'Status of Negotiations with Owners of the Order Land'	5	Latest	23 July 2021	
4.1 C	<u>AS-</u> 010	Statement of Reasons Appendix C Status of Negotiations with Statutory Undertakers	1	Superseded	16 November 2	2020
4.1 C (A)	REP 2-022	Statement of Reasons Appendix C 'Status of Negotiations with Statutory Undertakers'	2	Superseded	2 June 2021	
4.1 C (B)	REP 3-006	Statement of Reasons Appendix C 'Status of Negotiations with Statutory Undertakers'	3	Latest	24 June 2021	
I.1 C (C)	-	Statement of Reasons Appendix C 'Status of Negotiations with Statutory Undertakers'	4	Latest	23 July 2021	
l.1	<u>APP-</u> 065	Statement of Reasons Figure 1.1 Site Context Plan	1	Latest	27 May 2020	04
1.1Ad	AS- 149 APP-	Statement of Reasons Addendum	1	Latest	12 January 2020	Z1
4.2	066 AS-	Funding Statement	1	Latest	27 May 2020	
4.2Ad 4.2Ad 2	<u>AS-</u> 011 <u>AS-</u>	Funding Statement Addendum Second Funding Statement Addendum	1	Latest Latest	16 November 2	
リンハペン	4.3-	r pecono cunomo siatement Addendum	1 1	Latest	i iz January 20.	Z I

Building **better energy** together



NOT PROTECTIVELY MARKED

	Master Document List - Submissions Made to the Planning Inspectorate						
Document No.	PINS Ref.	Document Title	Versio n	Status	Submission Date	Changes to Plans (where applicable)	
4.3	<u>APP-</u> 067	Book of Reference	1	Superseded	27 May 2020		
4.3Ad	<u>AS-</u> 151	Book of Reference Addendum	1	Superseded	12 January 20	21	
	REP		2	0		<u> </u>	
4.3 (A)	2-023 REP	Book of Reference	3	Superseded	2 June 2021		
4.3 (B) 4.3 (C)	3-007	Book of Reference Book of Reference	4	Superseded Latest	24 June 2021 23 July 2021		
4.3 Ad 2			1				
Ch	AS-	Book of Reference Supplement – CONFIDENTIAL	1	Latest	23 July 2021		
4.4	<u>152</u> AS-	Land Changes Plans	1	Latest	12 January 20	21	
4.5	290 REP	Land Plans showing Proposed Land Changes	1	Latest	04 February 20	021	
4.6	2-024	Schedule of Changes to the Book of Reference	'	Superseded	2 June 2021		
4.6 (A)	<u>REP</u> 3-008	Schedule of Changes to the Book of Reference	2	Superseded	24 June 2021		
4.6 (B)	=	Schedule of Changes to the Book of Reference	3	Latest	23 July 2021		
4.7 Book 5: Rep	orts	Land plans showing the proposed changes	1	<u>Latest</u>	23 July 2021		
· ·	APP-	Consultation Down at	1	Latest	27 May 2020		
5.1 5.1A.1-	068 APP-	Consultation Report Appendices A.1 - A.16 Part A: Informal Consultation	1	Latest	27 May 2020		
A.16	<u>069</u>	(Pre-Stage 1)					
5.1B.1- B1.5	<u>APP-</u> 070	Appendices B.1 - B.15 Part B: Stage 1 Pre-Application Consultation	1	Latest	27 May 2020		
5.1C.1-C.9	<u>APP-</u> 071	Appendices C.1 - C.9 Part C: Informal Consultation (Development Sites)	1	Latest	27 May 2020		
5.1D.1-D7	<u>APP-</u> 072	Appendices D.1 - D.7 Part D: Stage Two Pre-Application Consultation	1	Latest	27 May 2020		
5.1D.8- D.14	<u>APP-</u> 073	Appendices D.8 - D.14 Part D: Stage Two Pre- Application Consultation	1	Latest	27 May 2020		
5.1E.1	<u>APP-</u> 074	Appendix E.1 - Part 1 of 2 Part E: Stage Three Pre- Application Consultation	1	Latest	27 May 2020		
5.1E.1	<u>APP-</u> 075	Appendix E.1 - Part 2 of 2 Part E: Stage Three Pre- Application Consultation	1	Latest	27 May 2020		
5.1E.2	<u>APP-</u> 076	Appendix E.2 - Part E: Stage Three Pre-Application Consultation	1	Latest	27 May 2020		
5.1E.3	<u>APP-</u> 077	Appendix E.3 - Part E: Stage Three Pre-Application Consultation	1	Latest	27 May 2020		
5.1E.4	<u>APP-</u> 078	Appendix E.4 - Part 1 of 2 Part E: Stage Three Pre- Application Consultation	1	Latest	27 May 2020		
5.1E.4	<u>APP-</u> 079	Appendix E.4 - Part 2 of 2 Part E: Stage Three Pre- Application Consultation	1	Latest	27 May 2020		
5.1E.5-E.7	<u>APP-</u> 080	Appendices E.5 - E.7 - Part E: Stage Three Pre- Application Consultation	1	Latest	27 May 2020		
E.8-E.10	<u>APP-</u> 081	Appendices E.8 - E.10 Part E: Stage Three Pre- Application Consultation	1	Latest	27 May 2020		
5.1F.1-F.2	<u>APP-</u> 082	Appendices F.1 - F.2 - Part F: Stage Four Preapplication Consultation	1	Latest	27 May 2020		
5.1F.3-F.11	<u>APP-</u> 083	Appendices F.3 - F.11 - Part F: Stage Four Preapplication Consultation	1	Latest	27 May 2020		
5.1G.1-G.8	<u>APP-</u> 084	Appendices G.1 - G.8 - Part G: Other Appendices	1	Latest	27 May 2020		
5.1A	APP- 085	Annex A Stage 1 Issues Table	1	Latest	27 May 2020		
5.1B	APP- 086	Annex B Stage 1 Section 42 Consultee Response Summaries	1	Latest	27 May 2020		
5.1C	APP- 087	Annex C Stage 2 Issues Table	1	Latest	27 May 2020		
5.1D	<u>APP-</u> 088	Annex D Stage 2 Section 42 Consultee Response Summaries	1	Latest	27 May 2020		
J. 1D	APP-	Gammanos	1	Latest	27 May 2020		

Building better energy together



NOT PROTECTIVELY MARKED

		Master Document List - Submissions	Made to	the Planning Ir			
Document No.	PINS Ref.	Document Title	Versio n	Status	Submission Date	Changes to Plans (where applicable)	
	APP-	Annex F Stage 3 Section 42 Consultee Response	1	Latest	27 May 2020		
1F 1G	090 APP- 091	Summaries Appear C. Stage 4 Jacques Tables	1	Latest	27 May 2020		
	APP-	Annex G Stage 4 Issues Tables Annex H Stage 4 Section 42 Consultee Response	1	Latest	27 May 2020		
<u>1H</u>	092 AS-	Summaries	1	Latest	12 January 20	21	
.1Ad	153 AS-	Consultation Report Addendum	1	Latest	12 January 20	21	
.1 Ad A-H .1Ad	156 AS- 154	Consultation Report Addendum Appendices A-H Consultation Report Addendum Annex A: Copies of all Consultation Responses Part 1 of 2	1	Latest	12 January 20	21	
.1Ad	<u>AS-</u> 155	Consultation Report Addendum Annex A: Copies of all Consultation Responses Part 2 of 2	1	Latest	12 January 20	21	
.1Ad I	AS- 307	Consultation Report Addendum Annex A: Unredacted Statutory Consultees Responses	1	Latest	04 February 20	021	
1Ad2	REP- 3-009	Consultation Report Second Addendum	1	Latest	24 June 2021		
1Ad2 A-E	REP 3-010	Consultation Report Second Addendum Appendices A-E	1	Latest	24 June 2021		
.1Ad3 Ch	_	Consultation Report Third Addendum Confidential Responses and Appendix A	1	<u>Latest</u>	23 July 2021		
.2	<u>APP-</u> 093	Main Development Site Flood Risk Assessment	1	Superseded	27 May 2020		
.2(A)	AS- 018	Main Development Site Flood Risk Assessment	2	Latest	16 November	2020	
.2 1.7.1	<u>APP-</u> 094	Appendices 1-7 Part 1 of 14	1	Latest	27 May 2020		
.2 1.7.2	<u>APP-</u> 095	Appendices 1-7 Part 2 of 14	1	Latest	27 May 2020		
.2. 1.7.3	<u>APP-</u> 096	Appendices 1-7 Part 3 of 14	1	Latest	27 May 2020		
.2 1.7.4	<u>APP-</u> 097	Appendices 1-7 Part 4 of 14	1	Latest	27 May 2020		
.2 1.7.5	<u>APP-</u> 098	Appendices 1-7 Part 5 of 14	1	Latest	27 May 2020		
.2 1.7.6	<u>APP-</u> 099	Appendices 1-7 Part 6 of 14	1	Latest	27 May 2020		
.2 1.7.7	<u>APP-</u> 100	Appendices 1-7 Part 7 of 14	1	Latest	27 May 2020		
.2 1.7.8	<u>APP-</u> 101	Appendices 1-7 Part 8 of 14	1	Latest	27 May 2020		
.2 1.7.9	<u>APP-</u> 102	Appendices 1-7 Part 9 of 14	1	Latest	27 May 2020		
.2 1.7.10	<u>APP-</u> 103	Appendices 1-7 Part 10 of 14	1	Latest	27 May 2020		
.2 1.7.11	<u>APP-</u> 104	Appendices 1-7 Part 11 of 14	1	Latest	27 May 2020		
.2 1.7.12	<u>APP-</u> 105	Appendices 1-7 Part 12 of 14	1	Latest	27 May 2020		
.2 1.7.13	<u>APP-</u> 106	Appendices 1-7 Part 13 of 14	1	Latest	27 May 2020		
.2 1.7.14	<u>APP-</u> 107	Appendices 1-7 Part 14 of 14	1	Latest	27 May 2020		
.2.1	<u>APP-</u> 108	Main Development Site Flood Risk Assessment Figures 01-10	1	Latest	27 May 2020		
.2.2	<u>APP-</u> 109	Main Development Site Flood Risk Assessment Figures 11-20	1	Latest	27 May 2020		
.2.3	<u>APP-</u> 110	Main Development Site Flood Risk Assessment Figures 21-30	1	Latest	27 May 2020		
.2.4	<u>APP-</u> 111	Main Development Site Flood Risk Assessment Figures 31-40	1	Latest	27 May 2020		
.2.6	<u>APP-</u> 112	Main Development Site Flood Risk Assessment Figures 41-50	1	Latest	27 May 2020		
.2.7	<u>APP-</u> 113	Main Development Site Flood Risk Assessment Figures 51-60	1	Latest	27 May 2020		
2.8	<u>APP-</u> 114	Main Development Site Flood Risk Assessment Figures 61-69	1	Latest	27 May 2020		
2(A) Ad	<u>AS-</u> 157	Main Development Site Flood Risk Assessment Addendum	1	Latest	12 January 20	21	
.2(A) Ad	<u>AS-</u> <u>158</u>	Main Development Site Flood Risk Assessment Addendum Figures Part 1 of 3	1	Latest	12 January 20	21	
.2(A) Ad	<u>AS-</u> 159	Main Development Site Flood Risk Assessment Addendum Figures Part 2 of 3	1	Latest	12 January 20	21	
.2(A) Ad	<u>AS-</u> 160	Main Development Site Flood Risk Assessment Addendum Figures Part 3 of 3	1	Latest	12 January 20	21	

Building better energy together



NOT PROTECTIVELY MARKED

		Master Document List - Submissions				Changes to Plans (where	
Document	PINS	De sum and Title	Versio	Otatus	Submission	applicable)	
No. 5.2(A) Ad	Ref.	Document Title Main Development Site Flood Risk Assessment	n	Status	Date		
A-F`	<u>161</u>	Addendum Appendices A-F Part 1 of 10		Latest	12 January 20	21	
5.2(A)Ad A-F	<u>AS-</u> 162	Main Development Site Flood Risk Assessment Addendum Appendices A-F Part 2 of 10	1	Latest	12 January 20	21	
5.2(A)Ad	AS-	Main Development Site Flood Risk Assessment	1	Latest	12 dandary 20	21	
A-F	163	Addendum Appendices A-F Part 3 of 10	1	Latast	12 January 20	21	
5.2(A)Ad A-F	<u>AS-</u> 164	Main Development Site Flood Risk Assessment Addendum Appendices A-F Part 4 of 10	1	Latest	12 January 20	21	
5.2(A)Ad	AS-	Main Development Site Flood Risk Assessment	1	Latest			
A-F 5.2(A)Ad	<u>165</u> AS-	Addendum Appendices A-F Part 5 of 10 Main Development Site Flood Risk Assessment	1	Latest	12 January 20	21	
3.2(<i>A)A</i> u A-F	<u>166</u>	Addendum Appendices A-F Part 6 of 10	'	Latest	12 January 20	21	
5.2(A)Ad	<u>AS-</u>	Main Development Site Flood Risk Assessment	1	Latest	40. 1	04	
A-F 5.2(A)Ad	<u>167</u> AS-	Addendum Appendices A-F Part 7 of 10 Main Development Site Flood Risk Assessment	1	Latest	12 January 20 12 January 20		
A-F	168	Addendum Appendices A-F Part 8 of 10			Í		
5.2(A)Ad A-F	<u>AS-</u> 169	Main Development Site Flood Risk Assessment Addendum Appendices A-F Part 9 of 10	1	Latest	12 January 20	21	
5.2(A)Ad	AS-	Main Development Site Flood Risk Assessment	1	Latest	12 January 20	21	
A-F	170	Addendum Appendices A-F Part 10 of 10	4	1 . 1 1	07.14 0000		
5.3	<u>APP-</u> 115	Northern Park and Ride Flood Risk Assessment	1	Latest	27 May 2020		
	APP-	Northern Park and Ride Flood Risk Assessment Figures	1	Latest	27 May 2020		
5.3.1	116 APP-	1- 4	1	Latest	27 May 2020		
5.4	<u>117</u>	Southern Park and Ride Flood Risk Assessment	<u>L'</u>	Laicsi	21 Way 2020		
	APP-	Southern Park and Ride Flood Risk Assessment Figures	1	Latest	27 May 2020		
5.4.1	118 APP-	1 - 4	1	Latest	27 May 2020		
5.5	119	Two Village Bypass Flood Risk Assessment	·		,		
5.5A	<u>APP-</u> 120	Appendix A Two Village Bypess Medalling Benert	1	Latest	27 May 2020		
5.5A		Appendix A Two Village Bypass Modelling Report	1	Latest	27 May 2020		
5.5A	<u>APP-</u> 121	Appendix A Two Village Bypass Modelling Report - Appendix A Part 1 of 2					
0.0/1			1	Latest	27 May 2020		
5.5A	<u>APP-</u> 122	Appendix A Two Village Bypass Modelling Report - Appendix A Part 2 of 2					
	APP-	Appendix B Two Village Bypass Modelling Report -	1	Latest	27 May 2020		
5.5B	123	Appendix B Part 1 of 2					
	APP-	Appendix B Two Village Bypass Modelling Report -	1	Latest	27 May 2020		
5.5B	124	Appendix B Part 2 of 2					
	APP-	Appendix C Two Village Bypass Modelling Report -	1	Latest	27 May 2020		
5.5C	125	Appendix C Part 1 of 2	4		07.14		
	APP-	Appendix C Two Village Bypass Modelling Report -	1	Latest	27 May 2020		
5.5C	<u>126</u>	Appendix C Part 2 of 2	1	Latest	27 May 2020		
<i>5.6</i>	<u>APP-</u>	Two Village Bypass Flood Risk Assessment Figures 1 -	'	Latest	Zr Way ZUZU		
5.5 5.5	<u>127</u>	9	1	Latest	27 May 2020		
	<u>APP-</u> 128	Two Village Bypass Flood Risk Assessment Figures 10 - 20] .				
5.5			1	Latest	27 May 2020		
	<u>APP-</u> 129	Two Village Bypass Flood Risk Assessment Figures 21 - 30			, ===5		
5.5			1	Latest	27 May 2020		
	<u>APP-</u> 130	Two Village Bypass Flood Risk Assessment Figures 31 - 40					
5.5	APP-	Two Village Bypass Flood Risk Assessment Figures 41 -	1	Latest	27 May 2020		
	131	50					
5.5	APP-	Two Village Bypass Flood Risk Assessment Figures 51 -	1	Latest	27 May 2020		
	132	60	<u> </u>				
5.5	APP-	Two Village Bypass Flood Risk Assessment Figures 61 -	1	Latest	27 May 2020		
	133	70		1 04-04	07.140000		
	APP-	Two Village Bypass Flood Risk Assessment Figures 71 -	1	Latest	27 May 2020		
5.5	<u>134</u>	80	1	Latest	27 May 2020		
	APP-	Two Village Bypass Flood Risk Assessment Figures 81 -	'	Latest	∠1 Way 2020		
5.5	135 AS-	88	1	Latest	12 January 20	21	
5.5Ad	<u>AS-</u> <u>171</u>	Two Village Bypass Flood Risk Assessment Addendum	<u> </u>	Latest	, in the second		
5.5Ad A-D	AS-	Two Village Bypass Flood Risk Assessment Addendum	1	Latest	12 January 20	21	
	172 APP-	Appendices A-D	1	Latest	27 May 2020		
5.6	136	Sizewell Link Road Flood Risk Assessment	-				

Building better energy together



NOT PROTECTIVELY MARKED

		Master Document List - Submissions	Made to	the Planning Ir	nspectorate	
Document No.	PINS Ref.	Document Title	Versio n	Status	Submission Date	Changes to Plans (where applicable)
	APP-		1	Latest	27 May 2020	
5.6A	137 APP-	Appendix A Sizewell Link Road Modelling Report	1	Latest	27 May 2020	
5.6	138 REP	Sizewell Link Road Flood Risk Assessment Figures 1 - 4	1	Superseded	2 June 2021	
5.6Ad	2-026	Sizewell Link Road Flood Risk Assessment Addendum				
5.6Ad(A)		Sizewell Link Road Flood Risk Assessment Addendum	2	Latest	23 July 2021	
5.6Ad	<u>REP</u> 2-027	Sizewell Link Road Flood Risk Assessment Addendum Figures	1	Latest	2 June 2021	
5.6Ad A-D	REP 2-028	Sizewell Link Road Flood Risk Assessment Addendum Appendices A-D Part 1 of 4	1	Latest	2 June 2021	
5.6Ad A-D	REP 2-029	Sizewell Link Road Flood Risk Assessment Addendum Appendices A-D Part 2 of 4	1	Latest	2 June 2021	
5.6Ad A-D	REP 2-030	Sizewell Link Road Flood Risk Assessment Addendum Appendices A-D Part 3 of 4	1	Latest	2 June 2021	
5.6Ad A-D	<u>REP</u> 2-031	Sizewell Link Road Flood Risk Assessment Addendum Appendices A-D Part 4 of 4	1	Latest	2 June 2021	
5.7	APP- 139	Yoxford Roundabout and Other Highway Improvements Flood Risk Assessment	1	Latest	27 May 2020	
5.7	<u>APP-</u> 140	Yoxford Roundabout and Other Highway Improvements Flood Risk Assessment Figures 1 - 4	1	Latest	27 May 2020	
5.8	<u>APP-</u> 141	Freight Management Facility Flood Risk Assessment	1	Latest	27 May 2020	
5.8	APP- 142	Freight Management Facility Flood Risk Assessment Figures 1- 4	1	Latest	27 May 2020	
5.9	APP- 143	Rail Flood Risk Assessment	1	Latest	27 May 2020	
	APP-		1	Latest	27 May 2020	
5.9 5.10	<u>APP-</u> 145	Rail Flood Risk Assessment Figures 1 - 7 Shadow HRA Report Volume 1: Screening and Appropriate Assessment Part 1 of 5	1	Latest	27 May 2020	
5.10	APP- 146	Shadow HRA Report Volume 1: Screening and Appropriate Assessment Part 2 of 5	1	Latest	27 May 2020	
5.10	APP- 147	Shadow HRA Report Volume 1: Screening and Appropriate Assessment Part 3 of 5	1	Latest	27 May 2020	
5.10	APP- 148	Shadow HRA Report Volume 1: Screening and Appropriate Assessment Part 4 of 5	1	Latest	27 May 2020	
5.10	APP- 149	Shadow HRA Report Volume 1: Screening and Appropriate Assessment Part 5 of 5	1	Latest	27 May 2020	
5.10	<u>APP-</u> <u>150</u>	Shadow HRA Report Volume 2: Stage 3 Assessment of Alternative Solutions	1	Latest	27 May 2020	
5.10	<u>APP-</u> 151	Shadow HRA Report Volume 3: Stage 4 Imperative Reasons of Public Interest	1	Latest	27 May 2020	
5.10	<u>APP-</u> 152	Shadow HRA Report Volume 4: Compensatory Measures	1	Latest	27 May 2020	
E 1044	<u>AS-</u>	Chaday UDA Darast Addarations	1	Latest	12 January 20	21
5.10Ad 5.10Ad 1A- 10A	173 AS- 174	Shadow HRA Report Addendum Shadow HRA Report Addendum Appendices 1A-10A Part 1 of 5	1	Latest	12 January 202	21
5.10Ad 1A- 10A	AS- 175	Shadow HRA Report Addendum Appendices 1A-10A Part 2 of 5	1	Latest	12 January 202	21
5.10Ad 1A- 10A	<u>AS-</u> 176	Shadow HRA Report Addendum Appendices 1A-10A Part 3 of 5	1	Latest	12 January 202	21
5.10Ad 1A- 10A	AS- 177	Shadow HRA Report Addendum Appendices 1A-10A Part 4 of 5	1	Latest	12 January 202	21
5.10Ad 1A- 10A	AS- 178	Shadow HRA Report Addendum Appendices 1A-10A Part 5 of 5	1	Superseded	12 January 202	21
5.10Ad 1A- 10A (A)	REP 4-004	Shadow HRA Report Addendum Appendices 1A-10A Part 5 of 5	2	Latest	1 July 2021	
5.10Ad2	REP- 032	Shadow Habitat Regulation Assessment Report Second Addendum	1	Latest	2 June 2021	





	DIME	Master Document List - Submissions I				Changes to Plans (where
Document No.	PINS Ref.	Document Title	Versio n	Status	Submission Date	applicable)
.11	<u>APP-</u> 153	Schedule of Other Consents, Licences and Agreements	1	Superseded	27 May 2020	
	REP	-	2	Superseded	24 June 2021	
.11(A)	3-011 APP-	Schedule of Other Consents, Licences and Agreements Schedule of Other Consents, Licences and Agreements	1	Superseded	27 May 2020	
11A-C 11(A) A-	154 REP	Appendices A-C Schedule of Other Consents, Licences and Agreements	1	Latest	24 June 2021	
)	3-012	Appendices A-D	1			
.12	<u>APP-</u> <u>155</u>	Statement of Statutory Nuisances	·	Latest	27 May 2020	
.13	<u>APP-</u> 156	Community Impact Report	1	Latest	27 May 2020	
5.13	<u>APP-</u> 157	Community Impact Report Figures 1 - 7	1	Latest	27 May 2020	
5.14	APP- 158	Equality Statement	1	Latest	27 May 2020	
		ntal Statement				
5.1	<u>APP-</u> 159	Volume 1 Environmental Statement - Non-Technical Summary	1	Latest	27 May 2020	
	APP-		1	Latest	27 May 2020	
5.1	160 APP-	Appendices 1A - 1B Appendix 1B Statement of Competence -	1	Latest	27 May 2020	
6.1 1A-1B	<u>161</u>	CONFIDENTIAL			0714 0000	
S.1	<u>APP-</u> 162	Volume 1 Introduction to the Environmental Statement	1	Latest	27 May 2020	
J. I	APP-	Chapter 1 Introduction Figure 1.1 Appendix 2A - Sizewell B Relocated Facilities	1	Latest	27 May 2020	
6.1 1B	<u>163</u>	Environmental Statement Part 1 of 4	1	Lotset	07 Mari 0000	
6.1 2A	<u>APP-</u> 164	Appendix 2A - Sizewell B Relocated Facilities Environmental Statement Part 2 of 4	1	Latest	27 May 2020	
D. 1 ZA	APP-	Appendix 2A - Sizewell B Relocated Facilities	1	Latest	27 May 2020	
6.1 2A	<u>165</u>	Environmental Statement Part 3 of 4	4	Lataat	27 May 2020	
6.1 2A	<u>APP-</u> 166	Appendix 2A - Sizewell B Relocated Facilities Environmental Statement Part 4 of 4	1	Latest	27 May 2020	
D. 1 Z/\(APP-	Volume 1 Introduction to the Environmental Statement	1	Latest	27 May 2020	
5.1	167 APP-	Chapter 2 Overview of the Sizewell C Project Figure 2.1	1	Latest	27 May 2020	
6.1 6A	<u>168</u>	Appendix 6A - EIA Scoping Report	·		,	
6.1 6B	<u>APP-</u> 169	Appendix 6B - EIA Scoping Opinion	1	Latest	27 May 2020	
	APP-	Appendix 6C - Responses to EIA Scoping Opinion	1	Latest	27 May 2020	
6.1 6C	<u>170</u> <u>APP-</u>	Comments Volume 1 Introduction to the Environmental Statement	1	Latest	27 May 2020	
6.1 6D-6Y	<u>171</u>	Chapter 6 EIA Methodology Appendices 6D - 6Y	1	Latest	27 May 2020	
5.2	<u>APP-</u> 172	Volume 1 Introduction to the Environmental Statement Chapter 1 Introduction		Latoot	2. may 2020	
	APP-	Volume 1 Introduction to the Environmental Statement	1	Latest	27 May 2020	
5.2	<u>173</u> <u>APP-</u>	Chapter 2 Overview of the Sizewell C Project Volume 1 Introduction to the Environmental Statement	1	Latest	27 May 2020	
5.2	174 APP-	Chapter 3 Legislation and Policy Context Volume 1 Introduction to the Environmental Statement	1	Latest	27 May 2020	
6.2	<u>175</u>	Chapter 4 Project Evolution and Alternatives	1	Latest	27 May 2020	
3.2	<u>APP-</u> 176	Volume 1 Introduction to the Environmental Statement Chapter 5 Other Permits, Licences and Consents	'	Latost	27 Way 2020	
· - -	APP-	Volume 1 Introduction to the Environmental Statement	1	Latest	27 May 2020	
5.2	177 APP-	Chapter 6 EIA Methodology	1	Latest	27 May 2020	
5.3	178	Volume 2 Main Development Site Chapter 1 Introduction				
.3	<u>APP-</u> <u>179</u>	Volume 2 Main Development Site Chapter 1 Introduction Figures 1.1 - 1.12	1	Latest	27 May 2020	
			1	Superseded in ES	27 May 2020	
				Addendum Volume 3,		
. 2	<u>APP-</u>	Volume 2 Main Development Site Chapter 2 Description		Appendix		
5.3	180 APP-	of Permanent Development	1	2.2.A Superseded	27 May 2020	
5.3 2A	<u>181</u>	Appendix 2A Outline Drainage Strategy	2	Latest	2 June 2021	

Building better energy together



6.3 2B APP- Vol 6.3 APP- APP- Vol 6.3 APP- Vol 6.3 APP- Vol 6.3 APP- Vol 6.3 APP- APP- Vol 6.3 APP- Vol 6.3 APP- APP- Vol 6.3 APP- APP- Vol 6.3 APP- APP- Vol 6.3 APP- APP- Vol 6.3 APP- APP- Vol 6.3 APP- APP- APP- Vol 6.3 APP- APP- APP- APP- APP- APP- APP- APP	Master Document List - Submissions	Made to 1	the Planning In	spectorate	
6.3 2B APP- Vol 6.3 APP- Vol of C 6.3 3A-3C APP- Vol 6.3 APP- APP- Vol 6.3 APP- APP- Vol 6.3 APP- APP- APP- APP- APP- APP- APP- APP	PINS	Versio n	Status	Submission Date	Changes to Plans (where applicable)
6.3 APP- Vol of C 6.3 APP- Vol of C 6.3 3A-3C APP- App 6.3 3A-3C REP Vol 6.3 3A- REP Vol 6.3 3	APP-	1	Superseded	27 May 2020	
6.3	Appendix 2B Lighting Management Plan	1	Latest – Figures 2.1, 2.4, 2.6, 2.8, 2.9, 2.10, 2.11 superseded by Volume 2 Chapter 2 Environment al Statement Addendum Figures Figures 2.3, 2.5 and 2.12 superseded by Updated Main Development Site Environment al Statement and Environment al Statement	27 May 2020	
6.3 APP- Vol 3-014 of C			Addendum		
6.3 (A) REP Vol of C	APP- Volume 2 Main Development Site Chapter 3 Description	1	Figures Was superseded by ES Addendum Volume 3, Appendix 2.2.B	27 May 2020	
6.3 3A-3C <u>APP-</u> 185 App 6.3 3A- <u>REP</u> Vol	REP Volume 2 Main Development Site Chapter 3 Description	2	Latest	24 June 2021	
6.3 3A- <u>REP</u> Vol		1	Appendix 3B was superseded by ES Addendum Volume 3, Appendix 2.2.C	27 May 2020	
	REP Volume 2 Main Development Site Chapter 3 Description	2	Latest	24 June 2021	
		1	Latest — Figures 3.1 to 3.6 and Figures 3.8 to 3.10 superseded by Volume 2 Chapter 2 Environment al Statement Addendum Figures Figure 3.1 then superseded by Updated Main Development Site Environment	27 May 2020	
6.3 <u>186</u> of 0	of Construction Figures 3.1 - 3.14 APP- Volume 2 Main Development Site Chapter 4 Description	1	al Statement and Environment al Statement Addendum Figures Latest	27 May 2020	

Building better energy together



NOT PROTECTIVELY MARKED

		Master Document List - Submissions	Made to	the Planning Ir	nspectorate	Observed
Document No.	PINS Ref.	Document Title	Versio n	Status	Submission Date	Changes to Plans (where applicable)
	APP-		1	Latest	27 May 2020	
6.3 4A-4C	188 APP-	Appendices 4A - 4C Volume 2 Main Development Site Chapter 5 Description	1	Latest	27 May 2020	
6.3	189 APP-	of Decommissioning Volume 2 Main Development Site Chapter 6 Alternatives	1	Latest	27 May 2020	
5.3	190 APP-	Appendix 6A Alternative Sizewell B Relocated Facilities	1	Latest	27 May 2020	
6.3 6A	<u>APP-</u> 192	Volume 2 Main Development Site Chapter 7 Spent Fuel	1	Latest	27 May 2020	
6.3	APP-	Volume 2 Main Development Site Chapter 8	1	Latest	27 May 2020	
6.3 6.3 8A	193 APP- 194	Conventional Waste and Material Resources Appendix 8A Waste Management Strategy	1	Latest	27 May 2020	
6.3	<u>APP-</u> 195	Volume 2 Main Development Site Chapter 9 Socio- economics	1	Latest	27 May 2020	
6.3 9A-9F	APP- 196	Appendices 9A - 9F	1	Latest	27 May 2020	
6.3	<u>APP-</u> <u>197</u>	Volume 2 Main Development Site Chapter 9 Socio- economics Figures 9.1 - 9.7	1	Latest	27 May 2020 27 May 2020	
6.3 6.3 10A-	<u>APP-</u> 198 APP-	Volume 2 Main Development Site Chapter 10 Transport	1	Latest	27 May 2020	
10C	199 APP-	Transport Appendices 10A-10C Volume 2 Main Development Site Chapter 10 Transport	1	Latest	27 May 2020 27 May 2020	
3.3	<u>200</u> <u>APP-</u>	Figures 10.1 - 10.10 Volume 2 Main Development Site Chapter 10 Transport	1	Latest	27 May 2020	
6.3 6.3	201 APP- 202	Figures 10.11 - 10.23 Volume 2 Main Development Site Chapter 11 Noise and Vibration	1	Latest	27 May 2020	
6.3 11A	<u>APP-</u> 203	Appendix 11A Noise and Vibration Baseline Report	1	Latest	27 May 2020	
6.3 11B	<u>APP-</u> 204	Appendix 11B Construction Noise Assessment	1	Latest	27 May 2020	
6.3 11C	<u>APP-</u> 205	Appendix 11C Operational Phase: Sound Level Assessment	1	Latest	27 May 2020	
6.3 11D	<u>APP-</u> 206	Appendix 11D Sound Level Assessment of the Creation of Fen Meadow Compensation Areas	1	Latest	27 May 2020	
6.3 11E	<u>APP-</u> 207	Appendix 11E Sound Level Assessment of the Proposed Sports Facilities	1	Latest	27 May 2020	
6.3 11F	<u>APP-</u> 208	Appendix 11F Road Traffic Flow Data	1	Latest	27 May 2020	
6.3 11G	<u>APP-</u> 209	Appendix 11G Predicted Road Traffic Noise on Existing Roads	1	Latest	27 May 2020	
6.3 11H	<u>APP-</u> 210 REP	Appendix 11H Noise Mitigation Scheme	2	Superseded Latest	27 May 2020 2 June 2021	
6.3 11H (A)	2-034 APP-	Appendix 11H Noise Mitigation Scheme Volume 2 Main Development Site Chapter 11 Noise and	1	Latest	27 May 2020	
5.3	211 APP-	Vibration Figures 11.1 - 11.8	1	Latest	27 May 2020	
6.3 6.3 12A-	212 APP-	Volume 2 Main Development Site Chapter 12 Air Quality	1	Latest	27 May 2020	
12F 5.3 12A- 12F	213 APP- 214	Appendices 12A - 12F Part 1 of 2 Appendices 12A - 12F Part 2 of 2	1	Latest	27 May 2020	
5.3	APP- 215	Volume 2 Main Development Site Chapter 12 Air Quality Figures 12.1 - 12.2	1	Superseded	27 May 2020	
6.3(A)	<u>AS-</u> 015	Volume 2 Main Development Site Chapter 12 Air Quality Figures 12.1 - 12.2	2	Latest Latest	16 November 2	2020
3.3	<u>APP-</u> 216	Volume 2 Main Development Site Chapter 13 Landscape and Visual	1		27 May 2020	
6.3 13A-13I	<u>APP-</u> 217 APP-	Appendices 13A - 13I (excluding Appendix 13B)	1	Latest	27 May 2020 27 May 2020	
6.3 13B	218 APP-	Appendix 13B Night-time Appraisal Part 1 of 2	1	Latest	27 May 2020 27 May 2020	
3.3 13B	219	Appendix 13B Night-time Appraisal Part 2 of 2				

Building better energy together



Document No.			5 Wade to	the Planning ir	ispectorate	ectorate Changes to Plans (where	
V -	PINS		Versio		Submission	applicable)	
10.	Ref.	Volume 2 Main Development Site Chapter 13	n	Status Latest	Date 27 May 2020		
.3	220	Landscape and Visual Figures 13.1 - 13.8			,		
			1	Latest – Figures	27 May 2020		
				13.9.06,			
				13.9.10,			
				13.9.14 to			
				13.9.17,			
				13.9.23, 13.9.26 and			
				13.9.31			
				superseded			
				by Volume 2			
				Chapter 2 Environment			
				al Statement			
	APP-	Volume 2 Main Development Site Chapter 13		Addendum			
3.3	221	Landscape and Visual Figures 13.9.01 - 13.9.32		Figures.	07.14		
			1	Latest – Figures	27 May 2020		
				13.10.33 and			
				13.10.54			
				superseded			
				by Volume 2 Chapter 2			
				Environment			
				al Statement			
				Addendum			
				Figures, Figures 2.8.5			
				to Figures			
				2.8.13.			
				Figures			
				13.10.18,			
				13.10.22,			
				13.10.30, 13.10.35 to			
				13.10.37,			
				13.10.39 to			
				13.10.41			
				superseded by Figures			
				18.2 to 18.10			
				in			
				Responses			
				to the ExA's First Written			
				Questions			
6.3	<u>APP-</u> 222	Volume 2 Main Development Site Chapter 13		Volume 2			
.ა	222	Landscape and Visual Figures 13.10.01 - 13.10.55	1	Figures Latest –	27 May 2020		
		1	1		, ====		
				Figures			
				13.10.63,			
				13.10.63, 13.10.68 and			
				13.10.63, 13.10.68 and 13.10.97 superseded			
				13.10.63, 13.10.68 and 13.10.97 superseded by Volume 2			
				13.10.63, 13.10.68 and 13.10.97 superseded by Volume 2 Chapter 2			
				13.10.63, 13.10.68 and 13.10.97 superseded by Volume 2			
				13.10.63, 13.10.68 and 13.10.97 superseded by Volume 2 Chapter 2 Environment al Statement Addendum			
				13.10.63, 13.10.68 and 13.10.97 superseded by Volume 2 Chapter 2 Environment al Statement Addendum Figures,			
				13.10.63, 13.10.68 and 13.10.97 superseded by Volume 2 Chapter 2 Environment al Statement Addendum Figures, Figures			
				13.10.63, 13.10.68 and 13.10.97 superseded by Volume 2 Chapter 2 Environment al Statement Addendum Figures,			
				13.10.63, 13.10.68 and 13.10.97 superseded by Volume 2 Chapter 2 Environment al Statement Addendum Figures, Figures 2.8.19 to 2.8.23.			
				13.10.63, 13.10.68 and 13.10.97 superseded by Volume 2 Chapter 2 Environment al Statement Addendum Figures, Figures 2.8.19 to 2.8.23. Figures 13.10.55,			
				13.10.63, 13.10.68 and 13.10.97 superseded by Volume 2 Chapter 2 Environment al Statement Addendum Figures, Figures 2.8.19 to 2.8.23. Figures 13.10.55, 13.10.65,			
				13.10.63, 13.10.68 and 13.10.97 superseded by Volume 2 Chapter 2 Environment al Statement Addendum Figures, Figures 2.8.19 to 2.8.23. Figures 13.10.55, 13.10.65, 13.10.90 to			
				13.10.63, 13.10.68 and 13.10.97 superseded by Volume 2 Chapter 2 Environment al Statement Addendum Figures, Figures 2.8.19 to 2.8.23. Figures 13.10.55, 13.10.65, 13.10.90 to 13.10.92			
				13.10.63, 13.10.68 and 13.10.97 superseded by Volume 2 Chapter 2 Environment al Statement Addendum Figures, Figures 2.8.19 to 2.8.23. Figures 13.10.55, 13.10.65, 13.10.90 to 13.10.92 superseded by Figures			
				13.10.63, 13.10.68 and 13.10.97 superseded by Volume 2 Chapter 2 Environment al Statement Addendum Figures, Figures 2.8.19 to 2.8.23. Figures 13.10.55, 13.10.65, 13.10.90 to 13.10.92 superseded by Figures 18.2 to 18.10			
				13.10.63, 13.10.68 and 13.10.97 superseded by Volume 2 Chapter 2 Environment al Statement Addendum Figures, Figures 2.8.19 to 2.8.23. Figures 13.10.55, 13.10.65, 13.10.90 to 13.10.92 superseded by Figures			
	<u>APP-</u> 223	Volume 2 Main Development Site Chapter 13 Landscape and Visual Figures 13.10.56 - 13.10.107		13.10.63, 13.10.68 and 13.10.97 superseded by Volume 2 Chapter 2 Environment al Statement Addendum Figures, Figures 2.8.19 to 2.8.23. Figures 13.10.55, 13.10.65, 13.10.90 to 13.10.92 superseded by Figures 18.2 to 18.10 in			

Building **better energy** together



NOT PROTECTIVELY MARKED

		Master Document List - Submissions	Made to	the Planning Ir	nspectorate	
Document	PINS		Versio		Submission	Changes to Plans (where applicable)
No.	Ref.	Document Title	n	Questions Volume 2 Figures 18.2 to 18.10	Date	
6.3	<u>APP-</u> 224	Volume 2 Main Development Site Chapter 14 Terrestrial Ecology and Ornithology	1	Superseded	27 May 2020	
6.3(A)	AS- 033	Volume 2 Main Development Site Chapter 14 Terrestrial Ecology and Ornithology	2	Latest	08 December	2020
6.3 14A	APP- 225	Appendix 14A Confidential Ecology Appendix CONFIDENTIAL	1	Latest	27 May 2020	
6.3 14A1	<u>APP-</u> 226	Appendix 14A1 - General Introduction	1	Latest	27 May 2020	
6.3 14A2	APP- 227	Appendix 14A2 - Designated Sites	1	Latest	27 May 2020	
6.3	<u>APP-</u> 228	Volume 2 Main Development Site Chapter 14 Terrestrial Ecology and Ornithology Appendix 14A2 - Designated Sites Annex 14A2.1: Figures 14A2.1 - 14A2.3	1	Latest	27 May 2020	
6.3 14A3	APP- 229	Appendix 14A3 - Plants and Habitats	1	Latest	27 May 2020	
6.3	<u>APP-</u> 230	Volume 2 Main Development Site Chapter 14 Terrestrial Ecology and Ornithology Appendix 14A3 - Plants and Habitats Annex 14A3.1: Figures 14A3.1 - 14A3.2	1	Latest	27 May 2020	
6.3 14A4	APP- 231	Appendix 14A4 Invertebrates	1	Latest	27 May 2020	
6.3	<u>APP-</u> 232	Volume 2 Main Development Site Chapter 14 Terrestrial Ecology and Ornithology Appendix 14A4 - Invertebrates	1	Latest	27 May 2020	
	APP-	Annex 14A4.1: Figures 14A4.1 - 14A4.3	1	Latast	27 May 2020	
6.3 14A5	<u>APP-</u>	Appendix 14A5 Amphibians Volume 2 Main Development Site Chapter 14 Terrestrial Ecology and Ornithology Appendix 14A5 - Amphibians	1	Latest Latest	27 May 2020	
6.3 1446	234 APP-	Annex 14A5.1: Figure 14A5.1	1	Latest	27 May 2020	
6.3 14A6	235 APP-	Appendix 14A6 Reptiles Volume 2 Main Development Site Chapter 14 Terrestrial Ecology and Ornithology Appendix 14A6 - Reptiles	1	Latest	27 May 2020	
6.3 1447	236 APP- 237	Annex 14A6.1: Figures 14A6.1 - 14A6.6	1	Latest	27 May 2020	
6.3 14A7 6.3 14A7	<u>APP-</u> 238	Appendix 14A7 Ornithology Part 1 of 2 Appendix 14A7 Ornithology Part 1 of 2	1	Latest	27 May 2020	
6.3	APP- 239	Volume 2 Main Development Site Chapter 14 Terrestrial Ecology and Ornithology Appendix 14A7 Ornithology Annex 14A7.1: Figures 14A7.1 - 14A7.13	1	Latest	27 May 2020	
6.3	APP- 240	Volume 2 Main Development Site Chapter 14 Terrestrial Ecology and Ornithology Appendix 14A7 Ornithology Annex 14A7.1: Figures 14A7.14 - 14A7.25	1	Latest	27 May 2020	
6.3	<u>APP-</u> 241	Volume 2 Main Development Site Chapter 14 Terrestrial Ecology and Ornithology Appendix 14A7 Ornithology Annex 14A7.1: Figures 14A7.26 - 14A7.31	1	Latest	27 May 2020	
6.3 14A8	APP- 242	Appendix 14A8 Bats Part 1 of 5	1	Latest	27 May 2020	
6.3 14A8	APP- 243	Appendix 14A8 Bats Part 2 of 5	1	Latest	27 May 2020	
6.3 14A8	APP- 244	Appendix 14A8 Bats Part 3 of 5	1	Latest	27 May 2020	
6.3 14A8	APP- 245	Appendix 14A8 Bats Part 4 of 5	1	Latest	27 May 2020	
6.3 14A8	APP- 246	Appendix 14A8 Bats Part 5 of 5	1	Latest	27 May 2020	
6.3 14A9	APP- 248	Appendix 14A9 Terrestrial Mammals	1	Latest	27 May 2020	
6.3	APP- 249	Volume 2 Main Development Site Chapter 14 Terrestrial Ecology and Ornithology Appendix 14A9 Terrestrial Mammals Annex 14A9.1: Figures 14A9.1 - 14A9.6	1	Latest	27 May 2020	
	APP-	_	1	Latest	27 May 2020	
6.3 14B1	250 APP-	Appendix 14B1 Plants and Habitats Synthesis Report	1	Latest	27 May 2020	
6.314B2	251	Appendix 14B2 Ornithology Synthesis Report	1	Latest _ Appendices 14C6B, 14C7B,	27 May 2020	
6.314C	<u>APP-</u> 252	Appendix 14C Protected Species		14C7B, 14C10,		



NOT PROTECTIVELY MARKED

		Master Document List - Submissions	Made to	the Planning In	spectorate	Changes to Plane (when
Document	PINS	Decument Title	Versio	Status	Submission	Changes to Plans (where applicable)
0.	Ref.	Document Title	n	Status 14C11 superseded	Date	
314C6B ()	_	Appendix 14C6B: Water Vole Method Statement	2	Latest	23 July 2021	
314C7B		Appendix 14C7B: Natterjack Toad Draft License	2	<u>Latest</u>	23 July 2021	
314C10 <u>()</u>	=	Appendix 14C10: Otter Method Statement	2	Latest	23 July 2021	
314C11 \)	_	Appendix 14C11: Deptford Pink Licensed Method Statement	2	Latest	23 July 2021	
3	APP- 253	Volume 2 Main Development Site Chapter 14 Terrestrial Ecology and Ornithology Appendix 14C1A Bat Mitigation Strategy Figures 14C1A.1 - 14C1A.14	1	Latest	27 May 2020	
3	<u>APP-</u> 254	Volume 2 Main Development Site Chapter 14 Terrestrial Ecology and Ornithology Appendix 14C1B Bat Method Statement Figures 14C1B.1 - 14C1B.12	1	Latest	27 May 2020	
.3	APP- 255	Volume 2 Main Development Site Chapter 14 Terrestrial Ecology and Ornithology Appendix 14C2A Reptile Mitigation Strategy Figures 14C2A.1 - 14C2A.18	1	Latest	27 May 2020	
.3 14C.3A	<u>APP-</u> 256	Annex 14C.3A - Badger Mitigation Strategy CONFIDENTIAL	1	Latest	27 May 2020	
3 14C.3B	APP- 257	Annex 14C.3B - Badger Draft Licence CONFIDENTIAL	1	Superseded	27 May 2020	
<u>3</u> 4C.3B(A)	_	Annex 14C.3B - Badger Draft Licence CONFIDENTIAL	2	<u>Latest</u>	23 July 2021	
.3 14C4	<u>APP-</u> 258	Appendix 14C4 Fen Meadow Compensation Study	1	Latest	27 May 2020	
.3 14C5	APP- 259	Appendix 14C5 Marsh Harrier Mitigation Area Feasibility Report	1	Latest	27 May 2020	
.3	<u>APP-</u> 260	Volume 2 Main Development Site Chapter 14 Terrestrial Ecology and Ornithology Appendix 14C6A Water Vole Mitigation Strategy Figures 14C6A.1 - 14C6A.8	1	Latest	27 May 2020	
.3	<u>APP-</u> 261	Volume 2 Main Development Site Chapter 14 Terrestrial Ecology and Ornithology Appendix 14C6B Water Vole Draft Licence Figures 14C6B.1 - 14C6B.8	1	Latest	27 May 2020	
.3	APP- 262	Volume 2 Main Development Site Chapter 14 Terrestrial Ecology and Ornithology Appendix 14C7A Natterjack Toad Mitigation Strategy Figures 14C7A.1 - 14C7A.5	1	Latest	27 May 2020	
.3	APP- 263	Volume 2 Main Development Site Chapter 14 Terrestrial Ecology and Ornithology Appendix 14C7B Natterjack Toad Draft Licence Figures 14C7B.1 - 14C7B.5	1	Latest	27 May 2020	
3 14C8	APP- 264	Appendix 14C8 Consultation Table	1	Latest	27 May 2020	
3 14D	APP- 265	Appendix 14D Off-site Developments Assessment	1	Latest	27 May 2020	
3 14E	APP- 266	Appendix 14E Biodiversity Net Gain Report	1	Superseded	27 May 2020	
3 14E(A)	REP 1-004	Appendix 14E Biodiversity Net Gain Report	2	Latest	12 May 2021	
3	APP- 267	Volume 2 Main Development Site Chapter 15 Amenity and Recreation	1	Latest	27 May 2020	
3 15A- 5J	APP- 268	Appendices 15A - 15J Part 1 of 3	1	Latest	27 May 2020	
3 15A- 5J	<u>APP-</u> 269	Appendices 15A - 15J Part 2 of 3	1	Latest	27 May 2020	
3 15A- 5J	<u>APP-</u> 270	Appendices 15A - 15J Part 3 of 3	1	Latest – Appendix 15I Superseded	27 May 2020	
3 15I (A)	REP 2-035	Appendix 15I: Rights of Way and Access Strategy	2	Superseded	2 June 2021	
3 15I (A)	REP 3-013	Appendix 15I: Rights of Way and Access Strategy	3	Latest	24 June 2021	
3	APP- 271	Volume 2 Main Development Site Chapter 15 Amenity and Recreation Figures 15.1 - 15.13	1	Latest	27 May 2020	
3	<u>APP-</u> 272	Volume 2 Main Development Site Chapter 16 Terrestrial Historic Environment	1	Latest	27 May 2020	
3 16A- 6H	APP- 273	Appendices 16A - 16H - Part 1 of 3	1	Latest	27 May 2020	
3 16A- 6H	APP- 274	Appendices 16A - 16H - Part 2 of 3	1	Latest	27 May 2020	
.3 16A-	APP-		1	Latest – Appendix 16H	27 May 2020	
5.3 16A- 16H	<u>APP-</u> <u>275</u>	Appendices 16A - 16H - Part 3 of 3		16H superseded		

Building better energy together



NOT PROTECTIVELY MARKED

		Master Document List - Submissions	Made to	the Planning Ir	spectorate	
Document	PINS		Versio		Submission	Changes to Plans (where applicable)
No.	Ref.	Document Title	n	by Volume 3 Chapter 2 Chapter 2 Environment al Statement Addendum Terrestrial Historic Environment Appendices 2.11.A	Date	
6.3 16D Ad	REP 3-017 APP-	Volume 2 Main Development Site Chapter 16 Terrestrial Historic Environment Appendix 16D: Evaluation Fieldwork Report Addenda – MDS3 and MDS4 Volume 2 Main Development Site Chapter 16 Terrestrial	1	Latest	24 June 2021 27 May 2020	
6.3	<u>276</u>	Historic Environment Figures 16.1 - 16.6 Volume 2 Main Development Site Chapter 17 Soils and	1	Latest	27 May 2020	
6.3	<u>APP-</u> <u>277</u>	Agriculture	1	Latest –	27 May 2020	
6.3 17A - 17C	<u>APP-</u> 278	Appendices 17A - 17C		Appendix 17C superseded	·	
6.3 17C (A)	REP 3-018	Volume 2 Main Development Site Chapter 17 Soils and Agriculture Appendix 17C: Outline Soil Management Plan	2	Latest	24 June 2021	
6.3	<u>APP-</u> 279	Volume 2 Main Development Site Chapter 17 Soils and Agriculture Figures 17.1 - 17.5	1	Latest	27 May 2020 27 May 2020	
6.3	<u>APP-</u> 280	Volume 2 Main Development Site Chapter 18 Geology and Land Quality				
6.318A	<u>APP-</u> 281	Appendix 18A Phase 2 Geo-environmental Interpretative Report Part 1 of 11	1	Latest	27 May 2020	
6.318A	<u>APP-</u> 282	Appendix 18A Phase 2 Geo-environmental Interpretative Report Part 2 of 11	1	Latest	27 May 2020	
6.318A	<u>APP-</u> 283	Appendix 18A Phase 2 Geo-environmental Interpretative Report Part 3 of 11	1	Latest	27 May 2020	
6.318A	<u>APP-</u> 284	Appendix 18A Phase 2 Geo-environmental Interpretative Report Part 4 of 11	1	Latest	27 May 2020	
6.318A	<u>APP-</u> 285	Appendix 18A Phase 2 Geo-environmental Interpretative Report Part 5 of 11	1	Latest	27 May 2020	
6.318A	APP- 286	Appendix 18A Phase 2 Geo-environmental Interpretative Report Part 6 of 11	1	Latest	27 May 2020	
6.318A	<u>APP-</u> 287	Appendix 18A Phase 2 Geo-environmental Interpretative Report Part 7 of 11	1	Latest	27 May 2020	
6.318A	<u>APP-</u> 288	Appendix 18A Phase 2 Geo-environmental Interpretative Report Part 8 of 11	1	Latest	27 May 2020	
6.318A	APP- 289	Appendix 18A Phase 2 Geo-environmental Interpretative Report Part 9 of 11	1	Latest	27 May 2020	
6.318A	<u>APP-</u> 290	Appendix 18A Phase 2 Geo-environmental Interpretative Report Part 10 of 11	1	Latest	27 May 2020	
6.318A	APP- 291	Appendix 18A Phase 2 Geo-environmental Interpretative Report Part 11 of 11	1	Latest	27 May 2020	
6.318A	<u>APP-</u> 292	Appendix F of Appendix 18A - Summary of Terrestrial Surface Water Quality Monitoring CONFIDENTIAL	1	Withdrawn	27 May 2020	
6.318A	APP- 293	Appendix F of Appendix 18A - Ground Investigation on Sizewell C Construction Site Area and Associated Development Part 1 of 2 CONFIDENTIAL	1	Withdrawn	27 May 2020	
6.318A	<u>APP-</u> 294	Appendix F of Appendix 18A - Ground Investigation on Sizewell C Construction Site Area and Associated Development Part 2 of 2 CONFIDENTIAL	1	Withdrawn	27 May 2020	
6.318A	<u>APP-</u> 295	Appendix L of Appendix 18A - Pre-existing Geotechnical Data Synthesis and Interpretative Report CONFIDENTIAL	1	Withdrawn	27 May 2020	

Building better energy together



NOT PROTECTIVELY MARKED

		Master Document List - Submissions	Widde to			Changes to Plans (where
Document No.	PINS Ref.	Document Title	Versio n	Status	Submission Date	applicable)
5.3 18B - 18E	APP- 296	Appendices 18B - 18E	1	Latest	27 May 2020	
6.3	<u>APP-</u> 297	Volume 2 Main Development Site Chapter 19 Groundwater and Surface Water	1	Latest	27 May 2020	
6.3 19A	<u>APP-</u> 298	Appendix 19A Groundwater and Surface Water: Numerical Modelling Report Part 1 of 6	1	Latest	27 May 2020	
6.3 19A	APP- 299	Appendix 19A Groundwater and Surface Water: Numerical Modelling Report Part 2 of 6	1	Latest	27 May 2020	
6.3 19A	<u>APP-</u> 300	Appendix 19A Groundwater and Surface Water: Numerical Modelling Report Part 3 of 6	1	Latest	27 May 2020	
6.3 19A	<u>APP-</u> <u>301</u>	Appendix 19A Groundwater and Surface Water: Numerical Modelling Report Part 4 of 6	1	Latest	27 May 2020	
6.3 19A	<u>APP-</u> 302	Appendix 19A Groundwater and Surface Water: Numerical Modelling Report Part 5 of 6	1	Latest	27 May 2020	
6.3 19A	<u>APP-</u> 303	Appendix 19A Groundwater and Surface Water: Numerical Modelling Report Part 6 of 6	1	Latest	27 May 2020	
6.3 19B	<u>APP-</u> <u>304</u>	Appendix 19B: Sizewell C Conceptual Site Model of the Hydrogeological Regime Part 1 of 5	1	Latest	27 May 2020	
6.3 19B	<u>APP-</u> <u>305</u>	Appendix 19B: Sizewell C Conceptual Site Model of the Hydrogeological Regime Part 2 of 5	1	Latest	27 May 2020	
6.3 19B	<u>APP-</u> <u>306</u>	Appendix 19B: Sizewell C Conceptual Site Model of the Hydrogeological Regime Part 3 of 5	1	Latest	27 May 2020 27 May 2020	
6.3 19B	<u>APP-</u> <u>307</u>	Appendix 19B: Sizewell C Conceptual Site Model of the Hydrogeological Regime Part 4 of 5	1	Latest	27 May 2020	
6.3 19B	<u>APP-</u> 308	Appendix 19B: Sizewell C Conceptual Site Model of the Hydrogeological Regime Part 5 of 5	1	Latest –	27 May 2020	
6.3 19C- 19F	<u>APP-</u> 309	Appendices 19C - 19F		Appendix 19F superseded by Volume 3 Chapter 2 Environment al Statement Addendum Appendix 2.14.A		
6.3	<u>APP-</u> 310	Volume 2 Main Development Site Chapter 19 Groundwater and Surface Water Figures 19.1 - 19.3	1	Latest	27 May 2020	
6.3	<u>APP-</u> 311	Volume 2 Main Development Site Chapter 20 Coastal Geomorphology and Hydrodynamics	1	Latest	27 May 2020	
6.3 20A	<u>APP-</u> 312	Appendix 20A Coastal Geomorphology and Hydrodynamics: Synthesis for Environmental Impact Assessment	1	Latest	27 May 2020	
J.U ZUN	APP-	Volume 2 Main Development Site Chapter 20 Coastal	1	Latest	27 May 2020	
5.3	313 APP-	Geomorphology and Hydrodynamics Figure 20.1 Volume 2 Main Development Site Chapter 21 Marine	1	Superseded	27 May 2020	
6.3 8.2(A)	314 AS-	Water Quality and Sediments Volume 2 Main Development Site Chapter 21 Marine Water Quality and Sediments	2	Latest	08 December 2	2020
6.3(A) 6.3 21A-	034 APP-	Water Quality and Sediments	1	Latest	27 May 2020	
21F 3.3	315 APP- 316	Appendices 21A - 21F Volume 2 Main Development Site Chapter 21 Marine Water Quality and Sediments Figures 21.1 - 21.8	1	Latest	27 May 2020	
5.3	<u>APP-</u> 317	Volume 2 Main Development Site Chapter 22 Marine Ecology and Fisheries	1	Superseded	27 May 2020	
5.3(A)	<u>AS-</u> 035	Volume 2 Main Development Site Chapter 22 Marine Ecology and Fisheries	2	Latest	08 December	2020
6.3 22A	APP- 318	Appendix 22A - Sizewell Characterisation Report - Phytoplankton: Edition 2	1	Latest	27 May 2020	
6.3 22B	<u>APP-</u> 319	Appendix 22B - Sizewell Zooplankton Characterisation: 2008-2012	1	Latest	27 May 2020	

Building better energy together



NOT PROTECTIVELY MARKED

				the Planning In		Changes to Plans (where
Document No.	PINS Ref.	Document Title	Versio n	Status	Submission Date	applicable)
5.3 22C	APP- 320	Appendix 22C - Sizewell Benthic Ecology Characterisation	1	Latest	27 May 2020	
6.3 22D	APP- 321	Appendix 22D - Sizewell Characterisation Report - Fish	1	Latest	27 May 2020	
6.3 22E	APP- 322	Appendix 22E - Sizewell Marine Mammals Characterisation	1	Latest	27 May 2020	
6.3 22F	<u>APP-</u> 323	Appendix 22F - Review of Commercial and Recreational Fisheries activity in the vicinity of Sizewell Power Station: Edition 3	1	Latest	27 May 2020	
5.3 22G	<u>APP-</u> 324	Appendix 22G - Predictions of Entrainment by Sizewell C in Relation to Adjacent Fish and Invertebrate Populations	1	Latest	27 May 2020	
6.3 22H	<u>APP-</u> 325	Appendix 22H - Modelling the Effect of Sizewell C Entrainment on the Phytoplankton of Sizewell B	1	Latest	27 May 2020	
6.3 221	<u>APP-</u> 326	Appendix 22I - Sizewell C Impingement Predictions Based Upon Specific Cooling Water System Design	1	Latest	27 May 2020	
6.3 22J	<u>APP-</u> 327	Appendix 22J - Modelling of Sediment Dispersion of Dredge Material for SZC Construction and Operation	1	Latest	27 May 2020	
5.3 22K	<u>APP-</u> 328	Appendix 22K - Sizewell C: Site Characterisation for the Disposal of Material Associated with Drilling and Dredging	1	Latest	27 May 2020	
6.3 22L	APP- 329	Appendix 22L - Underwater Noise Effects Assessment for Sizewell C: Edition 2	1	Latest	27 May 2020	
6.3 22M	APP- 330	Appendix 22M - Sizewell C Marine Ecology and Fisheries Final Scoping Report. Edition 2	1	Latest	27 May 2020	
6.3 22N	<u>APP-</u> 331	Appendix 22N - Sizewell C Draft Marine Mammal Mitigation Protocol (MMMP)	1	Superseded	27 May 2020	
6.3 22N(A)	_	Appendix 22N - Sizewell C Draft Marine Mammal Mitigation Protocol (MMMP)	2	Latest	24 June 2021	
6.3 220	<u>APP-</u> 332	Appendix 22O - Eels Regulations Compliance Assessment	1	Latest	27 May 2020	
6.3	APP- 333	Volume 2 Main Development Site Chapter 22 Marine Ecology and Fisheries Figures 22.1 - 22.16	1	Latest	27 May 2020	
5.3	APP- 334	Volume 2 Main Development Site Chapter 23 Marine Historic Environment	1	Latest	27 May 2020	
6.3 23A- 23C	APP- 335	Appendices 23A - 23C	1	Latest	27 May 2020	
6.3	<u>APP-</u> 336	Volume 2 Main Development Site Chapter 23 Marine Historic Environment Figure 23.1 - 23.3	1	Latest – Figure 23.1 superseded by Volume 2 Chapter 2 Environment al Statement Addendum Figures, Figure 2.18.1	27 May 2020	
6.3	APP- 337	Volume 2 Main Development Site Chapter 24 Marine Navigation	1	Latest	27 May 2020	
6.3 24A- 24V	APP- 338	Appendices 24A - 24B	1	Latest	27 May 2020	
6.3	APP- 339	Volume 2 Main Development Site Chapter 24 Marine Navigation Figures 24.1 - 24.4	1	Latest	27 May 2020	
5.3	<u>APP-</u> <u>340</u>	Volume 2 Main Development Site Chapter 25 Radiological Considerations	1	Latest	27 May 2020	
6.3 25A- 25C	<u>APP-</u> <u>341</u>	Appendices 25A - 25C	1	Latest	27 May 2020	
6.3	<u>APP-</u> 342	Volume 2 Main Development Site Chapter 26 Climate Change	1	Latest	27 May 2020	
6.3 26A- 26B	APP- 343	Appendices 26A - 26B	1	Latest	27 May 2020	

Building **better energy** together



NOT PROTECTIVELY MARKED

		Master Document List - Submissions	Made to	the Planning In	spectorate	Observed Black
Document No.	PINS Ref.	Document Title	Versio n	Status	Submission Date	Changes to Plans (where applicable)
6.3	<u>APP-</u> 344	Volume 2 Main Development Site Chapter 27 Major Accidents and Disasters	1	Latest	27 May 2020	
6.3 27A	APP- 345	Appendix 27A Sizewell C Project Environmental Risk Record	1	Latest	27 May 2020	
6.3	APP- 346	Volume 2 Main Development Site Chapter 28 Health and Wellbeing	1	Latest	27 May 2020	
6.3 28A- 28C	<u>APP-</u> 347	Appendices 28A - 28C	1	Latest	27 May 2020	
6.4	APP- 348	Volume 3 Northern Park and Ride Chapter 1 Introduction	1	Latest	27 May 2020	
6.4	<u>APP-</u> 349	Volume 3 Northern Park and Ride Chapter 1 Introduction Figures 1.1 - 1.2	1	Latest	27 May 2020	
6.4	<u>APP-</u> 350	Volume 3 Northern Park and Ride Chapter 2 Description of the Northern Park and Ride	1	Superseded by Volume 3 Chapter 3 Environment al Statement Addendum Description of Development Appendix 3.2.A	27 May 2020	
6.4 2A	<u>APP-</u> 351	Appendix 2A Proposed Development Drawings	1	Latest	27 May 2020	
6.4	APP- 352	Volume 3 Northern Park and Ride Chapter 2 Description of the Northern Park and Ride Figures 2.1 - 2.6	1	Latest	27 May 2020	
6.4	<u>APP-</u> <u>353</u>	Volume 3 Northern Park and Ride Chapter 3 Alternatives and Design Evolution	1	Latest	27 May 2020	
6.4	<u>APP-</u> 354	Volume 3 Northern Park and Ride Chapter 4 Noise and Vibration	1	Latest	27 May 2020	
6.4 4A	<u>APP-</u> <u>355</u>	Appendix 4A Construction and Operational Noise Assessment	1	Latest	27 May 2020	
6.4	<u>APP-</u> <u>356</u>	Volume 3 Northern Park and Ride Chapter 1 Introduction Figures 1.1 - 1.2	1	Latest	27 May 2020	
6.4	<u>APP-</u> <u>357</u>	Volume 3 Northern Park and Ride Chapter 5 Air Quality	1	Latest	27 May 2020	
6.4 5A	<u>APP-</u> <u>358</u>	Appendix 5A Dust Risk Assessment for Northern Park and Ride	·	Latest	27 May 2020	
6.4	<u>APP-</u> 359	Volume 3 Northern Park and Ride Chapter 5 Air Quality Figure 5.1	1	Latest	27 May 2020	
6.4	<u>APP-</u> 360	Volume 3 Northern Park and Ride Chapter 6 Landscape and Visual	1	Latest	27 May 2020	
6.4 6A-6B	<u>APP-</u> <u>361</u>	Appendices 6A - 6B	1	Latest	27 May 2020	
6.4	<u>APP-</u> <u>362</u>	Volume 3 Northern Park and Ride Chapter 6 Landscape and Visual Figures 6.1 - 6.14	1	Latest	27 May 2020	
6.4	APP- 363	Volume 3 Northern Park and Ride Chapter 7 Terrestrial Ecology and Ornithology	1	Latest	27 May 2020	
6.4 7A	<u>APP-</u> 364	Appendix 7A Ecological Baseline and Method Statements	1	Latest	27 May 2020	
6.4	APP- 365	Volume 3 Northern Park and Ride Chapter 7 Terrestrial Ecology and Ornithology Appendix 7A Ecological Baseline and Method Statement Annex 7A.1: Figures 7.1 - 7.9	1	Latest	27 May 2020	
6.4	APP- 366	Volume 3 Northern Park and Ride Chapter 8 Amenity and Recreation	1	Latest	27 May 2020	
6.4	<u>APP-</u> 367	Volume 3 Northern Park and Ride Chapter 8 Amenity and Recreation Figure 8.1	1	Latest	27 May 2020	
6.4	APP- 368	Volume 3 Northern Park and Ride Chapter 9 Terrestrial Historic Environment	1	Latest	27 May 2020	
6.4 9A-9D	<u>APP-</u> <u>369</u>	Appendices 9A - 9D	1	Latest	27 May 2020	
6.4	<u>APP-</u> <u>370</u>	Volume 3 Northern Park and Ride Chapter 9 Terrestrial Historic Environment Figures 9.1 - 9.3	1	Latest	27 May 2020	

Building better energy together



NOT PROTECTIVELY MARKED

Master Document List - Submissions Made to the Planning Inspectorate Changes to Plans (wh							
Document No.	PINS Ref.	Document Title	Versio n	Status	Submission Date	applicable)	
5.4	APP- 371	Volume 3 Northern Park and Ride Chapter 10 Soils and Agriculture	1	Latest	27 May 2020		
.4 10A	APP- 372	Appendix 10A Agricultural Land Classification	1	Latest	27 May 2020		
6.4	APP- 373	Volume 3 Northern Park and Ride Chapter 10 Soils and Agriculture Figures 10.1 - 10.5	1	Latest	27 May 2020		
5.4	APP- 374	Volume 3 Northern Park and Ride Chapter 11 Geology and Land Quality	1	Latest	27 May 2020		
6.4 11A- 1C	APP- 375	Appendices 11A-11C	1	Latest	27 May 2020		
6.4	APP- 376	Volume 3 Northern Park and Ride Chapter 12 Groundwater and Surface Water	1	Latest	27 May 2020		
5.4	<u>APP-</u> 377	Volume 3 Northern Park and Ride Chapter 12 Groundwater and Surface Water Figure 12.1	1	Latest	27 May 2020		
5.5	APP- 378	Volume 4 Southern Park and Ride Chapter 1 Introduction	1	Latest	27 May 2020		
6.5	APP- 379	Volume 4 Southern Park and Ride Chapter 1 Introduction Figures 1.1 - 1.2	1	Latest	27 May 2020		
3.5	APP-	Volume 4 Southern Park and Ride Chapter 2	1	Superseded by Volume 3 Chapter 3 Environment al Statement Addendum Description of Development Appendix	27 May 2020		
5.52A	380 APP- 381	Description of the Southern Park and Ride Appendix 2A	1	4.2.A Latest	27 May 2020		
6.5	<u>APP-</u> 382	Volume 4 Southern Park and Ride Chapter 2 Description of the Southern Park and Ride Figures 2.1 - 2.6	1	Latest – Figures 2.1, 2.4, 2.5 and 2.6 superseded by Volume 2 Chapter 4 Environment al Statement Addendum Figures 4.2.2 to 4.2.5	27 May 2020		
5.5	APP- 383	Volume 4 Southern Park and Ride Chapter 3 Alternatives and Design Evolution	1	Latest	27 May 2020		
.5	APP- 384	Volume 4 Southern Park and Ride Chapter 4 Noise and Vibration	1	Latest	27 May 2020		
.5 4A	<u>APP-</u> 385	Appendix 4A Construction and Operational Noise Assessment	1	Latest	27 May 2020		
5.5	<u>APP-</u> 386	Volume 4 Southern Park and Ride Chapter 4 Noise and Vibration Figures 4.1 - 4.7	1	Latest	27 May 2020		
).5	APP- 387	Volume 4 Southern Park and Ride Chapter 5 Air Quality	1	Latest	27 May 2020		
6.5 5A	<u>APP-</u> 388	Appendix 5A Dust Risk Assessment for Southern Park and Ride	1	Latest	27 May 2020		
6.5 6.5	APP- 389	Volume 4 Southern Park and Ride Chapter 5 Air Quality Figure 5.1	1	Latest	27 May 2020		
).5).5	APP- 390	Volume 4 Southern Park and Ride Chapter 6 Landscape and Visual	1	Latest	27 May 2020		
6.5 6A-6B	<u>APP-</u> 391	Appendices 6A - 6B	1	Latest	27 May 2020		
6.5 6A-6B 6.5	APP- 392	Volume 4 Southern Park and Ride Chapter 6 Landscape and Visual Figures 6.1 - 6.12	1	Latest	27 May 2020		
5.5 6.5	APP- 393	Volume 4 Southern Park and Ride Chapter 6 Landscape and Visual Figures 6.13 - 6.16	1	Latest	27 May 2020		
5.5	<u>APP-</u> 394	Volume 4 Southern Park and Ride Chapter 7 Terrestrial Ecology and Ornithology	1	Latest	27 May 2020		

Building better energy together





Document	PINS		Versio		Submingion	Changes to Plans (where applicable)
Document No.	Ref.	Document Title	n	Status	Submission Date	applicable)
6.5 7A	<u>APP-</u> 395	Appendix 7A Ecological Baseline and Method Statements	1	Latest	27 May 2020	
6.5	<u>APP-</u> 396	Volume 4 Southern Park and Ride Chapter 7 Terrestrial Ecology and Ornithology Appendix 7A Ecological Baseline and Method Statement Annex 7A.1: Figures 7.1 - 7.13	1	Latest	27 May 2020	
6.5	<u>APP-</u> 397	Volume 4 Southern Park and Ride Chapter 8 Amenity and Recreation	1	Latest	27 May 2020	
6.5	<u>APP-</u> 398	Volume 4 Southern Park and Ride Chapter 8 Amenity and Recreation Figure 8.1	1	Latest	27 May 2020	
6.5	<u>APP-</u> 399	Volume 4 Southern Park and Ride Chapter 9 Terrestrial Historic Environment	1	Latest	27 May 2020	
	APP-	Assessations OA OD	1	Latest	27 May 2020	
6.5 9A-9D 6.5	400 APP- 401	Appendices 9A - 9D Volume 4 Southern Park and Ride Chapter 9 Terrestrial Historic Environment Figures 9.1 - 9.3	1	Latest	27 May 2020	
6.5	<u>APP-</u> 402	Volume 4 Southern Park and Ride Chapter 10 Soils and Agriculture	1	Latest	27 May 2020	
6.5 10A	APP- 403	Appendix 10A Agricultural Land Classification	1	Latest	27 May 2020	
6.5	APP- 404	Volume 4 Southern Park and Ride Chapter 10 Soils and Agriculture Figures 10.1 - 10.4	1	Latest	27 May 2020	
6.5	<u>APP-</u> 405	Volume 4 Southern Park and Ride Chapter 11 Geology and Land Quality	1	Latest	27 May 2020	
6.511A- 11C	APP- 406	Appendices 11A - 11C	1	Latest	27 May 2020	
6.5	<u>APP-</u> 407	Volume 4 Southern Park and Ride Chapter 12 Groundwater and Surface Water	1	Latest	27 May 2020	
6.6	<u>APP-</u> 408	Volume 4 Southern Park and Ride Chapter 12 Groundwater and Surface Water Figure 12.1	1	Latest	27 May 2020	
6.6	APP- 409	Volume 5 Two Village Bypass Chapter 1 Introduction	1	Latest	27 May 2020	
6.6	<u>APP-</u> 410	Volume 5 Two Village Bypass Chapter 1 Introduction Figures 1.1 - 1.3	1	Latest	27 May 2020	
6.6	<u>APP-</u> 411	Volume 5 Two Village Bypass Chapter 2 Description of Two Village Bypass	1	Superseded by Volume 3 Chapter 3 Environment al Statement Addendum Description of Development Appendix 5.2.A	27 May 2020	
6.62A	APP- 412	Appendix 2A Proposed Development Drawings	1	Latest	27 May 2020	
6.6	<u>APP-</u> 413	Volume 5 Two Village Bypass Chapter 2 Description of Two Village Bypass Figures 2.1 - 2.6	1	Superseded by Volume 2 Chapter 5 Environment al Statement Addendum Figures 5.2.2 to 5.2.7	27 May 2020	
6.6	<u>APP-</u> 414	Volume 5 Two Village Bypass Chapter 3 Alternatives and Design Evolution	1	Latest	27 May 2020	
	APP-	Volume 5 Two Village Bypass Chapter 4 Noise and	1	Latest	27 May 2020	
6.6	415 APP-	Vibration	1	Latest	27 May 2020	
6.6 8.6	416 APP-	Appendices 4A - 4B Volume 5 Two Village Bypass Chapter 4 Noise and Vibration Figures 4.1	1	Latest	27 May 2020	
6.6	417 APP-	Valuras 5 Tura Villaga Burasa Chaptar 5 Air Quality	1	Latest	27 May 2020	
6.6 6.6 5A	<u>APP-</u> 419	Volume 5 Two Village Bypass Chapter 5 Air Quality Appendix 5A Dust Risk Assessment for Two Village Bypass	1	Latest	27 May 2020	
6.6 5A 6.6	<u>APP-</u> 420	Bypass Volume 5 Two Village Bypass Chapter 5 Air Quality Figure 5.1	1	Latest	27 May 2020	

Building better energy together



NOT PROTECTIVELY MARKED

		Master Document List - Submissions	Made to	the Planning In	spectorate	
Document No.	PINS Ref.	Document Title	Versio	Status	Submission Date	Changes to Plans (where applicable)
6.6	APP- 421	Volume 5 Two Village Bypass Chapter 6 Landscape and Visual	n 1	Latest	27 May 2020	
6.6 6A-6B	APP- 422	Appendices 6A - 6B	1	Latest	27 May 2020	
6.6	APP- 423	Volume 5 Two Village Bypass Chapter 6 Landscape and Visual Figures 6.1 - 6.12	1	Latest	27 May 2020	
6.6	APP- 424	Volume 5 Two Village Bypass Chapter 6 Landscape and Visual Figures 6.13 - 6.16	1	Latest	27 May 2020	
6.6	APP- 425	Volume 5 Two Village Bypass Chapter 7 Terrestrial Ecology and Ornithology	1	Latest	27 May 2020	
6.6 7A	<u>APP-</u> 426	Appendix 7A Ecological Baseline and Method Statements	1	Latest – Annex 7A.4 superseded by Biodiversity Net Gain Report – Two Village Bypass (Doc Ref. 9.6)	27 May 2020	
6.6	APP- 427	Volume 5 Two Village Bypass Chapter 7 Terrestrial Ecology and Ornithology Appendix 7A Ecological Baseline and Method Statement Annex 7A.1: Figures 7.1 - 7.15	1	Latest	27 May 2020	
6.6 7A.5A	<u>APP-</u> 428	Annex 7A.5A Draft Badger Licence Method Statement CONFIDENTIAL	1	Superseded	27 May 2020	
6.6 7A.5A (A)	_	Annex 7A.5A Draft Badger Licence Method Statement CONFIDENTIAL	2	<u>Latest</u>	23 July 2021	
6.6 7A.5B	_	Annex 7A.5B Draft Water Vole Licence Method Statement	2	<u>Latest</u>	23 July 2021	
6.6	<u>APP-</u> <u>429</u>	Volume 5 Two Village Bypass Chapter 8 Amenity and Recreation	1	Latest	27 May 2020	
6.6 8A	APP- 430	Appendix 8A Tranquillity Assessment using the Natural Tranquillity Method	1	Latest	27 May 2020	
6.6	<u>APP-</u> <u>431</u>	Volume 5 Two Village Bypass Chapter 8 Amenity and Recreation Figures 8.1 - 8.2	1	Latest	27 May 2020	
6.6	<u>APP-</u> 432	Volume 5 Two Village Bypass Chapter 9 Terrestrial Historic Environment	1	Latest	27 May 2020	
			1	Latest – Appendix 9C is	27 May 2020	
6.6 9A-9D	<u>APP-</u> <u>433</u>	Appendices 9A - 9D		superseded by the below		
6.6 9C(A)	REP 3-020	Volume 5 Two Village Bypass Chapter 9 Terrestrial Historic Environment Appendix 9C: Geophysical Survery Report	2	Latest	24 June 2021	
6.6	APP- 434	Volume 5 Two Village Bypass Chapter 9 Terrestrial Historic Environment Figures 9.1 - 9.4	1	Latest	27 May 2020	
6.6	APP- 435	Volume 5 Two Village Bypass Chapter 10 Soils and Agriculture	1	Latest	27 May 2020	
6.6 10A	APP- 436	Appendix 10A Agricultural Land Classification Report	1	Latest	27 May 2020	
6.6	<u>APP-</u> 437	Volume 5 Two Village Bypass Chapter 10 Soils and Agriculture Figures 10.1 - 10.5	1	Superseded by Volume 2 Chapter 5 Environment al Statement Addendum Figures 5.9.2 to 5.9.5	27 May 2020	
6.6	APP- 438	Volume 5 Two Village Bypass Chapter 11 Geology and Land Quality	1	Latest	27 May 2020	
6.6 11A- 11C	APP- 439	Appendices 11A - 11C Part 1 of 2	1	Latest	27 May 2020	
6.6 11A- 11C	APP- 440	Appendices 11A - 11C Part 2 of 2	1	Latest	27 May 2020	
6.6	APP- 441	Volume 5 Two Village Bypass Chapter 12 Groundwater and Surface Water	1	Latest	27 May 2020	

Building better energy together



NOT PROTECTIVELY MARKED

		Master Document List - Submissions	Made to	the Planning In	spectorate	
Document No.	PINS Ref.	Document Title	Versio n	Status	Submission Date	Changes to Plans (where applicable)
6.6 12A	APP- 442	Appendix 12A Two Village Bypass River Corridor Survey	1	Latest	27 May 2020	
6.6	APP- 443	Volume 5 Two Village Bypass Chapter 12 Groundwater and Surface Water Figure 12.1	1	Latest	27 May 2020	
6.7	APP- 444	Volume 6 Sizewell Link Road Chapter 1 Introduction	1	Latest	27 May 2020	
6.7	APP- 445	Volume 6 Sizewell Link Road Chapter 1 Introduction Figures 1.1 - 1.4	1	Latest	27 May 2020	
6.7	<u>APP-</u> 446	Volume 6 Sizewell Link Road Chapter 2 Description of Sizewell Link Road	1	Superseded by Volume 3 Chapter 3 Environment al Statement Addendum Description of Development Appendix 6.2.A	27 May 2020	
6.7 2A	<u>APP-</u> 447	Volume 6 Sizewell Link Road Chapter 2 Description of Sizewell Link Road. Appendix 2A	1	Latest	27 May 2020	
6.7 2A	<u>APP-</u> 448	Volume 6 Sizewell Link Road Chapter 2 Description of Sizewell Link Road Appendix 2A	1	Latest	27 May 2020	
6.7	<u>APP-</u> 449	Volume 6 Sizewell Link Road Chapter 2 Description of the Sizewell link road Figures 2.1 - 2.11	1	Superseded by Volume 2 Chapter 6 Environment al Statement Addendum Figures 6.2.2 to 6.2.12	27 May 2020	
6.7	APP- 450	Volume 6 Sizewell Link Road Chapter 3 Alternatives and Design Evolution	1	Latest	27 May 2020	
6.7	<u>APP-</u> 451	Volume 6 Sizewell Link Road Chapter 4 Noise and Vibration	1	Latest	27 May 2020	
6.7 4A-4B	<u>APP-</u> 452	Appendices 4A - 4B	1	Latest	27 May 2020	
6.7	<u>APP-</u> <u>453</u> APP-	Volume 6 Sizewell Link Road Chapter 4 Noise and Vibration Figures 4.1 - 4.2	1	Latest	27 May 2020 27 May 2020	
6.7	454	Volume 6 Sizewell Link Road Chapter 5 Air Quality	1	Latest	27 May 2020	
6.7 5A	<u>APP-</u> <u>455</u>	Appendix 5A Dust Risk Assessment for Sizewell Link Road	1	Latest	27 May 2020	
6.7	<u>APP-</u> <u>456</u>	Volume 6 Sizewell Link Road Chapter 5 Air Quality Figure 5.1				
6.7	<u>APP-</u> <u>457</u>	Volume 6 Sizewell Link Road Chapter 6 Landscape and Visual	1	Latest	27 May 2020	
6.7 6A-6B	<u>APP-</u> 458	Appendices 6A - 6B	1	Latest	27 May 2020	
6.7	<u>APP-</u> 459	Volume 6 Sizewell Link Road Chapter 6 Landscape and Visual Figures 6.1 - 6.13 Volume 6 Sizewell Link Road Chapter 6 Landscape and	1	Latest	27 May 2020 27 May 2020	
6.7	<u>APP-</u> <u>460</u>	Visual Figures 6.14 - 6.19	1	Latest	27 May 2020 27 May 2020	
6.7	<u>APP-</u> <u>461</u>	Volume 6 Sizewell Link Road Chapter 7 Terrestrial Ecology and Ornithology			,	
6.7 7A	<u>APP-</u> 462	Appendix 7A Ecological Baseline and Method Statements	1	Latest - Annex 7A.4 superseded by Biodiversity Net Gain Report – Sizewell link road (Doc Ref. 9.5)	27 May 2020	
6.7	APP- 463	Volume 6 Sizewell Link Road Chapter 7 Terrestrial Ecology and Ornithology Appendix 7A Ecological Baseline and Method Statements Annex 7A.1: Figures 7.1 - 7.18	1	Latest	27 May 2020	

Building better energy together



NOT PROTECTIVELY MARKED

		Master Document List - Submissions	Made to	the Planning In	spectorate	
Document No.	PINS Ref.	Document Title	Versio n	Status	Submission Date	Changes to Plans (where applicable)
6.7	<u>APP-</u> 464	Volume 6 Sizewell Link Road Chapter 8 Amenity and Recreation	1	Latest	27 May 2020	'
6.7 8A	<u>APP-</u> 465	Appendix 8A Tranquillity Assessment using the Natural Tranquillity Method	1	Latest	27 May 2020	
6.7	<u>APP-</u> 466	Volume 6 Sizewell Link Road Chapter 8 Amenity and Recreation Figures 8.1 - 8.2	1	Latest	27 May 2020	
6.7	<u>APP-</u> 467	Volume 6 Sizewell Link Road Chapter 9 Terrestrial Historic Environment	1	Latest	27 May 2020	
			1	Latest – Appendix 9D is	27 May 2020	
6.7 9A-9D	<u>APP-</u> 468	Appendices 9A-9D Volume 6 Sizewell Link Road Chapter 9 Terrestrial	2	superseded by the below Latest	24 June 2021	
6.7 9D (A)	REP 3-021	Historic Environment Appendix 9D: Evaluation Fieldwork Report Volume 6 Sizewell Link Road Chapter 9 Terrestrial		Latest	23 July 2021	
6.7 9D Ad	<u>-</u>	Historic Environment Appendix 9D: Evaluation Fieldwork Report Addendum	1	Latest	23 July 2021	
6.7	<u>APP-</u> <u>469</u>	Volume 6 Sizewell Link Road Chapter 9 Terrestrial Historic Environment Figures 9.1A - 9.4B	1	Latest	27 May 2020 27 May 2020	
6.7	<u>APP-</u> <u>470</u>	Volume 6 Sizewell Link Road Chapter 10 Soils and Agriculture	1			
6.710A	<u>APP-</u> <u>471</u>	Appendix 10A Sizewell link road Agricultural Land Classification Report	1	Latest	27 May 2020	
6.7	<u>APP-</u> 472	Volume 6 Sizewell Link Road Chapter 10 Soils and Agriculture Figures 10.1 - 10.5	1	Superseded by Volume 2 Chapter 6 Environment al Statement Addendum Figures 6.9.1 to 6.9.5	27 May 2020	
6.7	<u>APP-</u> <u>473</u>	Volume 6 Sizewell Link Road Chapter 11 Geology and Land Quality	1	Latest	27 May 2020	
6.711A- 11C	<u>APP-</u> 474	Appendices 11A - 11C Part 1 of 2	1	Latest	27 May 2020	
6.711A- 11C	<u>APP-</u> 475	Appendices 11A - 11C Part 2 of 2	1	Latest	27 May 2020	
6.7	APP- 476	Volume 6 Sizewell Link Road Chapter 12 Groundwater and Surface Water	1	Latest	27 May 2020	
6.7	APP- 477	Volume 6 Sizewell Link Road Chapter 12 Groundwater and Surface Water Figure 12.1	1	Latest	27 May 2020	
6.8	<u>APP-</u> 478	Volume 7 Yoxford Roundabout and Other Highway Improvements Chapter 1 Introduction	1	Latest	27 May 2020	
6.8	<u>APP-</u> 479	Volume 7 Yoxford Roundabout and Other Highway Improvements Chapter 1 Introduction Figures 1.1 - 1.13	1	Latest	27 May 2020	
6.8	<u>APP-</u> 480	Volume 7 Yoxford Roundabout and Other Highway Improvements Chapter 2 Description of Yoxford Roundabout and Other Highway Improvements	1	Latest	27 May 2020	
6.82A-2B	APP- 481	Appendices 2A - 2B	1	Latest	27 May 2020	
6.8	<u>APP-</u> 482	Volume 7 Yoxford Roundabout and Other Highway Improvements Chapter 2 Description of Yoxford Roundabout and Other Highway Improvements Figures 2.1 - 2.7	1	Latest – Figure 2.1 superseded	27 May 2020	
6.14(A)	REP 2-039	Volume 7 Yoxford Roundabout and Other Highway Improvements Chapter 2 Description of Yoxford Roundabout and Other Highway Improvements Figure 2.1 – 2.7	2	Latest	2 June 2021	
6.8	<u>APP-</u> 483	Volume 7 Yoxford Roundabout and Other Highway Improvements Chapter 3 Alternatives and Design Evolution	1	Latest	27 May 2020	
6.8	<u>APP-</u> <u>484</u>	Volume 7 Yoxford Roundabout and Other Highway Improvements Chapter 4 Noise and Vibration	1	Latest	27 May 2020	
6.84A-4B	<u>APP-</u> <u>485</u>	Appendices 4A - 4B	1	Latest	27 May 2020	

Building better energy together



NOT PROTECTIVELY MARKED

Dogument	DINO		Vans		Culturiani	Changes to Plans (where applicable)
Document No.	PINS Ref.	Document Title	Versio n	Status	Submission Date	applicable)
		Volume 7 Yoxford Roundabout and Other Highway	1	Latest	27 May 2020	
5.8	<u>APP-</u> 486	Improvements Chapter 4 Noise and Vibration Figures 4.1 - 4.2				
0.0			1	Latest	27 May 2020	
6.8	<u>APP-</u> 487	Volume 7 Yoxford Roundabout and Other Highway Improvements Chapter 5 Air Quality			,	
0.0			1	Latest	27 May 2020	
6.85A	<u>APP-</u> 488	Appendix 5A Dust Risk Assessment for Yoxford Roundabout				
0.00/1			1	Latest	27 May 2020	
6.8	<u>APP-</u> 489	Volume 7 Yoxford Roundabout and Other Highway Improvements Chapter 5 Air Quality Figure 5.1				
3.0			1	Latest	27 May 2020	
6.8	<u>APP-</u> 490	Volume 7 Yoxford Roundabout and Other Highway Improvements Chapter 6 Landscape and Visual				
	APP-		1	Latest	27 May 2020	
6.86A-6B	<u>491</u>	Appendices 6A - 6B Volume 7 Yoxford Roundabout and Other Highway	1	Latest	27 May 2020	
	APP-	Improvements Chapter 6 Landscape and Visual Figures	1	Latest	27 May 2020	
6.8	492	6.1 - 6.8				
	۸۵۵	Volume 7 Yoxford Roundabout and Other Highway	1	Latest	27 May 2020	
6.8	<u>APP-</u> 493	Improvements Chapter 6 Landscape and Visual Figures 6.9 - 6.12				
<u></u>			1	Latest	27 May 2020	
	\ DD	Volume 7 Yoxford Roundabout and Other Highway				
6.8	<u>APP-</u> 494	Improvements Chapter 7 Terrestrial Ecology and Ornithology				
		· · · · · · · · · · · · · · · · · · ·	1	Latest Annex	27 May 2020	
				7A.4		
				superseded by		
				Biodiversity		
				Net Gain		
				Report – Yoxford		
				roundabout		
	APP-			(Doc Ref.		
6.87A	<u>495</u>	Appendix 7A Ecological Baseline and Method Statement	1	9.6)	27 May 2020	
		Volume 7 Yoxford Roundabout and Other Highway Improvements Chapter 7 Terrestrial Ecology and	1	Latest	27 May 2020	
	APP-	Ornithology Appendix 7A Ecological Baseline and				
6.8	<u>496</u>	Method Statement Annex 7A1: Figures 7.1 - 7.5	_		07.14	
	APP-	Volume 7 Yoxford Roundabout and Other Highway	1	Latest	27 May 2020	
6.8	<u>497</u>	Improvements Chapter 8 Amenity and Recreation	4	1 -44	27 May 2020	
	APP-	Volume 7 Yoxford Roundabout and Other Highway Improvements Chapter 8 Amenity and Recreation Figure	1	Latest	27 May 2020	
6.8	498	8.1				
		77 (15 11 1 10 10 11 11	1	Latest	27 May 2020	
	APP-	Volume 7 Yoxford Roundabout and Other Highway Improvements Chapter 9 Terrestrial Historic				
6.8	499	Environment				
	APP-	Appendices OA CD	1	Latest	27 May 2020	
6.89A-9D	<u>500</u>	Appendices 9A - 9D Volume 7 Yoxford Roundabout and Other Highway	1	Latest	27 May 2020	
	APP-	Improvements Chapter 9 Terrestrial Historic	"	Latest	27 Way 2020	
6.8	<u>501</u>	Environment Figures 9.1 - 9.4				
			1	Latest	27 May 2020	
	APP-	Volume 7 Yoxford Roundabout and Other Highways				
6.8	<u>502</u>	Improvements Chapter 10 Soils and Agriculture			07.14	
	APP-		1	Latest	27 May 2020	
6.810A	<u>503</u>	Appendix 10A Agricultural Land Classification Report				
	APP-	Volume 7 Yoxford Roundabout and Other Highway Improvements Chapter 10 Soils and Agriculture Figures	1	Latest	27 May 2020	
6.8	504	10.1 - 10.5				
			1	Latest	27 May 2020	
	APP-	Volume 7 Yoxford Roundabout and Other Highway				
6.8	505	Improvements Chapter 11 Geology and Land Quality				
6.8 11A-	APP-		1	Latest	27 May 2020	
11C	<u>506</u>	Appendices 11A - 11C	1	1 044	07.140000	
		Volume 7 Yoxford Roundabout and Other Highway	1	Latest	27 May 2020	
	APP-	Improvements Chapter 12 Groundwater and Surface				
6.8	507	Water		1 -4 -4	07.14	
		Volume 7 Yoxford Roundabout and Other Highway	1	Latest	27 May 2020	
	APP-	Improvements Chapter 12 Groundwater and Surface				
8.8	508	Water Figure 12.1				

Building better energy together



NOT PROTECTIVELY MARKED

		Master Document List - Submissions				Changes to Plans (where
Document No.	PINS Ref.	Document Title	Versio n	Status	Submission Date	applicable)
.9	<u>APP-</u> 509	Volume 8 Freight Management Facility Chapter 1 Introduction	1	Latest	27 May 2020	
.9	<u>APP-</u> 510	Volume 8 Freight Management Facility Chapter 1 Introduction Figures 1.1 - 1.2	1	Latest	27 May 2020	
.9	<u>APP-</u> 511	Volume 8 Freight Management Facility Chapter 2 Description of the Freight Management Facility	1	Latest	27 May 2020	
	APP-		1	Latest	27 May 2020	
.9 2A .9	<u>APP-</u> 513	Appendix 2A Proposed Development Drawings Volume 8 Freight Management Facility Chapter 2 Description of the Freight Management Facility Figures 2.1 - 2.6	1	Latest	27 May 2020	
5.9	<u>APP-</u> 514	Volume 8 Freight Management Facility Chapter 3 Alternatives and Design Evolution	1	Latest	27 May 2020	
5.9	<u>APP-</u> 515	Volume 8 Freight Management Facility Chapter 4 Noise and Vibration	1	Latest	27 May 2020	
.9	<u>APP-</u> 516	Volume 8 Freight Management Facility Chapter 4 Noise and Vibration Figure 4.1	1	Latest	27 May 2020	
.9	<u>APP-</u> 517	Volume 8 Freight Management Facility Chapter 5 Air Quality	1	Latest	27 May 2020	
.9 5A	<u>APP-</u> 518	Appendix 5A Dust Risk Assessment for the Freight Management Facility	1	Latest	27 May 2020	
.9 .9	<u>APP-</u> 519	Volume 8 Freight Management Facility Chapter 5 Air Quality Figure 5.1	1	Latest	27 May 2020	
.9	APP- 520	Volume 8 Freight Management Facility Chapter 6 Landscape and Visual	1	Latest	27 May 2020	
.9 6A-6B	APP- 521	Appendices 6A - 6B	1	Latest	27 May 2020	
.9 0A-0 B	APP- 522	Volume 8 Freight Management Facility Chapter 6 Landscape and Visual Figures 6.1 - 6.10	1	Latest	27 May 2020	
.9	<u>APP-</u> <u>523</u>	Volume 8 Freight Management Facility Chapter 7 Terrestrial Ecology and Ornithology	1	Latest	27 May 2020	
.9 7A	<u>APP-</u> <u>524</u>	Appendix 7A Ecological Baseline and Method Statements	1	Latest	27 May 2020	
5.9	<u>APP-</u> 525	Volume 8 Freight Management Facility Chapter 7 Terrestrial Ecology and Ornithology Appendix 7A Ecological Baseline and Method Statement Annex 7A.1: Figures 7.1 - 7.5	1	Latest	27 May 2020	
6.9	<u>APP-</u> 526	Volume 8 Freight Management Facility Chapter 8 Amenity and Recreation	1	Latest	27 May 2020	
.9	<u>APP-</u> 527	Volume 8 Freight Management Facility Chapter 8 Amenity and Recreation Figure 8.1	1	Latest	27 May 2020	
.9	APP- 528	Volume 8 Freight Management Facility Chapter 9 Terrestrial Historic Environment	1	Latest	27 May 2020	
.9 9A-9C	APP- 529	Appendices 9A - 9C	1	Latest	27 May 2020	
.9	APP- 530	Volume 8 Freight Management Facility Chapter 9 Terrestrial Historic Environment Figures 9.1 - 9.3	1	Latest	27 May 2020	
.9	<u>APP-</u> 531	Volume 8 Freight Management Facility Chapter 10 Soils and Agriculture	1	Latest	27 May 2020	
.910A	APP- 532	Appendix 10A Agricultural Land Classification	1	Latest	27 May 2020	
.9	<u>APP-</u> <u>533</u>	Volume 8 Freight Management Facility Chapter 9 Terrestrial Historic Environment Figures 9.1 - 9.3	1	Latest	27 May 2020	
.9	<u>APP-</u> <u>534</u>	Volume 8 Freight Management Facility Chapter 11 Geology and Land Quality	1	Latest	27 May 2020	
.911A- 1C	<u>APP-</u> <u>535</u>	Appendices 11A - 11C	1	Latest	27 May 2020	
9	<u>APP-</u> <u>536</u>	Volume 8 Freight Management Facility Chapter 12 Groundwater and Surface Water	1	Latest	27 May 2020	
.9	<u>APP-</u> <u>537</u>	Volume 8 Freight Management Facility Chapter 12 Groundwater and Surface Water Figure 12.1	1	Latest	27 May 2020	
.10	<u>APP-</u> <u>538</u>	Volume 9 Rail Chapter 1 Introduction	1	Latest	27 May 2020	
.10 1A	<u>APP-</u> 539	Appendix 1A Sizewell Branch Track Condition Report	1	Latest	27 May 2020	

Building better energy together



NOT PROTECTIVELY MARKED

		Master Document List - Submissions	Made to	the Planning In	spectorate	
		Master Document List - Submissions		the Flamming III		Changes to Plans (where
Document No.	PINS Ref.	Document Title	Versio n	Status	Submission Date	applicable)
	APP-		1	Latest	27 May 2020	
6.10	<u>540</u>	Volume 9 Rail Chapter 1 Introduction Figures 1.1 - 1.3			07.14	
			1	Superseded by Volume 3	27 May 2020	
				Chapter 3		
				Environment al Statement		
				Addendum Description		
				of		
	APP-			Development Appendix		
6.10	541	Volume 9 Rail Chapter 2 Description of Rail		9.2.A		
	APP-		1	Latest	27 May 2020	
6.10 2A	<u>542</u>	Appendix 2A Rail Proposed Development Drawings	1	Latest	27 May 2020	
6.10	<u>APP-</u> 543	Volume 9 Rail Chapter 2 Description of Rail Figures 2.1 - 2.11				
-	APP-	Volume 9 Rail Chapter 3 Alternatives and Design	1	Latest	27 May 2020	
6.10	544	Evolution	1	Latast	27 May 2000	
6.10	<u>APP-</u> <u>545</u>	Volume 9 Rail Chapter 4 Noise and Vibration	1	Latest	27 May 2020	
6.10 4A-4B	<u>APP-</u> 546	Appendices 4A - 4B	1	Latest	27 May 2020	
	APP-	Volume 9 Rail Chapter 4 Noise and Vibration Figures	1	Latest	27 May 2020	
6.10	547 APP-	4.1 - 4.4	1	Latest	27 May 2020	
6.10	548 APP-	Volume 9 Rail Chapter 5 Air Quality	1	Latest		
6.10 5A-5B	<u>549</u>	Appendices 5A - 5B			27 May 2020	
6.10	<u>APP-</u> 550	Volume 9 Rail Chapter 5 Air Quality Figures 5.1 - 5.2	1	Latest	27 May 2020	
	APP-		1	Latest	27 May 2020	
6.10	551 APP-	Volume 9 Rail Chapter 6 Landscape and Visual	1	Latest	27 May 2020	
6.10 6A-6B	552 APP-	Appendices 6A - 6B Volume 9 Rail Chapter 6 Landscape and Visual Figures	1	Latest	27 May 2020	
6.10	<u>553</u>	6.1 - 6.11			,	
6.10	<u>APP-</u> <u>554</u>	Volume 9 Rail Chapter 6 Landscape and Visual Figures 6.12 - 6.17	1	Latest	27 May 2020	
	APP-	Volume 9 Rail Chapter 7 Terrestrial Ecology and	1	Latest	27 May 2020	
6.10	<u>555</u>	Ornithology	1	Latest	27 May 2020	
6.10 7A	<u>APP-</u> 556	Appendix 7A Ecological Baseline and Method Statements				
	APP-	Volume 9 Rail Chapter 7 Terrestrial Ecology and Ornithology Appendix 7A Ecological Baseline and	1	Latest	27 May 2020	
6.10	<u>557</u>	Method Statement Annex 7A:1 Figures 7.1 - 7.16				
6.10	<u>APP-</u> 558	Volume 9 Rail Chapter 8 Amenity and Recreation	1	Latest	27 May 2020	
	APP-	Volume 9 Rail Chapter 8 Amenity and Recreation	1	Latest	27 May 2020	
6.10	559 APP-	Figures 8.1 - 8.2	1	Latest	27 May 2020	
6.10	<u>560</u>	Volume 9 Rail Chapter 9 Terrestrial Historic Environment				
6.10 9A-9D	<u>APP-</u> 561	Appendices 9A - 9D	1	Latest	27 May 2020	
	APP- 562	Volume 9 Rail Chapter 9 Terrestrial Historic	1	Latest	27 May 2020	
6.10	APP-	Environment Figures 9.1 - 9.4	1	Latest	27 May 2020	
6.10	<u>563</u>	Volume 9 Rail Chapter 10 Soils and Agriculture	1	Latest	27 May 2020	
6.10 10A	<u>APP-</u> <u>564</u>	Appendix 10A Green Rail Route: Agricultural Land Classification				
	APP-	Volume 9 Rail Chapter 10 Soils and Agriculture Figures	1	Latest	27 May 2020	
6.10	<u>565</u>	10.1 - 10.5	1	Latest	27 May 2020	
6.10	<u>APP-</u> 566	Volume 9 Rail Chapter 11 Geology and Land Quality	'	Laicol	Zi iviay ZUZU	
6.10 11A-	APP-		1	Latest	27 May 2020	
11C 6.10 11A-	567 APP-	Appendices 11A - 11C Part 1 of 3	1	Latest	27 May 2020	
11C	568	Appendices 11A - 11C Part 2 of 3				
6.10 11A- 11C	<u>APP-</u> <u>569</u>	Appendices 11A - 11C Part 3 of 3	1	Latest	27 May 2020	
			_			

Building better energy together



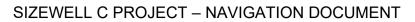
NOT PROTECTIVELY MARKED

		Master Document List - Submissions	Made to	the Planning Ir	aspectorate
Document No.	PINS Ref.	Document Title	Versio n	Status	Changes to Plans (where submission applicable) Date
6.10	<u>APP-</u> 570	Volume 9 Rail Chapter 12 Groundwater and Surface Water	1	Latest	27 May 2020
5.10	<u>APP-</u> 571	Volume 9 Rail Chapter 12 Groundwater and Surface Water Figure 12.1	1	Latest	27 May 2020
<i>7</i> . 10			1	Latest	27 May 2020
3.11	APP- 572 APP-	Volume 10 Project-wide, Cumulative and Transboundary Effects Chapter 1 Introduction and Methodology	1	Latest	27 May 2020
S.11 1A-1B	573	Appendices 1A - 1B Volume 10 Project-wide, Cumulative and Transboundary	1	Latest	27 May 2020
6.11	<u>APP-</u> <u>574</u>	Effects Chapter 1 Introduction and Methodology Figures 1.1 - 1.2	1	Latest	,
	APP-	Volume 10 Project-wide, Cumulative and Transboundary	1	Latest	27 May 2020
5.11	<u>575</u> <u>APP-</u>	Effects Chapter 2 Inter-relationship effects Appendix 2A Interrelationship effects on human and	1		27 May 2020
6.11 2A	<u>576</u>	other receptors Volume 10 Project-Wide, Cumulative and	2	Superseded	
6.11 2A-2B	<u>AS-</u> 016	Transboundary Effects - Chapter 2 Inter-relationship Effects Appendices 2A - 2B		Latest	16 November 2020
2 44	APP-	Volume 10 Project-wide, Cumulative and Transboundary	1	Latest	27 May 2020
6.11	<u>577</u>	Effects Chapter 3 Assessment of Project-wide Effects	1	Latest	27 May 2020
6.11	<u>APP-</u> 578	Volume 10 Project-wide, Cumulative and Transboundary Effects Chapter 4 Assessment of Cumulative Effects with Other Plans, Projects and Programmes			
6.11 4A-4C	<u>APP-</u> 579	Appendices 4A - 4C	1	Latest	27 May 2020
	<u> </u>	1,47	1	Latest	27 May 2020
6.11	<u>APP-</u> 580	Volume 10 Project-wide, Cumulative and Transboundary Effects Chapter 5 Transboundary Effects			
6.11 5A	<u>APP-</u> <u>581</u>	Appendix 5A: Long Form Transboundary Screening Matrix	1	Latest	27 May 2020
6.11	<u>APP-</u> <u>582</u>	Volume 10 Project-wide, Cumulative and Transboundary Effects Chapter 5 Transboundary Effects Figure 5.1	1	Latest	27 May 2020
6.12	<u>AS-</u> 020	Reports Referenced in the Environmental Statement	1	Latest	16 November 2020
6.13	AS- 021	Additional Ecology Baseline Survey Reports (November 2020): Part 1 of 2	1	Latest	16 November 2020
6.13	AS- 022	Additional Ecology Baseline Survey Reports (November 2020): Part 2 of 2	1	Latest	16 November 2020
6.13A	AS- 036	Additional Ecology Baseline Survey Reports Part 1 of 2	1	Latest	08 December 2020
40.404	AS-		1	Latest	08 December 2020
16.13A 6.14	037 AS- 179	Additional Ecology Baseline Survey Reports Part 2 of 2 Environmental Statement Addendum: Non-Technical Summary	1	Latest	12 January 2021
6.14	AS- 180	Volume 1 Environmental Statement Addendum Chapter 1 Introduction and Scope	1	Latest	12 January 2021
6.14	<u>AS-</u> 181	Volume 1 Environmental Statement Addendum Chapter 2 Main Development Site	1	Latest	12 January 2021
6.14	AS- 182	Volume 1 Environmental Statement Addendum Chapter 3 Northern Park and Ride	1	Latest	12 January 2021
5.14	AS- 183	Volume 1 Environmental Statement Addendum Chapter 4 Southern Park and Ride	1	Latest	12 January 2021
6.14	<u>AS-</u> 184	Volume 1 Environmental Statement Addendum Chapter 5 Two Village Bypass	1	Latest	12 January 2021
6.14	<u>AS-</u> 185	Volume 1 Environmental Statement Addendum Chapter 6 Sizewell Link Road	1	Latest	12 January 2021
6.14	AS- 186	Volume 1 Environmental Statement Addendum Chapter 7 Yoxford and Other Highway Improvements	1	Latest	12 January 2021



NOT PROTECTIVELY MARKED

		Master Document List - Submissions	Made to	the Planning In	spectorate	Changes to Blanc (allows
Document No.	PINS Ref.	Document Title	Versio n	Status	Submission Date	Changes to Plans (where applicable)
5.14	AS- 187	Volume 1 Environmental Statement Addendum Chapter 8 Freight Management Facility	1	Latest	12 January 202	21
5.14	<u>AS-</u> 188	Volume 1 Environmental Statement Addendum Chapter 9 Rail	1	Latest	12 January 202	21
6.14	<u>AS-</u> 189	Volume 1 Environmental Statement Addendum Chapter 10 Inter-relationships, Project-wide, Cumulative and Transboundary Effects	1	Latest	12 January 202	21
6.14	<u>AS-</u> 194	Volume 2 Environmental Statement Addendum Chapter 1 Introduction and Scope Figures	1	Latest	12 January 202	21
6.14	<u>AS-</u> 190	Volume 2 Environmental Statement Addendum Chapter 2 Main Development Site Figures Part 1 of 4	1	Latest – Figure 2.2.2 superseded	12 January 202	21
6.14(A)	<u>REP</u> 2-038	Updated Main Development Site Environmental Statement and Environmental Statement Addendum Figures	2	Superseded	2 June 2021	
6.14(B)	Ξ	Updated Main Development Site Environmental Statement and Environmental Statement Addendum Figures	3	Latest	23 July 2021	
6.14	<u>AS-</u> 191	Volume 2 Environmental Statement Addendum Chapter 2 Main Development Site Figures Part 2 of 4	1	Latest	12 January 202	21
6.14	<u>AS-</u> <u>192</u>	Volume 2 Environmental Statement Addendum Chapter 2 Main Development Site Figures Part 3 of 4	1	Latest	12 January 202	21
6.14	<u>AS-</u> <u>193</u>	Volume 2 Environmental Statement Addendum Chapter 2 Main Development Site Figures Part 4 of 4	1	Latest – Figure 2.18.1 superseded by Figure 17.3 in Responses to the ExA's First Written Questions Volume 2 Figures	12 January 202	21
6.14	<u>AS-</u> 291	Volume 2 Environmental Statement Addendum Chapter 2 Main Development Site Beach Landing Facility Visualisations	1	Latest	04 February 20	021
6.14	<u>AS-</u> 195	Volume 2 Environmental Statement Addendum Chapter 3 Northern Park and Ride Figures	1	Latest	12 January 202	21
6.14	<u>AS-</u> 196	Volume 2 Environmental Statement Addendum Chapter 4 Southern Park and Ride Figures	1	Latest	12 January 202	21
6.14	<u>AS-</u> 197	Volume 2 Environmental Statement Addendum Chapter 5 Two Village Bypass Figures	1	Latest	12 January 202	21
6.14	<u>AS-</u> 198	Volume 2 Environmental Statement Addendum Chapter 6 Sizewell Link Road Figures	1	Latest	12 January 202	21
6.14	<u>AS-</u> 199	Volume 2 Environmental Statement Addendum Chapter 7 Yoxford and Other Highway Improvements Figures	1	Latest	12 January 202	21
6.14	AS- 200	Volume 2 Environmental Statement Addendum Chapter 10 Inter-relationships, Project-wide, Cumulative and Transboundary Effects Figures	1	Latest	12 January 202	21
6.14	AS- 202	Volume 3 Chapter 2 Environmental Statement Addendum Description of Development Appendices 2.2.A – 2.2.D	1	Latest – Appendices 2.2.A and 2.2.B superseded by 6.14(A) Appendix 2.2.C superseded by 6.3(A)	12 January 202	21
6.14(A)	REP 2-036	Volume 3 Chapter 2 Environmental Statement Addendum Description of Development Appendices 2.2.A – 2.2.B	2	Latest	02 June 2021	
6.14	<u>AS-</u> 203	Volume 3 Chapter 2 Environmental Statement Addendum Transport Appendices 2.5.A-E	1	Latest	12 January 202	21
6.14	<u>AS-</u> <u>204</u>	Volume 3 Chapter 2 Environmental Statement Addendum Noise and Vibration Appendices 2.6.A-2.6.C	1	Latest	12 January 202	21
6.14	<u>AS-</u> <u>205</u>	Volume 3 Chapter 2 Environmental Statement Addendum Air Quality Appendices 2.7.A	1	Latest	12 January 202	21





	T	Master Document List - Submissions	iviaue to	the Flaming II	nspectorate Changes to Plans (where		
Document	PINS		Versio		Submission	applicable)	
<mark>No.</mark> 6.14	Ref.	Document Title Volume 3 Chapter 2 Environmental Statement	n	Status Latest	Date 12 January 202) 21	
0.14	206	Addendum Landscape and Visual Appendices 2.8.A	'	Latest	12 January 202	21	
6.14	<u>AS-</u> 208	Volume 3 Chapter 2 Environmental Statement Addendum Terrestrial Ecology and Ornithology Appendices 2.9.A-2.9.D Part 1 of 2	1	Latest	12 January 202	21	
6.14	<u>AS-</u> 209	Volume 3 Chapter 2 Environmental Statement Addendum Terrestrial Ecology and Ornithology Appendices 2.9.A-2.9.D Part 2 of 2	1	Latest	12 January 202	21	
6.14	<u>AS-</u> 207	Volume 3 Chapter 2 Environmental Statement Addendum Terrestrial Ecology and Ornithology Appendices 2.9.A1 Confidential	1	Latest	12 January 202	21	
6.14	<u>AS-</u> 210	Volume 3 Chapter 2 Chapter 2 Environmental Statement Addendum Terrestrial Historic Environment Appendices 2.11.A-2.11.B	1	Latest – Appendix 2.11A is superseded by 6.14 2.11(A)	12 January 202	21	
6.14 2.11A (A)	REP 3-022	Environmental Statement Addendum Volume 3: Environmental Statement Addendum Appendices Chapter 2 Main Development Site Appendix 2.11.A: Overarching Archaeological Written Scheme of Investigation - Revision 2.0	2	Latest	24 June 2021		
6.14	<u>AS-</u> <u>211</u>	Volume 3 Chapter 2 Environmental Statement Addendum Geology and Land Quality Appendices 2.13.A Parts 1- 25	1	Latest	12 January 202	21	
6.14	<u>AS-</u> 212	Volume 3 Chapter 2 Environmental Statement Addendum Geology and Land Quality Appendices 2.13.A Parts 2- 25	1	Latest	12 January 202	21	
6.14	<u>AS-</u> 213	Volume 3 Chapter 2 Environmental Statement Addendum Geology and Land Quality Appendices 2.13.A Parts 3- 25	1	Latest	12 January 202	21	
6.14	<u>AS-</u> 214	Volume 3 Chapter 2 Environmental Statement Addendum Geology and Land Quality Appendices 2.13.A Parts 4- 25	1	Latest	12 January 202	21	
6.14	<u>AS-</u> 215	Volume 3 Chapter 2 Environmental Statement Addendum Geology and Land Quality Appendices 2.13.A Parts 5- 25	1	Latest	12 January 202	21	
6.14	<u>AS-</u> 216	Volume 3 Chapter 2 Environmental Statement Addendum Geology and Land Quality Appendices 2.13.A Parts 6- 25	1	Latest	12 January 202	21	
6.14	<u>AS-</u> <u>217</u>	Volume 3 Chapter 2 Environmental Statement Addendum Geology and Land Quality Appendices 2.13.A Parts 7- 25	1	Latest	12 January 202	21	
6.14	<u>AS-</u> 218	Volume 3 Chapter 2 Environmental Statement Addendum Geology and Land Quality Appendices 2.13.A Parts 8- 25	1	Latest	12 January 202	21	
6.14	<u>AS-</u> 219	Volume 3 Chapter 2 Environmental Statement Addendum Geology and Land Quality Appendices 2.13.A Parts 9- 25	1	Latest	12 January 202	21	
6.14	AS- 220	Volume 3 Chapter 2 Environmental Statement Addendum Geology and Land Quality Appendices 2.13.A Parts 10- 25	1	Latest	12 January 202	21	
6.14	AS- 221	Volume 3 Chapter 2 Environmental Statement Addendum Geology and Land Quality Appendices 2.13.A Parts 11- 25	1	Latest	12 January 202	21	
6.14	AS- 222	Volume 3 Chapter 2 Environmental Statement Addendum Geology and Land Quality Appendices 2.13.A Parts 12- 25	1	Latest	12 January 202	21	
6.14	<u>AS-</u> <u>223</u>	Volume 3 Chapter 2 Environmental Statement Addendum Geology and Land Quality Appendices 2.13.A Parts 13- 25	1	Latest	12 January 202	21	
6.14	<u>AS-</u> 224	Volume 3 Chapter 2 Environmental Statement Addendum Geology and Land Quality Appendices 2.13.A Parts 14- 25	1	Latest	12 January 202	21	
6.14	AS- 225	Volume 3 Chapter 2 Environmental Statement Addendum Geology and Land Quality Appendices 2.13.A Parts 15- 25	1	Latest	12 January 202	21	
6.14	<u>AS-</u> 226	Volume 3 Chapter 2 Environmental Statement Addendum Geology and Land Quality Appendices 2.13.A Parts 16- 25	1	Latest	12 January 202		
6.14	<u>AS-</u> <u>227</u>	Volume 3 Chapter 2 Environmental Statement Addendum Geology and Land Quality Appendices 2.13.A Parts 17- 25	1	Latest	12 January 202		
6.14	<u>AS-</u> <u>228</u>	Volume 3 Chapter 2 Environmental Statement Addendum Geology and Land Quality Appendices 2.13.A Parts 18- 25	1	Latest	12 January 202	21	



NOT PROTECTIVELY MARKED

		Master Document List - Submissions	Made to	the Planning Ir	spectorate	
Document	PINS		Versio		Submission	Changes to Plans (where applicable)
No.	Ref.	Document Title	n	Status	Date 12 January 200	24
6.14	AS- 229	Volume 3 Chapter 2 Environmental Statement Addendum Geology and Land Quality Appendices 2.13.A Parts 19- 25	'	Latest	12 January 202	21
6.14	<u>AS-</u> 230	Volume 3 Chapter 2 Environmental Statement Addendum Geology and Land Quality Appendices 2.13.A Parts 20- 25	1	Latest	12 January 202	21
6.14	AS- 231	Volume 3 Chapter 2 Environmental Statement Addendum Geology and Land Quality Appendices 2.13.A Parts 21- 25	1	Latest	12 January 202	21
6.14	AS- 232	Volume 3 Chapter 2 Environmental Statement Addendum Geology and Land Quality Appendices 2.13.A Parts 22- 25	1	Latest	12 January 202	21
6.14	AS- 233	Volume 3 Chapter 2 Environmental Statement Addendum Geology and Land Quality Appendices 2.13.A Parts 23- 25	1	Latest	12 January 202	21
6.14	AS- 234	Volume 3 Chapter 2 Environmental Statement Addendum Geology and Land Quality Appendices 2.13.A Parts 24- 25	1	Latest	12 January 202	21
6.14	AS- 235	Volume 3 Chapter 2 Environmental Statement Addendum Geology and Land Quality Appendices 2.13.A Parts 25- 25	1	Latest	12 January 202	21
6.14	AS- 236	Volume 3 Chapter 2 Environmental Statement Addendum Groundwater and Surface Water Appendices 2.14.A	1	Latest	12 January 202	21
6.14	<u>AS-</u> <u>237</u>	Volume 3 Chapter 2 Environmental Statement Addendum Coastal Geomorphology and Hydrodynamics Appendix 2.15.A	1	Superseded	12 January 202	21
6.14(A)	=	Volume 3 Chapter 2 Environmental Statement Addendum Coastal Geomorphology and Hydrodynamics Appendix 2.15.A	2	<u>Latest</u>	23 July 2021	
6.14	<u>AS-</u> 238	Volume 3 Chapter 2 Environmental Statement Addendum Marine Ecology and Fisheries Appendix 2.17.A	1	Latest	12 January 202	21
6.14	AS- 239	Volume 3 Chapter 2 Environmental Statement Addendum Appendix Marine Navigation 2.19.A	1	Latest	12 January 202	21
6.14	AS- 240	Volume 3 Chapter 3 Environmental Statement Addendum Description of Development Appendix 3.2.A	1	Latest	12 January 202	21
6.14	<u>AS-</u> 241	Volume 3 Chapter 3 Environmental Statement Addendum Air Quality Appendix 3.3.A	1	Latest	12 January 202	
6.14	AS- 242	Volume 3 Chapter 4 Environmental Statement Addendum Description of Development Appendix 4.2.A	1	Latest	12 January 202	
6.14	AS- 243	Volume 3 Chapter 4 Environmental Statement Addendum Air Quality Appendix 4.4.A	1	Latest	12 January 202	
6.14	AS- 244	Volume 3 Chapter 5 Environmental Statement Addendum Description of Development Appendix 5.2.A	1	Superseded	12 January 202	21
6.14(A)	PDB- 003	Volume 3 Chapter 5 Environmental Statement Addendum Description of Development Appendix 5.2.A	1	Latest	7 April 2021	
6.14	AS- 245	Volume 3 Chapter 5 Environmental Statement Addendum Noise Appendices 5.3.A-5.3.C	1	Latest	12 January 202	
6.14	AS- 246	Volume 3 Chapter 5 Environmental Statement Addendum Air Quality Appendices 5.4.A-5.4.B	1	Latest	12 January 202	
6.14	<u>AS-</u> <u>247</u>	Volume 3 Chapter 5 Environmental Statement Addendum Terrestrial Historic Environment Appendix 5.8.A	1	Latest	12 January 202	
6.14	<u>AS-</u> 248	Volume 3 Chapter 6 Environmental Statement Addendum Descriptions of Development 6.2.A-B	1	Latest	12 January 202	
6.14	<u>AS-</u> 249	Volume 3 Chapter 6 Environmental Statement Addendum Noise Appendices 6.3.A-6.3.C	1	Latest	12 January 202	
6.14	AS- 250	Volume 3 Chapter 6 Environmental Statement Addendum Air Quality Appendices 6.4.A-6.4.B	1	Latest	12 January 202	
6.14	AS- 251	Volume 3 Chapter 7 Environmental Statement Addendum Noise Appendices 7.3.A – 7.3.C	1	Latest	12 January 202	
6.14	AS- 252	Volume 3 Chapter 7 Environmental Statement Addendum Air Quality Appendices 7.4.A-7.4.B	1	Latest	12 January 202	
6.14	<u>AS-</u> <u>253</u>	Volume 3 Chapter 7 Environmental Statement Addendum Terrestrial Historic Environment Appendix 7.5.A	1	Latest	12 January 202	
6.14	<u>AS-</u> <u>254</u>	Volume 3 Chapter 8 Environmental Statement Addendum Air Quality Appendix 8.2.A	1	Latest	12 January 202	21

Building better energy together



NOT PROTECTIVELY MARKED

		Master Document List - Submissions	Made to	the Planning Ir	ispectorate	Changes to Blace (
Document	PINS		Versio	a	Submission	Changes to Plans (where applicable)
No. 6.14	Ref. AS-	Volume 3 Chapter 8 Environmental Statement	n	Status Latest	Date 12 January 202	<u> </u> 21
J. 14	<u>255</u>	Addendum Terrestrial Historic Environment Appendix 8.3.A	'	Lutost	12 dandary 202	- 1
6.14	AS- 256	Volume 3 Chapter 9 Environmental Statement Addendum Description of Development Appendix 9.2.A	1	Latest	12 January 202	21
5.14	AS- 257	Volume 3 Chapter 9 Environmental Statement Addendum Noise Appendices 9.3.A-9.3.E Part 1 of 2	1	Latest	12 January 202	21
6.14	AS- 258	Volume 3 Chapter 9 Environmental Statement Addendum Noise Appendices 9.3.A-9.3.E Part 2 of 2	1	Latest	12 January 202	21
6.14	AS- 292	Volume 3 Chapter 9 Environmental Statement Addendum Air Quality Appendices 9.4.A-9.4.B	1	Latest	04 February 20	021
6.14	AS- 259	Volume 3 Chapter 9 Environmental Statement Addendum Ecology Appendix 9.5.A	1	Latest	12 January 202	21
6.14	AS- 260	Volume 3 Chapter 9 Environmental Statement Addendum Terrestrial Historic Environment Appendix 9.6.A	1	Latest	12 January 202	21
6.14	<u>AS-</u> 201	Volume 3 Chapter 10 Inter-relationships, Project-wide, Cumulative and Transboundary Effects Appendices A-F	1	Latest	12 January 202	21
6.15	PDA- 006	Illustrative View of the Proposed Change to the SSSI Crossing Western Viewpoint	1	Latest	10 March 2021	
6.16 Ch6.16 Ch	-	Second Environmental Statement Addendum	1	Latest	23 July 2021	
Book 7: Add		Information				
7.1	<u>APP-</u> <u>583</u>	Grid Connection Statement	1	Latest	27 May 2020	
7.2	<u>APP-</u> <u>584</u>	Regulation 6 Additional Information	1	Latest	27 May 2020	
Book 8: Oth						
3.1	<u>APP-</u> <u>585</u>	Main Development Site Design and Access Statement Part 1 of 3	1	Superseded	27 May 2020	
3.1	<u>APP-</u> <u>586</u>	Main Development Site Design and Access Statement Part 2 of 3	1	Superseded	27 May 2020	
8.1	<u>APP-</u> <u>587</u>	Main Development Site Design and Access Statement Part 3 of 3	1	Superseded	27 May 2020	
8.1(A)	_	Main Development Site Design and Access Statement Part 1 of 3	2	Latest	23 July 2021	
8.1(A)	=	Main Development Site Design and Access Statement Part 2 of 3	2	Latest	23 July 2021	
8.1(A)	_	Main Development Site Design and Access Statement Part 3 of 3	2	Latest	23 July 2021	
8.1Ad	<u>AS-</u> <u>261</u>	Main Development Site Design and Access Statement Addendum	1	Superseded	12 January 202	21
8.1Ad2	REP 1-005	Main Development Site Design and Access Statement Second Addendum	1	Superseded	12 May 2021	
8.1Ad2 (A)	REP 2-040	Main Development Site Design and Access Statement Second Addendum	2	Superseded	2 June 2021	
8.2	<u>APP-</u> 588	Outline Landscape and Ecological Management Plan (oLEMP)	1	Superseded	27 May 2020	
8.2(A)	REP 1-010	Outline Landscape and Ecological Management Plan (oLEMP)	2	Latest	12 May 2021	
3.3	<u>APP-</u> 589	Associated Development Design Principles	1	Superseded	27 May 2020	
3.3 (A)	REP 2-041	Associated Development Design Principles	2	Latest	2 June 2021	
8.3 A	AS- 263	Associated Development Design Principles: Appendix A: Two Village Bypass Outline Landscape and Ecology Management Plan	1	Superseded	12 January 202	21
8.3 A (A)	_	Associated Development Design Principles: Appendix A: Two Village Bypass Outline Landscape and Ecology Management Plan	2	Latest	23 July 2021	
8.3 A	<u>AS-</u> 262	Associated Development Design Principles: Appendix A: Two Village Bypass Outline Landscape and Ecology Management Plan Figures	1	Latest	12 January 202	21

Building better energy together



NOT PROTECTIVELY MARKED

ocument PINS		Versio		Submission	Changes to Plans (where
ocument PINS Ref. Document Title		versio n	Status	Date	applicable)
Associated Development Design Sizewell Link Road Outline Lands Management Plan	Principles: Appendix B:	1	Superseded	12 January 202	21
Associated Development Design Appendix B: Sizewell Link Road		2	Latest	23 July 2021	
B B (A) - and Ecology Management Plan					
Associated Development Design Sizewell Link Road Outline Lands Management Plan Figures		1	Latest	12 January 202	21
APP- 590 Planning Statement		1	Latest	27 May 2020	
APP- 591 Appendix 8.4A Site Selection Rep		1	Latest	27 May 2020	
APP- Appendix 8.4B Northern Park and		1	Latest	27 May 2020	
APP- Appendix 8.4C Southern Park and Statement	d Ride Planning	1	Latest	27 May 2020	
Statement APP- Appendix 8.4D Freight Managem	ent Facility Planning	1	Latest	27 May 2020	
D 594 Statement		1	Latest	27 May 2020	
APP- 595 Appendix 8.4E Two Village Bypas	-	1			
IF 596 Appendix 8.4F Sizewell Link Road	d Planning Statement	1	Latest	27 May 2020	
APP- Appendix 8.4G Yoxford Roundab Improvements Planning Statemer	out and Other Highway	1	Latest	27 May 2020	
H APP- 598 Appendix 8.4H Rail Planning Stat	ement	1	Latest	27 May 2020	
APP- 599 Appendix 8.4I Implementation Pla	n	1	Superseded	27 May 2020	
H(A) REP 2-044 Appendix 8.4I Implementation Pla	n	2	Latest	2 June 2021	
APP- 600 Appendix 8.4J Section 106 Heads	s of Terms	1	Latest	27 May 2020	
JAd Planning Statement Appendix 8.4 on Section 106 Agreement	,	1	Latest	16 November 2	2020
IK APP- 601 Appendix 8.4K Site Water Supply	Strategy	1	Latest	27 May 2020	
AS- O38 Planning Statement Appendix 8.4 Agreement Part 1 of 2		1	Latest	08 December 2	2020
AS- Old Planning Statement Appendix 8.4 Agreement Part 2 of 2		1	Latest	08 December 2	2020
IAd 2-043 Planning Statement Addendum		1	Latest	2 June 2021	
Transport Assessment		1	Superseded	27 May 2020	
5(A) AS- 017 Transport Assessment		2	Superseded	16 November 2	2020
APP-		1	Superseded		2020
5 2A-7B 603 Appendices 2A - 7B APP-		1	Superseded	27 May 2020 27 May 2020	
5 8A-9A 604 Appendices 8A - 9A 5 9B - APP-		1	Superseded	27 May 2020	
A 605 Appendices 9B - 10A APP-		1	Superseded	27 May 2020	
Transport Assessment Figures 1. (A)Ad AS- Transport Assessment Addendum		1	Superseded	12 January 202	21
5(A)Ad AS- Transport Assessment Addendum -10A 268 Part 1 of 5	Appendices 7A-10A	1	Superseded	12 January 202	21
5(A)Ad AS- -10A 269 Part 1 of 5 Transport Assessment Addendum Part 2 of 5	Appendices 7A-10A	1	Superseded	12 January 202	21
5(A)Ad AS- -10A 270 Part 2 or 3 Transport Assessment Addendum Part 3 of 5	Appendices 7A-10A	1	Superseded	12 January 202	21
5(A)Ad AS- -10A 271 Part 4 of 5	Appendices 7A-10A	1	Superseded	12 January 202	21
	Appendices 7A-10A	1	Superseded	12 January 202	21
AS- 5(A)Ad 267 Transport Assessment Addendun		1	Superseded	12 January 202	21
	ated)	3	Superseded	2 June 2021	
5(A)Ad AS- Trai -10A 272 Pari 5(A)Ad 267 Trai 6(B) REP 2-045	nsport Assessment Addendum t 5 of 5 nsport Assessment Addendum nsport Assessment (Consolida	nsport Assessment Addendum Appendices 7A-10A t 5 of 5 nsport Assessment Addendum Figures nsport Assessment (Consolidated)	nsport Assessment Addendum Appendices 7A-10A 1 t 5 of 5 nsport Assessment Addendum Figures 1	Insport Assessment Addendum Appendices 7A-10A 1 Superseded 1 5 of 5 1 Superseded 1 Supersed 1 Superseded 1 Supersed 1 Superseded 1 Superseded 1 Superseded 1 Superseded 1 Supersed 1	nsport Assessment Addendum Appendices 7A-10A 1 Superseded 12 January 202 15 of 5 Superseded 12 January 202 15 of 5 Superseded 12 January 202 16 Superseded 12 January 202 16 Superseded 12 January 202 16 Superseded 12 June 2021 16 Superseded 15 June 2021 17 Superseded 16 June 2021 17 Superseded 17 June 2021 18 June 20

edfenergy.com

Building better energy together



NOT PROTECTIVELY MARKED

		Master Document List - Submission	is Made to the Planning Ir		nspectorate Changes to Plans (where		
Document No.	PINS Ref.	Document Title	Versio n	Status	Submission applicable) Date		
8.5(B)	REP 2-046	Transport Assessment Appendices 2A-10B (Consolidated) Part 1 of 6	2	Latest	2 June 2021		
3.5(B)	REP 2-047	Transport Assessment Appendices 2A-10B	2	Latest	2 June 2021		
3.5(B)	REP	(Consolidated) Part 2 of 6 Transport Assessment Appendices 2A-10B	2	Latest	2 June 2021		
5.5(B)	2-048 REP	(Consolidated) Part 3 of 6 Transport Assessment Appendices 2A-10B	2	Latest	2 June 2021		
3.5(B)	2-049 REP	(Consolidated) Part 4 of 6 Transport Assessment Appendices 2A-10B	2	Latest	2 June 2021		
3.5(B)	2-050 REP	(Consolidated) Part 5 of 6 Transport Assessment Appendices 2A-10B	2	Latest	2 June 2021		
B.5(B)	2-051 REP	(Consolidated) Part 6 of 6 Transport Assessment Figures (Consolidated)	2	Latest	2 June 2021		
	<u>2-052</u> <u>APP-</u>		1	Superseded	27 May 2020		
3.6	607 REP	Traffic Incident Management Plan (TIMP)	2	Latest	2 June 2021		
5.6(A)	2-053 APP-	Traffic Incident Management Plan (TIMP)	1	Superseded	27 May 2020		
3.7	608 REP	Construction Traffic Management Plan (CTMP)	2	Latest	2 June 2021		
3.7(A)	2-054 APP-	Construction Traffic Management Plan (CTMP)	1	Superseded	27 May 2020		
3.8	609 REP	Construction Worker Travel Plan (CWTP)	2	Latest	2 June 2021		
3.8(A)	2-055 APP-	Construction Worker Travel Plan (CWTP)	1	Latest	27 May 2020		
3.9	<u>610</u>	Economic Statement			•		
3.9 A-B	<u>APP-</u> 611	Appendices A-B	1	Latest	27 May 2020		
3.9	<u>APP-</u> 612	Economic Statement Figures 5.1 - 5.4	1	Latest	27 May 2020		
3.10	<u>APP-</u> 613	Accommodation Strategy	1	Latest	27 May 2020		
3.10	<u>APP-</u> 614	Accommodation Strategy Figures 2.1 - 5.1	1	Latest	27 May 2020		
3.11	<u>APP-</u> 615	Code of Construction Practice (CoCP)	1	Superseded	27 May 2020		
3.11(A)	<u>AS-</u> 273	Code of Construction Practice (CoCP)	2	Superseded	12 January 2021		
8.11(B)	REP 2-056	Code of Construction Practice (CoCP)	3	Superseded	2 June 2021		
3.11(C)	-	Code of Construction Practice (CoCP)	4	Latest	23 July 2021		
3.11(A)A	AS- 275	Freshwater Fish and Aquatic Invertebrates Mitigation Strategy	2	Latest	12 January 2021		
3.12	<u>APP-</u> <u>616</u>	Mitigation Route Map	1	Superseded	27 May 2020		
3.12Ad	<u>AS-</u> 276	Mitigation Route Map Addendum	1	Superseded	12 January 2021		
3.12(A)	<u>REP</u> 1-006	Mitigation Route Map (Consolidated)	2	Superseded	12 May 2021		
3.12 (B)	REP 2-058	Mitigation Route Map	3	Superseded	2 June 2021		
3.12(C)	=	Mitigation Route Map	4	Latest	23 July 2021		
3.12 (C) Ad 2	_	Mitigation Route Map Second Addendum	1	<u>Latest</u>	23 July 2021		
3.13	<u>APP-</u> <u>617</u>	Sustainability Statement	1	Latest	27 May 2020		
3.13Ad	<u>AS-</u> 019	Sustainability Statement Addendum	1	Latest	16 November 2020		
3.13A	APP- 618	Sustainability Statement Appendix A Sustainability Performance of Associated Development	1	Latest	27 May 2020		
	APP-		1	Latest	27 May 2020		
3.13	619 APP-	Water Framework Directive Executive Summary Water Framework Directive Compliance Assessment	1	Latest	27 May 2020		
3.14	620	Water Framework Directive Compliance Assessment Report Part 1 of 4	4	Lotost	27 May 2020		
3.14	<u>APP-</u> 621	Water Framework Directive Compliance Assessment Report Part 2 of 4	1	Latest	27 May 2020		
.14	APP- 622	Water Framework Directive Compliance Assessment Report Part 3 of 4	1	Latest	27 May 2020		
3.14	APP- 623	Water Framework Directive Compliance Assessment Report Part 4 of 4	1	Latest	27 May 2020		
5.14 1A	APP- 624	Appendix 1A	1	Latest	27 May 2020		

Building better energy together



NOT PROTECTIVELY MARKED

		Master Document List - Submissions	Made to	the Planning In	
Document No.	PINS Ref.	Document Title	Versio n	Status	Changes to Plans (where applicable) Date
8.14 1B	<u>APP-</u> 625	Appendix 1B	1	Latest	27 May 2020
0.14 ID	APP-	Аррених тв	1	Latest	27 May 2020
8.14 2A-2C	<u>626</u>	Appendices 2A-2C	1	Latest	27 May 2020
8.14 3A	<u>APP-</u> 627	Appendix 3A Extended Water Body Summary Reports	'	Latest	27 May 2020
	APP-		1	Latest	27 May 2020
8.14 3B-3H 8.14	628 APP-	Appendices 3B-3H Water Framework Directive Compliance Assessment	1	Latest	27 May 2020
	629	Report Part 2 Figures 2.1 to 2.32 - Part 1 of 3	4		,
8.14	<u>APP-</u> 630	Water Framework Directive Compliance Assessment Report Part 2 Figures 2.1 to 2.32 - Part 2 of 3	1	Latest	27 May 2020
8.14	<u>APP-</u> 631	Water Framework Directive Compliance Assessment Report Part 2 Figures 2.1 to 2.32 - Part 3 of 3	1	Latest	27 May 2020
8.14	APP-	Water Framework Directive Compliance Assessment	1	Latest	27 May 2020
8.14	632 APP-	Report Part 3 Figures 3.1 to 3.22 - Part 1 of 2 Water Framework Directive Compliance Assessment	1	Latest	27 May 2020
	633	Report Part 3 Figures 3.1 to 3.22 - Part 2 of 2			
8.14Ad	<u>AS-</u> 279	Water Framework Directive Compliance Assessment Report Addendum	1	Latest	12 January 2021
8.14Ad	AS- 277	Water Framework Directive Compliance Assessment Report Addendum Figures	1	Latest	12 January 2021
	AS-	Appendix A: 2019 Water Framework Directive	1	Latest	12 January 2021
8.14Ad A	278 APP-	Classification Data	1	Latest	27 May 2020
8.15	634	Combined Heat and Power Feasibility Study			
8.16	<u>APP-</u> 635	Community Safety Management Plan	1	Latest	27 May 2020
8.16 1.A.1	<u>APP-</u> 636	Appendix 1.A.1 HPC Worker Code of Conduct	1	Latest	27 May 2020
8.17	AS- 040	Draft Section 106 Agreement	1	Superseded	08 December 2020
8.17(A)	PDB- 004	Draft Section 106 Agreement	2	Superseded	7 April 2021
8.17(B)	REP 1-007	Draft Section 106 Agreement	3	Superseded	12 May 2021
8.17(C)	REP 2-060	Draft Deed of Obligation	4	Superseded	2 June 2021
8.17(D)	REP 3-024	Draft Deed of Obligation	5	Superseded	24 June 2021
8.17(E)	-	Draft Deed of Obligation	<u>6</u>	Latest	23 July 2021
8.17 A	PDB- 006	Draft Section 106 Agreement Appendix A - Plans	1	Superseded	7 April 2021
	REP 1-008		2	Superseded	12 May 2021
8.17 A (A)	REP	Draft Section 106 Agreement Appendix A - Plans	3	Superseded	2 June 2021
8.17 A (B)	2-059 REP	Draft Deed of Obligation Appendix A - Plans	4	Superseded	24 June 2021
8.17 A (C) 8.17 A (D)	<u>3-025</u>	Draft Deed of Obligation Appendix A - Plans Draft Deed of Obligation Appendix A - Plans	<u>5</u>	Latest	23 July 2021
	PDB-	Draft_Section_106_Agreement_Appendix_B_First	1	Latest	7 April 2021
8.17 B	007 PDB-	Relocated Facilities Section 106 Agreement Draft_Section_106_Agreement_Appendix C_Second	1	Latest	7 April 2021
8.17 C	008 AS-	Relocated Facilities Section 106 Agreement	1	Latest	12 January 2021
8.18	<u>280</u>	Freight Management Strategy	-		•
8.19	<u>AS-</u> 281	Part 1: Proposed Changes to the DCO Application – January 2021	1	Latest	12 January 2021
8.20	PDB- 009	Draft Section 106 Agreement Explanatory Memorandum	1	Superseded	7 April 2021
8.20(A)	REP 1-011	Draft Section 106 Agreement Explanatory Memorandum	2	Latest	12 May 2021
8.20(B)	REP 2-062	Draft Deed of Obligation Explanatory Memorandum	3	Superseded	2 June 2021
	REP	Draft Deed of Obligation Explanatory Memorandum Draft Deed of Obligation Explanatory Memorandum	4	Superseded	24 June 2021
8.20(C) 8.20(D)	<u>3-026</u>	Draft Deed of Obligation Explanatory Memorandum Draft Deed of Obligation Explanatory Memorandum	<u>5</u>	Latest	23 July 2021
		Part 1 Proposed Further Changes to the DCO	1	Latest	23 July 2021
8.21 Ch Procedural I	- Deadling	Application B			
	PDB-	Modelling of the Temporary and Permanent Beach	1		
PDB-1	010 PDB-	Landing Facility at Sizewell C	1	Latest	7 April 2021
PDB-2	011	Environmental Statement Signposting Document		Superseded	7 April 2021

Building better energy together



NOT PROTECTIVELY MARKED

		Master Document List - Submissions	Made to	the Planning Ir	spectorate	
Document No.	PINS Ref.	Document Title	Versio n	Status	Submission Date	Changes to Plans (where applicable)
PDB-2 (A)	REP 2-025	Environmental Statement Signposting Document	2	Latest	2 June 2021	
PDB-3	PDB- 012	Written summaries of SZC Co.'s oral submissions at Preliminary Meeting Part 1	1	Latest	7 April 2021	
	PDB-	Written submissions on matters raised orally at	1			
PDB-4	013 PDB-	Preliminary Meeting Part 1	1	Latest	7 April 2021	
PDB-5	014	Draft itinerary for the Accompanied Site Visit		Latest	7 April 2021	
Book 9: Exa	minatio REP	n Documents	1	Latest	12 May 2021	
9.1	1-013 REP	Relevant Representations Report Written Summaries of SZC Co.'s oral submissions at	1	Latest	12 May 2021	
9.2	<u>1-014</u>	Preliminary Meeting Part 2 SZC Co.'s responses to the Examining Authority's	1	Latest	12 May 2021	
9.3	REP 1-015	further questions on the relationship between dDCO and the ES	1			
9.4	REP 1-016	Terrestrial Ecology Monitoring and Mitigation Plan	1	Superseded	12 May 2021	
9.4(A)	-	Terrestrial Ecology Monitoring and Mitigation Plan	2	Latest	23 July 2021	
9.5	<u>REP</u> 1-017	Biodiversity Net Gain Report – Sizewell Link Road	1	Superseded	12 May 2021	
9.5(A)	-	Biodiversity Net Gain Report – Sizewell Link Road	2	Latest	23 July 2021	
9.6	REP 1-018	Biodiversity Net Gain Report – Two Village Bypass	1	Superseded	12 May 2021	
9.6(A)	-	Biodiversity Net Gain Report – Two Village Bypass	2	Latest	23 July 2021	
9.7	REP 1-019	Biodiversity Net Gain Report – Yoxford Roundabout	1	Superseded	12 May 2021	
9.7(A)	-	Biodiversity Net Gain Report – Yoxford Roundabout	2	Latest	23 July 2021	
9.8	REP 1-020	Wet Woodland Strategy	1	Latest	12 May 2021	
9.9	REP 1-021	Summary consultation documents for targeted noise	1	Latest	12 May 2021	
	REP 2-064	Statement of Commonality of the Statements of Common Ground	1	Superseded	2 June 2021	
9.10 9.10(A)	REP 3-029	Statement of Commonality of the Statements of Common Ground	2	Superseded	24 June 2021	
9.10(B)	-	Statement of Commonality of the Statements of Common Ground	3	Latest	23 July 2021	
9.10.1	REP 2-065	Initial Statement of Common Ground - Anglian Water Services Limited	1	Superseded	2 June 2021	
9.10.2	REP 2-066	Initial Statement of Common Ground - Essex and Suffolk Water	1	Latest	2 June 2021	
9.10.3	REP 2-067	Initial Statement of Common Ground - East Suffolk Internal Drainage Board	1	Latest	2 June 2021	
0.40.4	REP	Initial Statement of Common Ground - Environment	1	Latest	2 June 2021	
9.10.4 9.10.5	2-068 REP 2-069	Agency Initial Statement of Common Ground - Highways England	1	Latest	2 June 2021	
9.10.6	REP 2-070	Initial Statement of Common Ground - Historic England	1	Latest	2 June 2021	
9.10.7	REP 2-071	Initial Statement of Common Ground - Natural England	1	Latest	2 June 2021	
9.10.8	REP 2-072	Initial Statement of Common Ground - National Grid Transmissions Plc	1	Latest	2 June 2021	
9.10.9	REP 2-073	Initial Statement of Common Ground - Cadent Gas Limited	1	Superseded	2 June 2021	
9.10.9(A)	-	<u>Initial Statement of Common Ground – Cadent Gas</u> <u>Limited</u>	2	Latest	23 July 2021	
9.10.10	REP 2-074	Initial Statement of Common Ground - Network Rail	1	Superseded	2 June 2021	
9.10.10(A)	-	Initial Statement of Common Ground - Network Rail	2	Latest	23 July 2021	
9.10.11	REP 2-075	Initial Statement of Common Ground - Royal Mail	1	Latest	2 June 2021	
9.10.12	REP 2-076	Initial Statement of Common Ground - East Suffolk Council and Suffolk County Council	1	Latest	2 June 2021	
9.10.12 A	REP 3-031	Initial Statement of Common Ground - East Suffolk Council and Suffolk County Council – Appendix 11A	1	Latest	24 June 2021	
9.10.13	REP 2-077	Initial Statement of Common Ground - Suffolk Fire and Rescue	1	Superseded	2 June 2021	
9.10.13(A)		Initial Statement of Common Ground - Suffolk Fire and Rescue	2	<u>Latest</u>	23 July 2021	

Building better energy together



NOT PROTECTIVELY MARKED

		Master Document List - Submissions	Made to	the Planning Ir	nspectorate	
Document No.	PINS Ref.	Document Title	Versio n	Status	Submission Date	Changes to Plans (where applicable)
9.10.14	REP	Initial Statement of Common Ground - Office for Nuclear Regulation	1	Latest	2 June 2021	
9.10.15	2-078 REP	Initial Statement of Common Ground - Ipswich and East Suffolk Clinical Commissioning Group	1	Superseded	2 June 2021	
9.10.15(A)	2-079	Initial Statement of Common Ground - Ipswich and East Suffolk Clinical Commissioning Group	2	Latest	23 July 2021	
9.10.16	<u>REP</u> 2-080	Initial Statement of Common Ground - East of England Ambulance Trust	1	Superseded	2 June 2021	
9.10.16(A)	<u>2-000</u>	Initial Statement of Common Ground - East of England Ambulance Trust	2	Latest	23 July 2021	
9.10.17	<u>REP</u> 2-081	Initial Statement of Common Ground - Suffolk Constabulary	1	Superseded	2 June 2021	
9.10.17(A)	2-001	Initial Statement of Common Ground - Suffolk Constabulary	2	Latest	23 July 2021	
9.10.18	REP 2-082	Initial Statement of Common Ground - Marine Management Organisation	1	Latest	2 June 2021	
9.10.19	REP 2-083	Initial Statement of Common Ground - Magnox Limited and Nuclear Decommissioning Authority	1	Superseded	2 June 2021	
9.10.19(A)		Initial Statement of Common Ground - Magnox Limited and Nuclear Decommissioning Authority	2	Latest	23 July 2021	
9.10.20	REP 2-084	Initial Statement of Common Ground - Suffolk Coast and Heaths AONB Partnership	1	Latest	2 June 2021	
9.10.21	REP 2-085	Initial Statement of Common Ground - Pro Corda Trust / Leiston Abbey	1	Superseded	2 June 2021	
9.10.21 (A)	REP 3-030	Initial Statement of Common Ground - Pro Corda Trust / Leiston Abbey	2	Latest	24 June 2021	
9.10.22	REP 2-086	Initial Statement of Common Ground - Public Health	1	Latest	2 June 2021	
9.10.23	REP 2-087	Initial Statement of Common Ground - Together Against Sizewell C	1	Latest	2 June 2021	
9.10.24	REP 2-088	Initial Statement of Common Ground - Royal Society for the Protection of Birds and Suffolk Wildlife Trust	1	Latest	2 June 2021	
9.10.25	REP 2-089	Initial Statement of Common Ground - National Trust	1	Latest	2 June 2021	
9.10.26	REP 2-090	Initial Statement of Common Ground - National Farmers Union	1	Latest	2 June 2021	
9.10.27	REP 2-091	Initial Statement of Common Ground - Minsmere Levels Stakeholder Group	1	Latest	2 June 2021	
9.10.28	REP 2-092	Initial Statement of Common Ground - East Anglia One North and Two	1	Latest	2 June 2021	
9.10.29	REP 2-093	Initial Statement of Common Ground - Stop Sizewell C	1	Latest	2 June 2021	
9.10.30	REP 2-094	Initial Statement of Common Ground - EDF Nuclear Generation Limited	1	Superseded	2 June 2021	
9.10.30(A)		<u>Initial Statement of Common Ground - EDF Nuclear</u> <u>Generation Limited</u>	2	Latest	23 July 2021	
9.10.31	REP 2-095	Initial Statement of Common Ground - English Heritage Trust	1	Latest	2 June 2021	
9.10.32	REP 2-096	Initial Statement of Common Ground - B1122 Action Group	1	Latest	2 June 2021	
9.10.33	REP 2-097	Initial Statement of Common Ground - Suffolk Coast Destination Management Organisation	1	Latest	2 June 2021	
9.10.34	REP 2-098	Initial Statement of Common Ground - Suffolk Coastal Friends of the Earth	1	Latest	2 June 2021	
9.10.35	REP 2-099	Initial Statement of Common Ground - Department for Transport	1	Latest	2 June 2021	
9.10.36		Initial Statement of Common Ground – Maritime and Coastguard Agency	1	<u>Latest</u>	23 July 2021	
9.11	<u>REP</u> 2-100	Responses to the ExA's First Written Questions – Volume 1 – SZC Co. Responses	1	Latest	2 June 2021	
9.11	REP 2-101		1	Latest	2 June 2021	
9.11	REP 2-102	Responses to the ExA's First Written Questions – Volume 2 – Figures Part 2 of 7	1	Latest	2 June 2021	
9.11	2-103	Responses to the ExA's First Written Questions – Volume 2 – Figures Part 3 of 7	1	Latest	2 June 2021	
9.11	<u>REP</u> 2-104	Responses to the ExA's First Written Questions – Volume 2 – Figures Part 4 of 7	1	Latest	2 June 2021	

Building better energy together



NOT PROTECTIVELY MARKED

		Master Document List - Submissions	Made to	the Planning Ir	nspectorate	
Document	PINS		Versio		Submission	Changes to Plans (where applicable)
No. 9.11	Ref.	Document Title Responses to the ExA's First Written Questions –	n 1	Status Latest	Date 2 June 2021	
9.11	<u>2-105</u> <u>REP</u>	Volume 2 – Figures Part 5 of 7 Responses to the ExA's First Written Questions –	1	Latest	2 June 2021	
9.11	2-106 REP	Volume 2 – Figures Part 6 of 7 Responses to the ExA's First Written Questions –	1	Latest	2 June 2021	
9.11	2-107 REP	Volume 2 – Figures Part 7 of 7 Responses to the ExA's First Written Questions –	1	Latest	2 June 2021	
9.11	2-108 REP	Volume 3 – Appendices Part 1 of 7 Responses to the ExA's First Written Questions –	1	Latest	2 June 2021	
	2-109	Volume 3 – Appendices Part 2 of 7				
9.11	<u>REP</u> 2-110	Responses to the ExA's First Written Questions – Volume 3 – Appendices Part 3 of 7	1	Latest	2 June 2021	
9.11	<u>REP</u> 2-111	Responses to the ExA's First Written Questions – Volume 3 – Appendices Part 4 of 7	1	Latest	2 June 2021	
9.11	<u>REP</u> 2-112	Responses to the ExA's First Written Questions – Volume 3 – Appendices Part 5 of 7	1	Latest	2 June 2021	
9.11	REP 2-113	Responses to the ExA's First Written Questions – Volume 3 – Appendices Part 6 of 7	1	Latest	2 June 2021	
9.11	REP	Responses to the ExA's First Written Questions –	1	Latest	2 June 2021	
	2-114 REP	Volume 3 – Appendices Part 7 of 7 Preliminary design and maintenance requirements for	1	Superseded	2 June 2021	
9.12	<u>2-115</u>	the Sizewell C Soft Coastal Defence Feature Preliminary design and maintenance requirements for the	2	Latest	24 June 2021	
9.12 (A)	<u>REP</u> 3-032	Sizewell C Soft Coastal Defence Feature				
9.13	REP 2-116	Sizewell C Coastal Defences Design Report	1	Latest	2 June 2021	
9.14	REP 2-117	National Policy Statement Tracker	1	Superseded	2 June 2021	
9.14 (A)	REP 3-033	National Policy Statement Tracker	2	Superseded	24 June 2021	
9.14 (B)	-	National Policy Statement Tracker	3	<u>Latest</u>	23 July 2021	
9.15	<u>REP</u> 2-118	Minsmere Monitoring and Management Plan	1	Superseded	2 June 2021	
9.15(A) 9.16	EREP	Minsmere Monitoring and Management Plan Marsh Harrier Habitat Report	<u>2</u>	<u>Latest</u> Latest	23 July 2021 2 June 2021	
9.17	2-119 REP	Bat Roost Surveys in Trees (Main Development Site)	1	Latest	2 June 2021	
9.17(A)	2-120 REP	Bat Roost Surveys in Trees (Main Development Site)	2	Latest	24 June 2021	
9.18	3-035 REP	Bat Roost Surveys in Trees (Associated Development	1	Latest	2 June 2021	
9.18	2-121 REP	Sites) Bat Roost Surveys in Trees (Associated Development	1	Latest	2 June 2021	
9.19	2-122 REP	Sites) Appendices A and B Bird Survey Report – Northern Park and Ride	1	Latest	2 June 2021	
	2-123	• ,	'			
9.19(A)	REP 3-036	Bird Survey Report – Northern Park and Ride	2	Latest	24 June 2021	
9.20	<u>REP</u> <u>2-124</u>	Bird Survey Report – Southern Park and Ride	1	Latest	2 June 2021	
9.20(A)	REP 3-037	Bird Survey Report – Southern Park and Ride	2	Latest	24 June 2021	
9.21	REP 2-125	Bird Survey Report – Two Village Bypass	1	Latest	2 June 2021	
9.21(A)	REP 3-038	Bird Survey Report – Two Village Bypass	2	Latest	24 June 2021	
9.22	REP 2-126	Bird Survey Report – Sizewell Link Road	1	Latest	2 June 2021	
9.22(A)	REP 3-039	Bird Survey Report – Sizewell Link Road	2	Latest	24 June 2021	
9.23	REP 2-127	Bird Survey Report – Green Rail Route	1	Latest	2 June 2021	
9.23(A)	<u>REP</u> 3-040	Bird Survey Report – Green Rail Route	2	Latest	24 June 2021	
9.24	REP	Bird Survey Report – Freight Management Facility	1	Latest	2 June 2021	
9.24(A)	2-128 REP 3-041	Bird Survey Report – Freight Management Facility	2	Latest	24 June 2021	
9.25	REP 2-129	Written Summaries of Oral Submissions made at Open Floor Hearings 18-21 May 2021	1	Latest	2 June 2021	
9.26	REP 2-130	Written Summaries in Response to Oral Submissions made at Open Floor Hearings 18-21 May 2021	1	Latest	2 June 2021	
9.27	<u>REP</u> 2-131	Second Notification of Proposed Project Changes	1	Latest	2 June 2021	



NOT PROTECTIVELY MARKED

		Master Document List - Submissions	Made to	the Planning	inspectorate	Changes to Blaze (where
Document	PINS	Decomposit Title	Versio	04-4	Submission	Changes to Plans (where applicable)
No. 9.28	Ref.	Document Title Comments on Written Representations	n	Status Latest	Date 24 June 2021	
	3-042	·				
9.28 A-B	REP 3-043	Appendices to Comments on Written Representations – Appendices A-B	1	Latest	24 June 2021	
9.29	REP 3-044	Comments on Councils' Local Impact Report	1	Latest	24 June 2021	
9.29 15A-B	REP	Appendices to Comments on Councils' Local Impact	1	Latest	24 June 2021	
9.30	3-045 REP	Report Appendices 15A-B Comments on Reponses to ExA's First Written	1	Latest	24 June 2021	
	3-046	Questions (ExQ1)	'			
9.30 6A- 26A	REP 3-047	Comments on Reponses to ExA's First Written Questions (ExQ1) Appendices	1	Latest	24 June 2021	
9.31	REP	Storm Erosion Modelling of the Sizewell C Soft Coastal	1	Latest	24 June 2021	
9.31	3-048	Defence Feature using XBeach-2D and XBeach-G				
9.32	REP 3-049	Second Relevant Representations Report	1	Latest	24 June 2021	
	REP	Comments on responses to EIA Publicity, including	1	Latest	24 June 2021	
9.33	3-050 PED	copies of responses (HSF redacted)	1	Latest	24 June 2021	
.34	<u>REP</u> 3-051	Fen Meadow Plan Report 1 - Baseline Report Part 1 of 2	1	Latest		
9.34	REP 3-052	Fen Meadow Plan Report 1 - Baseline Report Part 2 of 2	1	Latest	24 June 2021	
	REP	Marsh Harrier Compensatory Habitat Report	1	Latest	24 June 2021	
9.35	3-053	· · · · ·	1	Latest	24 June 2021	
9.36	REP 3-054	Written Summaries of Oral Statements at the Accompanied Site Inspections (June 2021) Part 1 of 2	'	Latest	24 June 2021	
<i></i>	REP	Written Summaries of Oral Statements at the	1	Latest	24 June 2021	
9.36	3-055	Accompanied Site Inspections (June 2021) Part 2 of 2				
9.37	REP 3-056	Written Summaries of Oral Statements at the Hinkley Point C Accompanied Site Inspection (June 2021)	1	Latest	24 June 2021	
	REP	·	1	Latest	24 June 2021	
9.38	3-057 REP	Technical Note on Indicative Lighting Modelling	1	Latest	1 July 2021	
9.39	<u>4-006</u>	Response to the ExA's Request for Further Information at Deadline 4	'	Latest	1 July 2021	
	REP		1	Latest	1 July 2021	
9.40	4-007	Fen Meadow Compensation Study 2018 Phase 1 Report Written Summaries of Oral Submissions made at ISH1:	1	Latest	23 July 2021	
	_	Draft DCO and Section 106 Agreement/Deed of	_		<u> </u>	
<u>9.41</u>		Obligation (6 July 2021)				
9.42	=	Written Summaries of Oral Submissions made at ISH2: Traffic and Transport Part 1 (7 July 2021)	1	<u>Latest</u>	23 July 2021	
7.4 <u>2</u>	=	Written Summaries of Oral Submissions made at ISH3:	1	Latest	23 July 2021	
9.43		Traffic and Transport Part 2 (8 July 2021)				
	Ξ	Written Summaries of Oral Submissions made at ISH4:	1	<u>Latest</u>	23 July 2021	
9.44	=	Socio-economic and Community Issues (9 July 2021) Written Summaries of Oral Submissions made at ISH5:	1	Latest	23 July 2021	
9.45	_	Landscape and Visual Impact and Design (13 July 2021)				
	=	Written Summaries of Oral Submissions made at ISH6:	1	Latest	23 July 2021	
<u>9.46</u>	_	Coastal Geomorphology (14 July 2021) Written Summaries of Oral Submissions made at ISH7:	1	Latest	23 July 2021	
	=	Biodiversity and Ecology Parts 1 and 2 (15-16 July	<u> -</u>		<u></u>	
9.47		2021)				
	Ξ	Written Submissions Responding to Actions Arising from ISH1: Draft DCO and Section 106	1	<u>Latest</u>	23 July 2021	
9.48		Agreement/Deed of Obligation (6 July 2021)				
	Ξ	Written Submissions Responding to Actions Arising	1	Latest	23 July 2021	
<u>9.49</u>		from ISH2: Traffic and Transport Part 1 (7 July 2021)	4	1 645-4	00 1-1-0004	
0.50	=	Written Submissions Responding to Actions Arising from ISH3: Traffic and Transport Part 2 (8 July 2021)	1	Latest	23 July 2021	
	=	Written Submissions Responding to Actions Arising	1	Latest	23 July 2021	
		from ISH4: Socio-economic and Community Issues (9				
<u>.51</u>		July 2021) Written Submissions Responding to Actions Asising	1	Latoot	23 July 2021	
	Ξ	Written Submissions Responding to Actions Arising from ISH5: Landscape and Visual Impact and Design	1	Latest	<u> 23 July 2021</u>	
) <u>.52</u>		(13 July 2021)				
	Ξ	Written Submissions Responding to Actions Arising	1	Latest	23 July 2021	
<u>.53</u>	_	<u>from ISH6: Coastal Geomorphology (14 July 2021)</u> SZC Co. Comments on Submissions from Earlier	1	Latest	23 July 2021	
9.54	Ξ	Deadlines (Deadlines 2-4)	<u> </u>		<u> </u>	

Building better energy together



NOT PROTECTIVELY MARKED

Master Document List - Submissions Made to the Planning Inspectorate								
Document No.	PINS Ref.	Document Title	Versio	Status	Submission Date	Changes to Plans (where applicable)		
	Ξ	SZC Co. Comments on Submissions from Earlier	1	Latest	23 July 2021	•		
.54		Deadlines (Deadlines 2-4) Appendices						
	Ξ	Comments on Responses to ExA's First Written	1	Latest	23 July 2021			
.55		Questions (ExQ1) Submitted at Deadline 3						
	Ξ	Monitoring and Mitigation Plan for Sandlings (Central)	1	<u>Latest</u>	23 July 2021			
<u>.56</u>		and Alde, Ore and Butley Estuaries European Sites						
.57	Ξ	Acoustic Fish Deterrent Report	1	<u>Latest</u>	23 July 2021			
.58	Ξ	Underwater Noise Report	1	Latest	23 July 2021			
).59	_	White-fronted Geese survey report	1	Latest	23 July 2021			
.60	-	Aldhurst Farm Benefits Paper	1	Latest	23 July 2021			
orrespond	lence							
Jonespone	<u>AS-</u> 004	Additional Submission accepted at the discretion of the Examining Authority - Notification of Proposed Changes - Cover Letter	1	Latest	06 October			
	<u>AS-</u> 005	Additional Submission accepted at the discretion of the Examining Authority - Notification of Proposed Project Changes Report	1	Latest	16 November 2020			
	<u>AS-</u> 006	Additional submission in response to the ExA's Procedural Decision dated 23 October 2020 [PD-005] accepted at the discretion of the ExA - Cover Letter	1	Latest	16 November 2020			
	<u>AS-</u> 031	Additional submission in response to the ExA's Procedural Decision dated 24 November 2020 [PD-008] accepted at the discretion of the ExA – Cover Letter	1	Latest	8 December 2020			
	AS- 049	Additional submission in response to the ExA's Procedural Decision dated 22 December 2020 [PD-009] accepted at the discretion of the ExA - Cover Letter	1	Latest	8 January 202	1		
	AS- 105	Additional Submission in relation to the Applicant's request for changes to the application and Additional Information – Cover Letter	1	Latest	12 January 2021			
	<u>AS-</u> 282	Additional submission in response to the ExA's Procedural Decision dated 22 January 2020 [PD-010] accepted at the discretion of the ExA - Cover Letter	1	Latest	04 February 2	021		
	PDA- 001	Procedural Deadline A submission - response to the ExA's Procedural Decision dated 25 February 2021 [PD-012] accepted at the discretion of the ExA - Cover Letter	1	Latest	10 March 202 ⁻	1		
	PDB- 001	Procedural Deadline B submission - response to the ExA's Procedural Decision dated 25 February 2021 [PD-012] accepted at the discretion of the ExA - Cover Letter	1	Latest	7 April 2021	7 April 2021		
	REP 1-001	Deadline 1 submission – Cover letter	1	Latest	12 May 2021			
	REP 2-001	Deadline 2 submission – Cover letter	1	Latest	2 June 2021			
	REP 3-001	Deadline 3 submission – Cover letter	1	Latest	24 June 2021			
	REP 4-001	Deadline 4 submission – Cover letter	1	Latest	1 July 2021			
		Deadline 5 submission – Cover letter	1	Latest	23 July 2021			
		<u>Deadline 5 submission – Cover letter for the</u> Request for Proposed Minor Changes	1	<u>Latest</u>	23 July 2021			